

#### PUBLIC NOTICE NO. 2021–22ML

**NOVEMBER 30, 2021** 

The Environmental Protection Division (EPD) has reviewed applications and is considering the issuance, modification, or termination of National Pollutant Discharge Elimination System (NPDES), Land Application System (LAS), and/or Pretreatment permits, Sludge Management Plans, and/or Industrial Pretreatment Programs to the following applicants, subject to specific pollutant limitations and special conditions.

NPDES, LAS, and Pretreatment permits are valid for a maximum of five years. A new application must be submitted 180 days prior to the expiration date of the existing permit, evaluated by EPD, and the draft permit be placed on public noticed for a prescribed period of time.

For proposed new or expanded NPDES point source discharge permits, an antidegradation analysis is conducted. The analysis evaluates whether allowing lower water quality is necessary to accommodate important economic or social development in the area in which the waters are located. In all cases, existing instream water uses and the level of water quality necessary to protect the existing designated use is maintained and protected.

All municipalities must be in compliance with the Georgia Department of Community Affairs (DCA) Service Delivery Strategy (SDS) in order to receive a permit.

EPD issues permits in compliance with the governing regulations and is not involved in local zoning, land use, or property value issues. The issuance or modification of a permit, plan or program does not authorize the facility to violate local ordinances. Please contact your local county or municipal officials for questions or concerns on these issues.

Individual draft permits, applications, supporting documents, and fact sheets are available on EPD's website accessible through the publicly available Georgia EPD Online System (GEOS). A direct link to the draft permit and fact sheet is listed below the individual notice.

For General permits, the draft permit, notice of intent, fact sheet, and supporting documents are accessible through the EPD Watershed Protection Branch Permit and Public Comments Clearinghouse website at the following address: <a href="https://epd.georgia.gov/forms-and-permits/watershed-protection-branch-forms-permits/watershed-protection-branch-permit-and">https://epd.georgia.gov/forms-and-permits/watershed-protection-branch-permit-and</a>

For Industrial Pretreatment Programs, new or modified program documents may be available on EPD's website accessible through the Watershed Protection Branch Permit and Public Comments Clearinghouse website at the following address: <a href="https://epd.georgia.gov/forms-and-permits/watershed-protection-branch-forms-permits/watershed-protection-branch-permit-and">https://epd.georgia.gov/forms-and-permits/watershed-protection-branch-permit-and</a>



PUBLIC NOTICE NO. 2021-22ML

**NOVEMBER 30, 2021** 

# Directions on how to comment on a proposed action, comment deadlines, and obtain copies of permit files

Persons wishing to comment upon or object to the proposed permit determinations are invited to submit same in writing to the EPD address below or via e-mail at <a href="mailto:EPDcomments@dnr.ga.gov">EPDcomments@dnr.ga.gov</a>, no later than <a href="mailto:December 30">December 30</a>, 2021 (30-day notice period). In the case of Industrial Pretreatment Program Approvals and Modifications, comments are to be submitted to EPD no later than <a href="mailto:January 14">January 14</a>, 2021 (45-day notice period). Please use the words "Public Notice No. 2021-22ML" and the name of the subject facility that you are commenting on in the subject line to ensure that your comments will be forwarded to the correct staff. All comments received prior to or on that date will be considered in the formulation of final determinations regarding the application. In the case of the permits which are on this notice for proposed modification, only those conditions subject to modification are open to public comment. A public hearing may be requested or additional information regarding public hearing procedures is available by writing to the EPD at 2 MLK Jr. Dr. S.W., 1152 East Tower, Atlanta, Georgia 30334.

If the direct hyperlink provided is not functional, the permit application, supporting documents, fact sheet, and draft permit are available on EPD's website, GEOS at the below address and specific directions to locate the documents can be found at the end of this notice document.

#### https://geos.epd.georgia.gov/GA/GEOS/Public/GovEnt/Shared/Pages/Main/Login.aspx

For additional wastewater permitting information, please contact Audra Dickson, Wastewater Regulatory Program, phone (404) 463-1511 or at <a href="mailto:audra.dickson@dnr.ga.gov">audra.dickson@dnr.ga.gov</a>

For additional information regarding industrial, UIC, CAFO, or pretreatment please contact Whitney Fenwick, Industrial Permitting Manager, at <a href="whitney.fenwick@dnr.ga.gov">whitney.fenwick@dnr.ga.gov</a>

For additional information regarding municipal, domestic wastewater, septage, pesticide, or GEFA please contact Benoit Causse, Municipal Permitting Manager, at <a href="mailto:benoit.causse@dnr.ga.gov">benoit.causse@dnr.ga.gov</a>

If you are having trouble locating documents using the online portal, GEOS, please contact Connie Coleman, Watershed Data Manager, at <a href="mailto:coleman@dnr.ga.gov">coleman@dnr.ga.gov</a>

Please bring or attach this notice to the attention of interested persons.



#### **PUBLIC NOTICE NO. 2021–22ML**

**NOVEMBER 30, 2021** 

#### **Bryan County**

**EPD Notice Type:** NPDES Permit Reissuance

**Permit No.:** GA0037648

**Facility Name:** Sterling Creek Water Reclamation Facility **Mailing Address:** PO Box 250, Richmond Hill, GA 31324

Facility Address: 1701 Elbow Swamp Rd, Richmond Hill, GA 31324

River Basin: Ogeechee

**Receiving Water:** Elbow Swamp

**Description:** Up to 3.0 MGD of treated wastewater is discharged to Elbow Swamp

**GEOS Submittal ID:** 550123

**GEOS Hyperlink:** 

https://geos.epd.georgia.gov/GA/GEOS/Agency/EnSuite/Shared/pages/util/StreamDoc.ashx?id=

1004566&type=PERMIT\_FILLED\_PDF

# **Butts County**

**EPD Notice Type:** LAS Permit Reissuance

Permit No.: GAJ020038

Facility Name: Butts County et al. Water and Sewer Authority, Bucksnort Ranch Land

**Application System** 

Mailing Address: Post Office Box 145 Jackson, Georgia 30233 Facility Address: 788 Colewell Road Jackson, Georgia 30233

**River Basin:** Ocmulgee **Receiving Water:** N/A

**Description:** Up to 0.80 MGD of treated domestic wastewater is being land applied on a dedicated

site.

**GEOS Submittal ID: 554511** 

**GEOS Hyperlink:** 

 $\underline{https://geos.epd.georgia.gov/GA/GEOS/Public/EnSuite/Shared/pages/util/StreamDoc.ashx?id{=}1}$ 

003070&type=PERMIT\_FILLED\_OBJECT



#### **PUBLIC NOTICE NO. 2021–22ML**

**NOVEMBER 30, 2021** 

## **Cook County**

**EPD Notice Type:** Pretreatment Permit Reissuance

Permit No.: GAP050065

Facility Name: Aluminum Finishing, LLC

Mailing Address: P.O. Box 509, Adel, Georgia 31620 Facility Address: 314 N Maple St., Adel, Georgia 31620

River Basin: Suwannee River Basin

Receiving Water: City of Adel Water Pollution Control Plant

**Description:** The facility discharges a maximum of 0.10 MGD of metal finishing process

wastewater.

**GEOS Submittal ID:** 553152

**GEOS Hyperlink:** 

https://geos.epd.georgia.gov/GA/GEOS/Public/EnSuite/Shared/pages/util/StreamDoc.ashx?id=1

003315&type=PERMIT FILLED OBJECT

## **Glynn County**

**EPD Notice Type:** NPDES Permit Reissuance

**Permit No.:** GA0021521

**Facility Name:** Saint Simons Island Water Pollution Control Plant **Mailing Address:** 1703 Gloucester Street, Brunswick, GA 31520 **Facility Address:** 601 Palmetto St., Saint Simons Island, GA 31522

River Basin: Satilla

**Receiving Water:** Dunbar Creek

**Description:** Up to 4.0 MGD of treated wastewater is discharged to Dunbar Creek.

**GEOS Submittal ID:** 488361

**GEOS Hyperlink:** 

https://geos.epd.georgia.gov/GA/GEOS/Agency/EnSuite/Shared/pages/util/StreamDoc.ashx?id=

1003948&type=PERMIT\_FILLED\_PDF



#### **PUBLIC NOTICE NO. 2021–22ML**

**NOVEMBER 30, 2021** 

#### **Lowndes County**

**EPD Notice Type:** LAS Permit Reissuance

Permit No.: GAJ020030

Facility Name: Stoker Utilities LLC, Hamilton Point/Heather Woods Subdivision Water Pollution

**Control Plant** 

Mailing Address: 4002 North Oak Street Extension, Valdosta, Georgia 31605 Facility Address: Guest Road and Mulligan Road, Valdosta, Georgia 31605

**River Basin:** Suwannee **Receiving Water:** N/A

**Description:** Up to 0.05 MGD of treated domestic wastewater is being land applied on a dedicated

site.

**GEOS Submittal ID:** 599815

**GEOS Hyperlink:** 

 $\underline{https://geos.epd.georgia.gov/GA/GEOS/Public/EnSuite/Shared/pages/util/StreamDoc.ashx?id=1}\\003496\&type=PERMIT\_FILLED\_OBJECT$ 

# **Lumpkin County**

**EPD Notice Type:** LAS Permit Issuance

Permit No.: GAG278107

Facility Name: Chestatee Industrial Park WPCP

Mailing Address: 99 Courthouse Hill, Dahlonega, Georgia 30533 Facility Address: 45 Arbor Drive, Dahlonega, Georgia, 30533

**River Basin:** Chattahoochee **Receiving Water:** N/A

**Description:** Up to 0.013 MGD of treated wastewater is being land applied on a dedicated site in

Lumpkin County in the Chattahoochee River Basin.

**GEOS Submittal ID:** 616896

**GEOS Hyperlink:** 

 $\underline{https://geos.epd.georgia.gov/GA/GEOS/Agency/EnSuite/Shared/pages/util/StreamDoc.ashx?id=}\\$ 

1003692&type=PERMIT\_FILLED\_PDF



#### **PUBLIC NOTICE NO. 2021–22ML**

**NOVEMBER 30, 2021** 

#### **Turner County**

**EPD Notice Type:** LAS Permit Reissuance

Permit No.: GAJ020067

**Facility Name:** City of Sycamore, Sycamore Water Pollution Control Plant **Mailing Address**: 2529 US Highway 41 North Sycamore, Georgia 31790

Facility Address: College Street, Sycamore, Georgia 31790

**River Basin:** Suwannee **Receiving Water:** N/A

Description: Up to 0.082 MGD of treated domestic wastewater is being land applied on a

dedicated site.

**GEOS Submittal ID:** 571256

**GEOS Hyperlink:** 

https://geos.epd.georgia.gov/GA/GEOS/Public/EnSuite/Shared/pages/util/StreamDoc.ashx?id=1

003356&type=PERMIT\_FILLED\_OBJECT

# **Wayne County**

**EPD Notice Type:** LAS Permit Reissuance

Permit No.: GAJ020027

Facility Name: City of Odum, Odum Water Pollution Control Plant (WPCP)

Mailing Address: Post Office Box 159, Odum, Georgia 31555

Facility Address: Reddish Road, Odum, Georgia 31555

River Basin: Satilla Receiving Water: N/A

Description: Up to 0.075 MGD of treated domestic wastewater is being land applied on a

dedicated site.

GEOS Submittal ID: 560961

**GEOS Hyperlink:** 

https://geos.epd.georgia.gov/GA/GEOS/Public/EnSuite/Shared/pages/util/StreamDoc.ashx?id=1

004169&type=PERMIT\_FILLED\_OBJECT

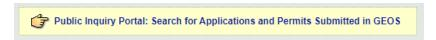


#### **PUBLIC NOTICE NO. 2021–22ML**

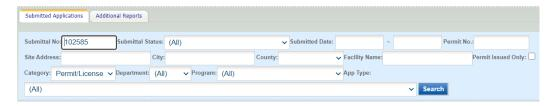
**NOVEMBER 30, 2021** 

#### Directions to Access the Georgia EPD Online System (GEOS) Public Portal

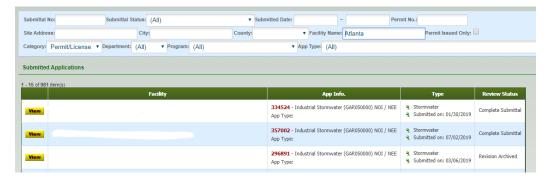
- 1. Navigate to the GEOS homepage: https://geos.epd.georgia.gov/GA/GEOS/Public/GovEnt/Shared/Pages/Main/Login.aspx
- 2. Find the Public Inquiry Portal link in the middle of the page or navigate directly to: <a href="https://geos.epd.georgia.gov/GA/GEOS/Public/Client/GA\_GEOS/Public/Pages/PublicApplicationList.aspx">https://geos.epd.georgia.gov/GA/GEOS/Public/Client/GA\_GEOS/Public/Pages/PublicApplicationList.aspx</a>



3. The easiest way to locate the facility and associated documents is to only enter the GEOS submittal ID provided in the public notice.



4. If the GEOS submittal ID was not provided or it's not working, enter the site address or facility name and select "Search" to find a submittal. Note that partial search terms are allowed and encouraged when exact terms including punctuation are not precisely known. Less is more when searching in the GEOS portal. As you can see below, the search results provide the facility name, application information, application type, and the application review status.



5. Selecting "View" will allow the searcher to view the submittal information, application form, attachments, and where applicable, the draft and final issued permit.