SITE NAME: Dow Chemical - Dalton Site

LOCATION: 1467 Prosser Dr., SE

Dalton, Whitfield County, GA 30721

Latitude  $34^{\circ} 37' 58"N$  Longitude  $84^{\circ} 55' 41"W$ 

ACREAGE PARCEL NUMBER

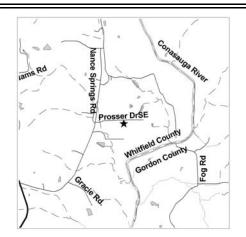
380.2

**DATE LISTED** 6/29/1994

LAST KNOWN PROPERTY OWNER:

13-202-01-000

Styron LLC 1000 Chesterbrook Blvd, Suite 300 Berwyn, PA 19312-1084



# STATUS OF CLEANUP ACTIVITIES:

Cleanup activities are being conducted for source materials, soil, and groundwater.

CLEANUP PRIORITY: The Director has designated this site as a Class IV

### GA EPD DIRECTOR'S DETERMINATION REGARDING CORRECTIVE ACTION:

The Director has determined that this site requires corrective action.

# REGULATED SUBSTANCES RELEASED, AND THREATS TO HUMAN HEALTH AND ENVIRONMENT POSED BY THE RELEASE:

This site has a known release of Carbon tetrachloride in groundwater at levels exceeding the reportable quantity. No human exposure via drinking water is suspected from this release. The nearest drinking water well is between 0.5 and 1 miles from the area affected by the release.

Substance Name	GW	Soil	Substance Name	GW Soil
1,1,1,2-Tetrachloroethane	<b>✓</b>		1,1,2-Trichloroethane	
1,1-Dichloroethene	<b>✓</b>	✓	1,1-Dichloroethene	<b>✓ ✓</b>
Bromoform	<b>✓</b>		Bromoform	
Carbon tetrachloride	<b>✓</b>	✓	Carbon tetrachloride	
Chloroform	<b>✓</b>	✓	Chloroform	
Chromium		<b>✓</b>	Chromium	
Dichloromethane	<b>✓</b>		Dichloromethane	
Ethylbenzene	<b>✓</b>	<b>✓</b>	Ethylbenzene	<b>✓</b>
Pyrene	<b>✓</b>	<b>✓</b>	Pyrene	
Styrene	<b>✓</b>		Styrene	<b>✓</b> □
Tetrachloroethene	<b>✓</b>		Tetrachloroethene	
Toluene	<b>✓</b>	<b>✓</b>	Toluene	<b>✓ ✓</b>
trans-1,2-Dichloroethene	<b>✓</b>		trans-1,2-Dichloroethene	<b>✓</b> □
Trichloroethene	<b>✓</b>	<b>✓</b>	Trichloroethene	<b>✓ ✓</b>
Vinyl chloride	<b>✓</b>		Vinyl chloride	✓ □

SITE NAME: Shaver's Farm

LOCATION: 651 Shaver Farm Road

Chickamauga, Walker County, GA 30707

Latitude 34 ° 47 ' 56 " N Longitude 85 ° 18 ' 27 " W

ACREAGE	PARCEL NUMBER	DATE LISTED
22.7	0292 012C	6/29/1994
11.06	0292 012B	6/29/1994
4.59	0292 012A	6/29/1994
10	0292 028	6/29/1994
119.44	0292 012	6/29/1994
113	0292 015	6/29/1994



### LAST KNOWN PROPERTY OWNER:

Vivian Compton as Trustee

503 Shaver Road

Chickamauga, GA 30707

Luther Hegwood

4803 Hooker Road

Chattanooga, TN 37407

### STATUS OF CLEANUP ACTIVITIES:

Investigations are being conducted to determine how much cleanup is necessary for source materials, soil, and groundwater.

CLEANUP PRIORITY: The Director has designated this site as a Class II

### GA EPD DIRECTOR'S DETERMINATION REGARDING CORRECTIVE ACTION:

Pending

# REGULATED SUBSTANCES RELEASED, AND THREATS TO HUMAN HEALTH AND ENVIRONMENT POSED BY THE RELEASE:

This site has a suspected release of Dicamba in groundwater at levels exceeding the reportable quantity. No human exposure via drinking water is suspected from this release. The nearest drinking water well is less than 0.5 miles from the area affected by the release.

GW Soil	Substance Name	GW Soil
	Arsenic	
	Benzonitrile	
	Chromium	
	Dicamba	<b>✓ ✓</b>
	Toluene	
		Arsenic  Benzonitrile  Chromium  Dicamba  Toluene

**SITE NAME:** CSX Transportation - Savannah (Tremont Road)

**LOCATION:** 3000 Tremont Rd.

Savannah, Chatham County, GA 31405

Latitude 32 ° 03 ' 44 " N Longitude 81 ° 08 ' 57 " W

ACREAGE PARCEL NUMBER

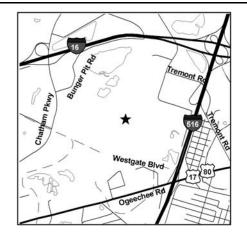
DATE LISTED

26.04 2-0711-01-001L

6/29/1994

### LAST KNOWN PROPERTY OWNER:

CSX Transportation, Inc. 500 Water Street
Jacksonville, FL 32202



### STATUS OF CLEANUP ACTIVITIES:

Hazardous Site Response Act cleanup levels have been met for source materials and soil. Cleanup activities are being conducted for groundwater.

CLEANUP PRIORITY: The Director has designated this site as a Class V

### GA EPD DIRECTOR'S DETERMINATION REGARDING CORRECTIVE ACTION:

The Director has determined that this site requires corrective action.

# REGULATED SUBSTANCES RELEASED, AND THREATS TO HUMAN HEALTH AND ENVIRONMENT POSED BY THE RELEASE:

This site has a suspected release of Lead in groundwater at levels exceeding the reportable quantity. No human exposure via drinking water is suspected from this release. The nearest drinking water well is between 0.5 and 1 miles from the area affected by the release.

This site has a known release of Lead in soil at levels exceeding the reportable quantity. This site has unlimited access. The nearest resident individual is between 301 and 1000 feet from the area affected by the release.

Substance Name	GW	Soil	Substance Name	GW Soil
1,2-Dichlorobenzene	<b>✓</b>		2,3,4,6-Tetrachlorophenol	
2,4,6-Trichlorophenol	✓		2,4-Dichlorophenol	
Acenaphthene		✓	Acenaphthylene	
Anthracene	✓	<b>✓</b>	Aroclor 1260	
Arsenic	✓	<b>✓</b>	Barium	
Benzene		<b>✓</b>	Benzo(a)anthracene	
Benzo(k)fluoranthene		✓	bis(2-Ethylhexyl) phthalate	
Butyl benzyl phthalate	<b>✓</b>	<b>✓</b>	Chromium	
Chrysene	<b>✓</b>	<b>✓</b>	Dibutyl phthalate	
Dichloromethane		<b>✓</b>	Ethylbenzene	
Fluoranthene	<b>✓</b>	<b>✓</b>	Fluorene	
Heptachlor	<b>✓</b>		Lead	
Naphthalene	<b>✓</b>	<b>✓</b>	Pentachlorophenol	
Phenanthrene	✓	<b>✓</b>	Phenol	<b>V</b>
Pyrene	✓	<b>✓</b>	Silver	
Toluene	✓	<b>✓</b>	Xylenes	<b>✓</b>

SITE NAME: G. C. Lee Site LOCATION: Lutz Farm Road

Dupont, Clinch County, GA 31630

Latitude  $30^{\circ}59'18"N$  Longitude  $82^{\circ}53'48"W$ 

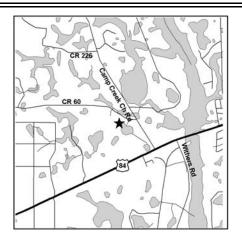
ACREAGE PARCEL NUMBER

DATE LISTED

272.7 021 003 6/29/1994

### LAST KNOWN PROPERTY OWNER:

Estate of Grover C. Lee P.O. Box 72 Dupont, GA 31630



# STATUS OF CLEANUP ACTIVITIES:

Cleanup activities are being conducted for source materials, soil, and groundwater.

CLEANUP PRIORITY: The Director has designated this site as a Class IV

### GA EPD DIRECTOR'S DETERMINATION REGARDING CORRECTIVE ACTION:

The Director has determined that this site requires corrective action.

# REGULATED SUBSTANCES RELEASED, AND THREATS TO HUMAN HEALTH AND ENVIRONMENT POSED BY THE RELEASE:

This site has a known release of Lead in groundwater at levels exceeding the reportable quantity. No human exposure via drinking water is suspected from this release. The nearest drinking water well is less than 0.5 miles from the area affected by the release.

Substance Name	GW Soil	Substance Name	GW Soil
Barium		Benzo(a)anthracene	
Benzo(a)pyrene		Benzo(b)fluoranthene	
Benzo(ghi)perylene		Benzo(k)fluoranthene	
bis(2-Ethylhexyl) phthalate		Cadmium	
Carbon disulfide		Chromium	
Chrysene		Dibenzo(a,h)anthracene	
Fluoranthene		Indeno(1,2,3-cd)pyrene	
Lead		Phenanthrene	
Pyrene		Selenium	
Silver			

# GEORGIA ENVIRONMENTAL PROTECTION DIVISION HAZARDOUS SITE INVENTORY

Site Number

10006

SITE NAME: Hercules 009 Landfill - NPL Site

LOCATION: Granville Nix Rd and Ga Hwy 25 (Golden Isles Pkwy)

Brunswick, Glynn County, GA 31521

Latitude 31 ° 12 ' 34 " N Longitude 81 ° 29 ' 17 " W

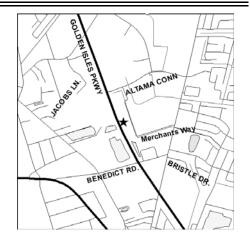
ACREAGE PARCEL NUMBER

DATE LISTED

8.2 03-04607 8.3 03-04977 6/29/1994 6/29/1994

### LAST KNOWN PROPERTY OWNER:

Hercules, LLC Hercules Plaza, 1313 North Market Street Wilmington, DE 19894-0001



### STATUS OF CLEANUP ACTIVITIES:

Cleanup activities are being conducted for source materials and groundwater.

CLEANUP PRIORITY: The Director has designated this site as a Class IV

### GA EPD DIRECTOR'S DETERMINATION REGARDING CORRECTIVE ACTION:

The Director has determined that this site requires corrective action.

# REGULATED SUBSTANCES RELEASED, AND THREATS TO HUMAN HEALTH AND ENVIRONMENT POSED BY THE RELEASE:

This site has a known release of Toxaphene in groundwater at levels exceeding the reportable quantity. No human exposure via drinking water is suspected from this release. The nearest drinking water well is less than 0.5 miles from the area affected by the release.

Substance Name	GW Soil	Substance Name	GW Soil
Benzene	<b>✓</b> □	Toxaphene	<b>V</b>

SITE NAME: CSX Transportation - Middleton Derailment LOCATION: Intersection of County Roads 296 & 304

Middleton, Elbert County, GA 30635

Latitude  $34^{\circ} 05' 52" N$  Longitude  $82^{\circ} 46' 07" W$ 

ACREAGE PARCEL NUMBER

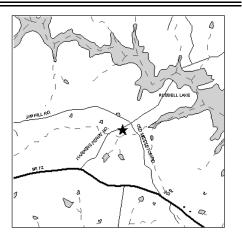
DATE LISTED

5.2 064 008 CSX Transportation ROW

6/29/1994

### LAST KNOWN PROPERTY OWNER:

CSX Transportation, Inc. 500 Water Street
Jacksonville, FL 32202



EPD received notification of a release to the following property(s), and determined on the indicated date that the property should be sublisted as part of this site.

PARCEL NAMEACREAGEPARCEL NUMBERDATE LISTEDLong Meadow LLC381.8064 0086/29/1994

### STATUS OF CLEANUP ACTIVITIES:

Cleanup activities are being conducted for source materials, soil, and groundwater.

CLEANUP PRIORITY: The Director has designated this site as a Class IV

### GA EPD DIRECTOR'S DETERMINATION REGARDING CORRECTIVE ACTION:

The Director has determined that this site requires corrective action.

# REGULATED SUBSTANCES RELEASED, AND THREATS TO HUMAN HEALTH AND ENVIRONMENT POSED BY THE RELEASE:

This site has a known release of p-Xylene in groundwater at levels exceeding the reportable quantity. This release has resulted in known human exposure, with no MCL having been established for p-Xylene.

Substance Name	GW Soil	Substance Name	GW Soil
Benzene		Ethylbenzene	<b>✓</b> □
Nitrobenzene		p-Xylene	<b>✓</b> □
Toluene		Xylenes	

SITE NAME: U.S. Army - Fort Gillem - North Landfill Area LOCATION: North Boundary Road & North A Avenue

Forest Park, Clayton County, GA 30297

Latitude  $33^{\circ} 37' 45" N$  Longitude  $84^{\circ} 20' 00" W$ 

ACREAGE PARCEL NUMBER

238.8

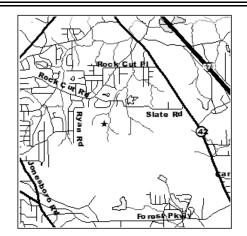
DATE LISTED

7/1/1994



12210 210001

United States Department of the Army, Base Realignment and Closure (BRAC) Division 1508 Hood Ave., Room A-103 Forest Park, GA 30297



### STATUS OF CLEANUP ACTIVITIES:

Cleanup activities are being conducted for source materials and groundwater.

CLEANUP PRIORITY: The Director has designated this site as a Class IV

### GA EPD DIRECTOR'S DETERMINATION REGARDING CORRECTIVE ACTION:

The Director has determined that this site requires corrective action.

# REGULATED SUBSTANCES RELEASED, AND THREATS TO HUMAN HEALTH AND ENVIRONMENT POSED BY THE RELEASE:

This site has a known release of Vinyl chloride in groundwater at levels exceeding the reportable quantity. This release has resulted in known human exposure greater than or equal to the MCL for Vinyl chloride.

Substance Name	GW Soil	Substance Name	GW Soil
1,1,1-Trichloroethane	<b>✓</b>	1,1,2,2-Tetrachloroethane	
1,1-Dichloroethane		1,1-Dichloroethene	
1,2-Dichloroethane	<b>✓</b>	1,2-Dichloropropane	
Aldrin	<b>✓</b>	alpha-Benzenehexachloride	
Antimony		Arsenic	
Barium	<b>✓</b>	Benzene	
Beryllium	<b>✓</b>	bis(2-Ethylhexyl) phthalate	<b>✓</b> □
Cadmium	<b>✓</b>	Carbon tetrachloride	
Chlorobenzene		Chloroform	
Chromium		Chrysene	
DDD	<b>✓</b>	DDE	
delta-Benzenehexachloride	<b>✓</b>	Dibutyl phthalate	
Dichlorobromomethane	<b>✓</b>	Dichloromethane	
Dieldrin	<b>✓</b>	Endosulfan (alpha)	
Endrin		Heptachlor	<b>✓</b> □
Heptachlor epoxide		Indeno(1,2,3-cd)pyrene	
Lead	<b>✓</b>	Lindane	
Mercury	<b>✓</b>	Methyl chloride	
Naphthalene	<b>✓</b>	Nickel	
PCBs	<b>✓</b>	p-Dichlorobenzene	
Selenium	<b>✓</b>	Tetrachloroethene	<b>✓</b>
Thallium		Toluene	<b>✓</b> □
Toxaphene	<b>✓</b>	trans-1,2-Dichloroethene	<b>✓</b>
Trichloroethene	<b>✓</b>	Trichlorofluoromethane	<b>V</b>

# GEORGIA ENVIRONMENTAL PROTECTION DIVISION HAZARDOUS SITE INVENTORY

Site Number 10009

Vinyl chloride	<b>✓</b>	<b>V</b>

SITE NAME: Fox Manufacturing Company

100 East Callahan St. LOCATION:

Rome, Floyd County, GA 30161

Latitude 34 o 15 ' 53 " N Longitude 85 ° 09 ' 18 " W

**PARCEL NUMBER ACREAGE** J13I 274

**DATE LISTED** 6/29/1994 6/29/1994 6/29/1994

1.07 J13I 273 2.76 J13I 273A

# LAST KNOWN PROPERTY OWNER:

City of Rome

1.47

601 Broad St., P.O. Box 1433

Rome, GA 30162

Floyd County

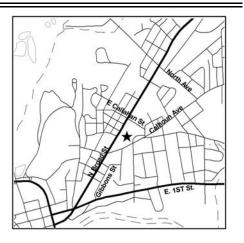
12 East 4th Ave., Suite 210, P.O. Box 946

Rome, GA 30162

Steve Sheffield

95 Three Rivers Drive

Rome, GA 30161



# STATUS OF CLEANUP ACTIVITIES:

Cleanup activities are being conducted for source materials, soil, and groundwater.

CLEANUP PRIORITY: The Director has designated this site as a Class II

### GA EPD DIRECTOR'S DETERMINATION REGARDING CORRECTIVE ACTION:

Pending

# REGULATED SUBSTANCES RELEASED, AND THREATS TO HUMAN HEALTH AND ENVIRONMENT POSED BY THE RELEASE:

This site has a known release of Lead in soil at levels exceeding the reportable quantity. This site has unlimited access. The nearest resident individual is less than 300 feet from the area affected by the release.

Substance Name	GW Soil	Substance Name	GW Soil
Arsenic	<b>V</b>	Barium	<b>V V</b>
Benzo(a)pyrene		Benzo(k)fluoranthene	
bis(2-Ethylhexyl) phthalate		Lead	<b>~</b>
Nickel		Zinc	<b>✓ ✓</b>

SITE NAME: Westinghouse Electric Corp LOCATION: 200 Newton Bridge Road

Athens, Clarke County, GA 30607-1180

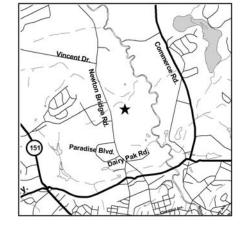
Latitude 33 ° 59 ' 18 " N Longitude 83 ° 23 ' 38 " W

ACREAGE PARCEL NUMBER DATE LISTED

 84.46
 112 004
 6/29/1994

 79.47
 112 004B
 6/29/1994

 72.66
 112 004A
 6/29/1994



# LAST KNOWN PROPERTY OWNER:

ABB, Inc.

PO Box 91532

Raleigh, NC 27675

Power Partners 1 LLC 200 Newton Bridge Road Athens, Georgia 30607

#### STATUS OF CLEANUP ACTIVITIES:

Hazardous Site Response Act cleanup levels have been met for source materials, soil, and groundwater.

CLEANUP PRIORITY: The Director has designated this site as a Class III

### GA EPD DIRECTOR'S DETERMINATION REGARDING CORRECTIVE ACTION:

The Director has determined that this site requires corrective action.

# REGULATED SUBSTANCES RELEASED, AND THREATS TO HUMAN HEALTH AND ENVIRONMENT POSED BY THE RELEASE:

This site has a known release of Lead in soil at levels exceeding the reportable quantity. This site has unlimited access. The nearest resident individual is between 301 and 1000 feet from the area affected by the release.

Substance Name	GW Soil	Substance Name	GW Soil
Antimony		Arsenic	
Barium		Benzo(a)anthracene	
Chromium		Ethylbenzene	
Fluoranthene		Lead	
Xylenes		Zinc	

**SITE NAME:** Langdale Forest Products Corporation

**LOCATION:** 1202 Madison Highway

Valdosta, Lowndes County, GA 31601

Latitude 30 ° 49 ' 02 " N Longitude 83 ° 16 ' 36 " W

ACREAGE PARCEL NUMBER

94.14

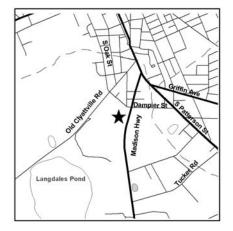
DATE LISTED

6/29/1994

LAST KNOWN PROPERTY OWNER:

Langdale Forest Products, Corp. P.O. Box 1088 Valdosta, GA 31603

0122C 002



# STATUS OF CLEANUP ACTIVITIES:

Cleanup activities are being conducted for source materials, soil, and groundwater.

CLEANUP PRIORITY: The Director has designated this site as a Class IV

### GA EPD DIRECTOR'S DETERMINATION REGARDING CORRECTIVE ACTION:

The Director has determined that this site requires corrective action.

# REGULATED SUBSTANCES RELEASED, AND THREATS TO HUMAN HEALTH AND ENVIRONMENT POSED BY THE RELEASE:

This site has a known release of Benzo(a)pyrene in groundwater at levels exceeding the reportable quantity. No human exposure via drinking water is suspected from this release. The nearest drinking water well is between 1 and 2 miles from the area affected by the release.

Substance Name	GW Soil	Substance Name	GW Soil
2,3,4,6-Tetrachlorophenol		2,4,6-Trichlorophenol	
2,4-Dimethylphenol		2,4-Dinitrophenol	
2-Chlorophenol		Acenaphthene	
Benzo(a)anthracene		Benzo(a)pyrene	
Benzo(b)fluoranthene		Dibenzo(a,h)anthracene	
Fluoranthene		Pentachlorophenol	
Phenol			

SITE NAME: Ingersoll - Rand Sylvania Remediation (fka Torrington/Timken))

400 Friendship Road LOCATION:

Sylvania, Screven County, GA 30467

Latitude 32 ° 45 ' 29 " N Longitude 81 ° 37 ' 09 " W

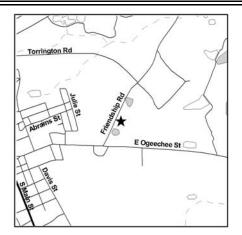
**ACREAGE** PARCEL NUMBER **DATE LISTED** 

6/29/1994

081 024 LAST KNOWN PROPERTY OWNER:

> Koyo Bearings USA LLC 29570 Clemens Road West Lake, OH 44145

86.9



# STATUS OF CLEANUP ACTIVITIES:

Cleanup activities are being conducted for source materials, soil, and groundwater.

CLEANUP PRIORITY: The Director has designated this site as a Class IV

### GA EPD DIRECTOR'S DETERMINATION REGARDING CORRECTIVE ACTION:

The Director has determined that this site requires corrective action.

# REGULATED SUBSTANCES RELEASED, AND THREATS TO HUMAN HEALTH AND ENVIRONMENT POSED BY THE RELEASE:

This site has a known release of Nickel in groundwater at levels exceeding the reportable quantity. No human exposure via drinking water is suspected from this release. The nearest drinking water well is less than 0.5 miles from the area affected by the release.

Substance Name	GW Soil	Substance Name	GW Soil
1,1,1-Trichloroethane	<b>✓</b>	1,1-Dichloroethane	<b>✓</b>
1,1-Dichloroethene	<b>✓</b>	2,4-dinitro - 6 - sec - butylphenol	<b>✓</b>
Acetone	<b>✓</b>	Arsenic	<b>✓</b>
Barium	$\checkmark$	Carbon disulfide	
Chloroform	$\checkmark$	Chromium	<b>✓</b> □
Cyanides (soluble salts and complexes) n.o.s.	<b>✓</b>	Dichloromethane	$\checkmark$
Mercury	<b>✓</b>	Methyl ethyl ketone	<b>✓</b> □
Methyl isobutyl ketone	<b>✓</b>	Nickel	<b>✓</b> □
p-Dioxane	<b>✓</b>	Phenol	
p-Nitrophenol	<b>✓</b>	Selenium	<b>✓</b>
Silver	<b>✓</b>	Trichloroethene	<b>✓</b>
Trichlorofluoromethane	<b>✓</b>	Zinc	

SITE NAME: Blackman Uhler Chemical Company

**LOCATION:** 1010 Glass Factory Avenue

Augusta, Richmond County, GA 30903

Latitude 33 ° 27 ' 03 " N Longitude 81 ° 58 ' 45 " W

ACREAGE PARCEL NUMBER

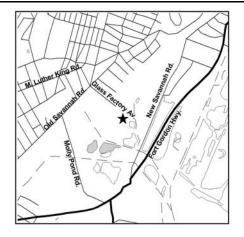
DATE LISTED 6/29/1994 6/29/1994

18.18 073-0-006-00-0 12.02 073-0-001-00-0

### LAST KNOWN PROPERTY OWNER:

SynAlloy Corp. P.O. Box 5627

Spartanburg, SC 29304



### STATUS OF CLEANUP ACTIVITIES:

Cleanup activities are being conducted for source materials, soil, and groundwater.

CLEANUP PRIORITY: The Director has designated this site as a Class IV

### GA EPD DIRECTOR'S DETERMINATION REGARDING CORRECTIVE ACTION:

The Director has determined that this site requires corrective action.

# REGULATED SUBSTANCES RELEASED, AND THREATS TO HUMAN HEALTH AND ENVIRONMENT POSED BY THE RELEASE:

This site has a known release of Cadmium in groundwater at levels exceeding the reportable quantity. No human exposure via drinking water is suspected from this release. The nearest drinking water well is less than 0.5 miles from the area affected by the release.

Substance Name	GW Soil	Substance Name	GW Soil
1,2-Dichloroethane	<b>~</b>	1,2-Dichloropropane	<b>~</b>
2-Chlorophenol	<b>~</b>	4,4'-Methylenebis(2-chloroaniline)	
Aniline	<b>~</b>	Barium	
Beryllium		Cadmium	
Chlorobenzene	<b>✓</b> □	Naphthalene	
Nickel	<b>~</b>	Nitrobenzene	
o-Toluidine		p-Chloroaniline	
p-Nitroaniline	<b>✓</b>		

SITE NAME: Atlantic Wood Industries

**LOCATION:** 202 Oxnard Drive

Port Wentworth, Chatham County, GA 31407

Latitude 32 ° 08 ' 50 " N Longitude 81 ° 08 ' 57 " W

ACREAGE PARCEL NUMBER

DATE LISTED 6/29/1994 6/29/1994

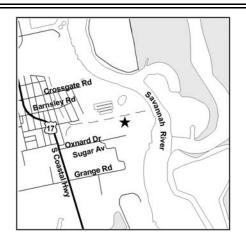
2.3 1-0728-01-001L 56.6 1-0728-01-001

LAST KNOWN PROPERTY OWNER:

Atlantic Wood Industries, Inc.

P.O. Box 1608

Savannah, GA 31402



### STATUS OF CLEANUP ACTIVITIES:

Cleanup activities are being conducted for source materials, soil, and groundwater.

CLEANUP PRIORITY: The Director has designated this site as a Class IV

### GA EPD DIRECTOR'S DETERMINATION REGARDING CORRECTIVE ACTION:

The Director has determined that this site requires corrective action.

# REGULATED SUBSTANCES RELEASED, AND THREATS TO HUMAN HEALTH AND ENVIRONMENT POSED BY THE RELEASE:

This site has a known release of Benzo(a)pyrene in groundwater at levels exceeding the reportable quantity. No human exposure via drinking water is suspected from this release. The nearest drinking water well is between 1 and 2 miles from the area affected by the release.

Substance Name	GW	Soil	Substance Name	GW Soil
2,3,4,6-Tetrachlorophenol	<b>✓</b>	<b>✓</b>	2,4,6-Trichlorophenol	<b>✓ ✓</b>
2,4-Dimethylphenol	✓	<b>✓</b>	2,4-Dinitrophenol	<b>✓ ✓</b>
Acenaphthene	<b>✓</b>	<b>✓</b>	Anthracene	<b>✓ ✓</b>
Arsenic	✓	<b>✓</b>	Benzene	<b>✓ ✓</b>
Benzo(a)anthracene	<b>✓</b>	<b>✓</b>	Benzo(a)pyrene	<b>✓ ✓</b>
Benzo(b)fluoranthene	✓	<b>✓</b>	Chromium	<b>✓ ✓</b>
Cyanides (soluble salts and complexes) n.o.s.	✓	<b>✓</b>	Dibenzo(a,h)anthracene	<b>✓ ✓</b>
Ethylbenzene	✓	<b>✓</b>	Fluoranthene	
Fluorene	✓	<b>✓</b>	Formaldehyde	
m-Cresol	<b>✓</b>	<b>✓</b>	Methyl ethyl ketone	
Naphthalene	<b>✓</b>	<b>✓</b>	p-Cresol	<b>✓ ✓</b>
Pentachlorophenol	<b>✓</b>	<b>✓</b>	Pyrene	
Toluene	✓	✓	Xylenes	<b>✓</b>

# GEORGIA ENVIRONMENTAL PROTECTION DIVISION HAZARDOUS SITE INVENTORY

Site Number

10019

SITE NAME: Powersville Landfill - NPL Site

LOCATION: Intersection of Newell Rd (GA 247 Conn) & GA 49N

Powersville, Peach County, GA 31074

Latitude  $32^{\circ}36'36"N$  Longitude  $83^{\circ}47'36"W$ 

ACREAGE PARCEL NUMBER

DATE LISTED

6/29/1994

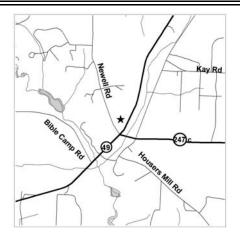
LAST KNOWN PROPERTY OWNER:

043A 010

Peach County Board of Commissioners P.O. Box 468, 205 West Church Street

Fort Valley, GA 31030

28.69



# STATUS OF CLEANUP ACTIVITIES:

Cleanup activities are being conducted for source materials and groundwater.

CLEANUP PRIORITY: The Director has designated this site as a Class IV

### GA EPD DIRECTOR'S DETERMINATION REGARDING CORRECTIVE ACTION:

The Director has determined that this site requires corrective action.

# REGULATED SUBSTANCES RELEASED, AND THREATS TO HUMAN HEALTH AND ENVIRONMENT POSED BY THE RELEASE:

This site has a known release of Lead in groundwater at levels exceeding the reportable quantity. This release has resulted in known human exposure greater than or equal to the MCL for Lead.

Substance Name	GW Soil	Substance Name	GW Soil
1,2-Dichloroethane	<b>~</b>	Chlordane	
Chromium	<b>~</b>	Dieldrin	<b>✓ ✓</b>
Lead	<b>~</b>	Lindane	<b>✓ ✓</b>
Toxaphene		Vinyl chloride	

SITE NAME: Henkel Site

16

LOCATION: 701 Wissahickon Avenue

Cedartown, Polk County, GA 30125

Latitude 34 ° 00 ' 55 " N Longitude 85 ° 15 ' 58 " W

ACREAGE PARCEL NUMBER

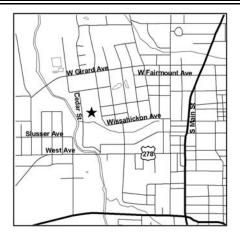
DATE LISTED

6/29/1994

LAST KNOWN PROPERTY OWNER:

C04-086

GEO Specialty Chemicals, Inc. 701 Wissahickon Avenue Cedartown, GA 30125



# STATUS OF CLEANUP ACTIVITIES:

Cleanup activities are being conducted for source materials, soil, and groundwater.

CLEANUP PRIORITY: The Director has designated this site as a Class IV

### GA EPD DIRECTOR'S DETERMINATION REGARDING CORRECTIVE ACTION:

The Director has determined that this site requires corrective action.

# REGULATED SUBSTANCES RELEASED, AND THREATS TO HUMAN HEALTH AND ENVIRONMENT POSED BY THE RELEASE:

This site has a known release of Vinyl chloride in groundwater at levels exceeding the reportable quantity. No human exposure via drinking water is suspected from this release. The nearest drinking water well is less than 0.5 miles from the area affected by the release.

Substance Name	GW Soil	Substance Name	GW Soil
1,2-Dichloroethane	<b>✓</b>	Benzene	<b>✓</b>
Chlorobenzene	<b>✓</b>	Cis-1,2-Dichloroethene	
Ethylbenzene	<b>✓ ✓</b>	Naphthalene	<b>✓</b> □
Tetrachloroethene		Trichloroethene	<b>✓</b> □
Vinyl chloride	<b>V</b>	Xylenes	

SITE NAME: Williams-Mesena Road Landfill

1634 Mesena Road LOCATION:

Thomson, McDuffie County, GA 30824

Latitude  $33^{\circ}27'29"N$ Longitude 82 ° 32 ' 35 " W

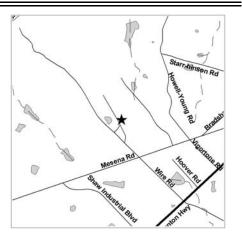
**ACREAGE** PARCEL NUMBER 00200-012-000

**DATE LISTED** 

6/29/1994

### LAST KNOWN PROPERTY OWNER:

Speer Land Company, LLC c/o John Speer, Jr. 2670 Henry Street Augusta, GA 30904



# STATUS OF CLEANUP ACTIVITIES:

Cleanup activities are being conducted for source materials, soil, and groundwater.

CLEANUP PRIORITY: The Director has designated this site as a Class II

### GA EPD DIRECTOR'S DETERMINATION REGARDING CORRECTIVE ACTION:

Pending

121.56

### REGULATED SUBSTANCES RELEASED, AND THREATS TO HUMAN HEALTH AND ENVIRONMENT POSED BY THE RELEASE:

This site has a suspected release of Chromium in groundwater at levels exceeding the reportable quantity. No human exposure via drinking water is suspected from this release. The nearest drinking water well is less than 0.5 miles from the area affected by the release.

This site has a known release of Lead in soil at levels exceeding the reportable quantity. This site has unlimited access. The nearest resident individual is less than 300 feet from the area affected by the release.

Substance Name	GW Soil	Substance Name	GW Soil
Arsenic		Benzene	<b>✓</b> □
Chromium	<b>✓ ✓</b>	Copper	
Dibutyl phthalate		Formaldehyde	
Lead		Methyl isobutyl ketone	

SITE NAME: Baxley Creosoting Company

**LOCATION:** 723 East Parker Street

Baxley, Appling County, GA 31513

Latitude 31 ° 46 ' 29 " N Longitude 82 ° 20 ' 11 " W

ACREAGE PARCEL NUMBER

10.63

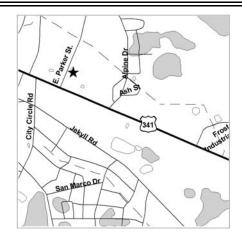
DATE LISTED

6/29/1994



S002 035

Baxley Creosoting Company 581 East Parker Street Baxley, GA 31513



### STATUS OF CLEANUP ACTIVITIES:

Hazardous Site Response Act cleanup levels have been met for source materials and soil. Investigations are being conducted to determine how much cleanup is necessary for groundwater.

CLEANUP PRIORITY: The Director has designated this site as a Class I

### GA EPD DIRECTOR'S DETERMINATION REGARDING CORRECTIVE ACTION:

The Director has determined that this site requires corrective action.

# REGULATED SUBSTANCES RELEASED, AND THREATS TO HUMAN HEALTH AND ENVIRONMENT POSED BY THE RELEASE:

This site has a known release of Benzo(a)pyrene in soil at levels exceeding the reportable quantity. This site has unlimited access. The nearest resident individual is between 301 and 1000 feet from the area affected by the release.

Substance Name	GW Soil	Substance Name	GW Soil
2,3,4,6-Tetrachlorophenol		2,4,6-Trichlorophenol	
Acenaphthene	<b>✓</b> ✓	Anthracene	
Arsenic		Benzo(a)anthracene	
Benzo(a)pyrene		Benzo(b)fluoranthene	
Benzo(k)fluoranthene		Chromium	
Chrysene		Creosote	
Dibenzo(a,h)anthracene		Fluoranthene	<b>✓</b>
Indeno(1,2,3-cd)pyrene		Naphthalene	
Pentachlorophenol		Phenol	
Pyrene			

SITE NAME: TH Agriculture & Nutrition Company - NPL Site

LOCATION: 1401 Schley Avenue

Albany, Dougherty County, GA 31705

Latitude 31 ° 37 ' 02 " N Longitude 84 ° 10 ' 54 " W

ACREAGE PARCEL NUMBER

7.07

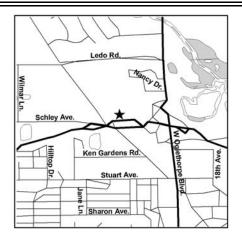
DATE LISTED

6/8/1998

LAST KNOWN PROPERTY OWNER:

000MM/00006/009

Vancleave Builders, LLC 1401 Schley Avenue Albany, GA 31701



EPD received notification of a release to the following property(s), and determined on the indicated date that the property should be sublisted as part of this site.

PARCEL NAME ACREAGE PARCEL NUMBER DATE LISTED

Jones Welding and Supply Property

4.7 000MM/00006/010

6/8/1998

STATUS OF CLEANUP ACTIVITIES:

Cleanup activities are being conducted for source materials, soil, and groundwater.

CLEANUP PRIORITY: The Director has designated this site as a Class IV

### GA EPD DIRECTOR'S DETERMINATION REGARDING CORRECTIVE ACTION:

The Director has determined that this site requires corrective action.

# REGULATED SUBSTANCES RELEASED, AND THREATS TO HUMAN HEALTH AND ENVIRONMENT POSED BY THE RELEASE:

This site has a known release of Endrin in groundwater at levels exceeding the reportable quantity. No human exposure via drinking water is suspected from this release. The nearest drinking water well is between 0.5 and 1 miles from the area affected by the release.

Substance Name	GW Soil	Substance Name	GW Soil
1,2,4-Trichlorobenzene	<b>✓</b> ✓	1,2-Dichlorobenzene	<b>V</b>
1,2-Dichloropropane	<b>✓ ✓</b>	1,3-Dichloropropene	
2,4,5-Trichlorophenol		2,4,5-Trichlorophenoxyacetic acid	<b>✓</b>
2,4-Dichlorophenol		2,4-Dimethylphenol	<b>✓</b>
2,4-dinitro - 6 - sec - butylphenol	<b>✓</b>	Acenaphthene	
Acetone	<b>✓ ✓</b>	Aldrin	<b>✓</b>
Benzene	<b>✓ ✓</b>	Benzo(a)anthracene	
Benzo(a)pyrene		Benzo(b)fluoranthene	
Benzo(k)fluoranthene		bis(2-Ethylhexyl) phthalate	<b>✓</b>
Butyl benzyl phthalate	<b>✓</b>	Carbon disulfide	
Chlordane		Chlorobenzene	<b>V</b>
Chloroform	<b>✓ ✓</b>	Chrysene	
DDD	<b>✓ ✓</b>	DDE	<b>V</b>
DDT	<b>✓ ✓</b>	Dibromochloropropane	
Dicamba	<b>✓ ✓</b>	Dichloromethane	<b>✓</b>
Dieldrin	<b>✓ ✓</b>	Dursban	
Endosulfan (mixed isomers)		Endrin	<b>✓</b>
Ethylbenzene	<b>✓</b>	Ethylene dibromide	<b>V</b>
Fluoranthene		Heptachlor	

# GEORGIA ENVIRONMENTAL PROTECTION DIVISION HAZARDOUS SITE INVENTORY

Site Number 10024

Indeno(1,2,3-cd)pyrene	Isophorone	<b>✓ ✓</b>
Lindane	Malathion	
Methyl ethyl ketone	Methyl parathion	
Naphthalene	Nitrobenzene	
Parathion	p-Dichlorobenzene	<b>✓ ✓</b>
p-Nitrophenol	Pyrene	
Tetrachloroethene	Toluene	<b>✓ ✓</b>
Toxaphene	Trichloroethene	
Xylenes		

**SITE NAME:** GA Dept of Trans - Dist 4 Main HQ (Former)

LOCATION: 213 Walker Street

Douglas, Coffee County, GA 31533

Latitude 31 ° 31 ' 04 " N Longitude 82 ° 51 ' 12 " W

ACREAGE PARCEL NUMBER

13.6

DATE LISTED

7/1/1994

LAST KNOWN PROPERTY OWNER:

D011 220

Ga Dept of Trans. Office of Maintenance 600 West Peachtree Street, 10th Floor Atlanta, GA 31308



EPD received notification of a release to the following property(s), and determined on the indicated date that the property should be sublisted as part of this site.

PARCEL NAME	ACREAGE	PARCEL NUMBER	DATE LISTED
Lott's Building Supplies	16.1	D010 013	7/25/1997
Sharma Hospitality, LLC	4.86	D011 215	7/25/1997

### STATUS OF CLEANUP ACTIVITIES:

Cleanup activities are being conducted for source materials, soil, and groundwater.

**CLEANUP PRIORITY:** The Director has designated this site as a Class I

### GA EPD DIRECTOR'S DETERMINATION REGARDING CORRECTIVE ACTION:

The Director has determined that this site requires corrective action.

# REGULATED SUBSTANCES RELEASED, AND THREATS TO HUMAN HEALTH AND ENVIRONMENT POSED BY THE RELEASE:

This site has a known release of Lead in groundwater at levels exceeding the reportable quantity. No human exposure via drinking water is suspected from this release. The nearest drinking water well is less than 0.5 miles from the area affected by the release.

This site has a known release of Benzo(b)fluoranthene in soil at levels exceeding the reportable quantity. This site has limited access. The nearest resident individual is less than 300 feet from the area affected by the release.

Substance Name	GW Soil	Substance Name	GW Soil
Acenaphthene	<b>V</b>	Acenaphthylene	
Anthracene	<b>✓</b> ✓	Antimony	
Benzene	<b>~</b>	Benzo(a)anthracene	
Benzo(a)pyrene		Benzo(b)fluoranthene	
Benzo(ghi)perylene		Benzo(k)fluoranthene	
Chromium		Chrysene	
Dibenzo(a,h)anthracene	<b>~</b>	Ethylbenzene	
Fluoranthene		Fluorene	
Indeno(1,2,3-cd)pyrene		Lead	
Naphthalene		Phenanthrene	
Pyrene		Toluene	
Xylenes			

SITE NAME: CSX Transportation - Waycross Facility

LOCATION: 1100 W. Hamilton Avenue

Waycross, Ware County, GA 31501

Latitude 31 ° 11 ' 56 " N Longitude 82 ° 22 ' 06 " W

ACREAGE PARCEL NUMBER

DATE LISTED

6/29/1994

LAST KNOWN PROPERTY OWNER:

WA1106 001

CSX Transportation, Inc. 500 Water Street
Jacksonville, FL 32202

141.42



# STATUS OF CLEANUP ACTIVITIES:

Cleanup activities are being conducted for source materials, soil, and groundwater.

CLEANUP PRIORITY: The Director has designated this site as a Class IV

### GA EPD DIRECTOR'S DETERMINATION REGARDING CORRECTIVE ACTION:

The Director has determined that this site requires corrective action.

# REGULATED SUBSTANCES RELEASED, AND THREATS TO HUMAN HEALTH AND ENVIRONMENT POSED BY THE RELEASE:

This site has a known release of Vinyl chloride in groundwater at levels exceeding the reportable quantity. No human exposure via drinking water is suspected from this release. The nearest drinking water well is less than 0.5 miles from the area affected by the release.

This site has a known release of Tetrachloroethene in soil at levels exceeding the reportable quantity. This site has limited access. The nearest resident individual is between 301 and 1000 feet from the area affected by the release.

Substance Name	GW Soil	Substance Name	GW Soil
1,1-Dichloroethane	<b>V</b>	1,1-Dichloroethene	<b>V</b>
1,2-Dichlorobenzene	<b>✓</b>	Acenaphthene	
Acetone	<b>✓</b>	Barium	<b>~</b>
Chlorobenzene	<b>✓</b>	Cis-1,2-Dichloroethene	<b>~</b>
Creosote	<b>✓</b>	Dichloromethane	
Fluoranthene	<b>✓</b>	Fluorene	<b>~</b>
Lead	<b>✓</b>	Naphthalene	
Pyrene	<b>✓</b>	Tetrachloroethene	
trans-1,2-Dichloroethene	<b>✓</b>	Trichloroethene	
Vinyl chloride	<b>✓</b> □	Xylenes	
Zinc	<b>✓</b>		

SITE NAME: Graphic Packaging International, Inc.
LOCATION: 100 Graphic Packaging International Way

Macon, Bibb County, GA 31206

Latitude 32 ° 46 ' 19 " N Longitude 83 ° 37 ' 38 " W

ACREAGE PARCEL NUMBER

ER DATE LISTED
6/29/1994
6/29/1994

### LAST KNOWN PROPERTY OWNER:

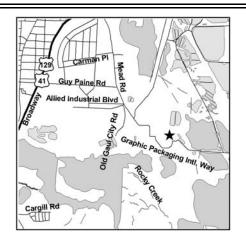
Q1100002201

RS100001300

Graphic Packaging 814 Livingston Court Marietta, GA 30067

3.45

357.49



#### STATUS OF CLEANUP ACTIVITIES:

Cleanup activities are being conducted for source materials, soil, and groundwater.

CLEANUP PRIORITY: The Director has designated this site as a Class IV

# GA EPD DIRECTOR'S DETERMINATION REGARDING CORRECTIVE ACTION:

The Director has determined that this site requires corrective action.

# REGULATED SUBSTANCES RELEASED, AND THREATS TO HUMAN HEALTH AND ENVIRONMENT POSED BY THE RELEASE:

This site has a known release of Chromium in groundwater at levels exceeding the reportable quantity. No human exposure via drinking water is suspected from this release. The nearest drinking water well is between 1 and 2 miles from the area affected by the release.

Substance Name	GW Soil	Substance Name	GW Soil
1,1-Dichloroethane	<b>✓</b>	Acenaphthene	
Acetone	<b>✓</b>	Antimony	
Arsenic	<b>✓</b> ✓	Barium	
Benzene	<b>✓</b> ✓	Benzo(a)anthracene	
Benzoic acid		bis(2-Ethylhexyl) phthalate	
Bromoform	<b>✓</b>	Cadmium	
Carbon disulfide	<b>✓</b>	Carbon tetrachloride	
Chloroform	<b>✓</b>	Chromium	
Dibutyl phthalate		Dichlorobromomethane	
Dichloromethane	<b>✓</b> ✓	Ethylbenzene	
Fluoranthene	<b>✓</b>	Fluorene	
Lead	<b>✓</b> ✓	Mercury	
Naphthalene		Nickel	
Phenol	<b>✓</b>	p-Nitrophenol	
Pyrene		Toluene	
Trichloroethene		Trichlorofluoromethane	
Vanadium {reference only, not regulated substance}		Xylenes	
Zinc	<b>✓</b> ✓		

SITE NAME: Escambia Treating Company - Brunswick (aka Brunswick

LOCATION: 1060 & 780 Perry Lane Road

Brunswick, Glynn County, GA 31520

Latitude 31 ° 14 ' 33 " N Longitude 81 ° 31 ' 54 " W

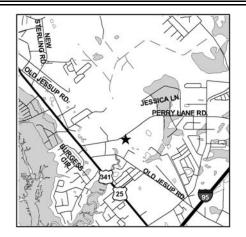
ACREAGE PARCEL NUMBER DATE LISTED

 20.62
 03-10600
 6/29/1994

 55.16
 03-05556
 6/29/1994

## LAST KNOWN PROPERTY OWNER:

Escambia Treating Company 780 Perry Lane Road Brunswick, GA 31520



### STATUS OF CLEANUP ACTIVITIES:

Cleanup activities are being conducted for source materials, soil, and groundwater.

CLEANUP PRIORITY: The Director has designated this site as a Class II

### GA EPD DIRECTOR'S DETERMINATION REGARDING CORRECTIVE ACTION:

Pending

# REGULATED SUBSTANCES RELEASED, AND THREATS TO HUMAN HEALTH AND ENVIRONMENT POSED BY THE RELEASE:

This site has a known release of Arsenic in groundwater at levels exceeding the reportable quantity. No human exposure via drinking water is suspected from this release. The nearest drinking water well is less than 0.5 miles from the area affected by the release.

This site has a known release of Arsenic in soil at levels exceeding the reportable quantity. This site has limited access. The nearest resident individual is between 301 and 1000 feet from the area affected by the release.

Substance Name	GW Soil	Substance Name	GW Soil
2,4-Dimethylphenol	<b>✓ ✓</b>	Arsenic	<b>✓ ✓</b>
Barium	<b>✓ ✓</b>	Benzene	
bis(2-Ethylhexyl) phthalate	<b>✓ ✓</b>	Chloroform	<b>V</b>
Creosote		Dibromochloromethane	<b>V</b>
Dichlorobromomethane	<b>✓ ✓</b>	Ethylbenzene	
Methyl ethyl ketone	<b>✓ ✓</b>	p-Dichlorobenzene	<b>✓ ✓</b>
Pentachlorophenol		Tetrahydrofuran	
Toluene	<b>✓ ✓</b>	Xylenes	<b>V</b>
Zinc	<b>✓ ✓</b>		

SITE NAME: Escambia Treating Company - Camilla

LOCATION: 131 E. Bennett St.

Camilla, Mitchell County, GA 31730

Latitude 31 ° 13 ' 16 " N Longitude 84 ° 12 ' 16 " W

ACREAGE PARCEL NUMBER

DATE LISTED

40.03 C0230-050-000 2.13 C0220-024-000 6/29/1994 6/29/1994

# LAST KNOWN PROPERTY OWNER:

Camilla Wood Preserving & Escambia Treating

Co.

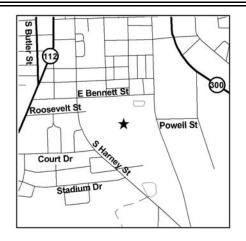
131 East Bennett St.

Camilla, GA 31730

City of Camilla

P.O. Box 31730

Camilla, GA 31730



### STATUS OF CLEANUP ACTIVITIES:

Cleanup activities are being conducted for source materials, soil, and groundwater.

CLEANUP PRIORITY: The Director has designated this site as a Class II

# GA EPD DIRECTOR'S DETERMINATION REGARDING CORRECTIVE ACTION:

Pending

# REGULATED SUBSTANCES RELEASED, AND THREATS TO HUMAN HEALTH AND ENVIRONMENT POSED BY THE RELEASE:

This site has a suspected release of Benzo(a)pyrene in groundwater at levels exceeding the reportable quantity. No human exposure via drinking water is suspected from this release. The nearest drinking water well is less than 0.5 miles from the area affected by the release.

This site has a known release of Benzo(a)pyrene in soil at levels exceeding the reportable quantity. This site has limited access. The nearest resident individual is between 301 and 1000 feet from the area affected by the release.

Substance Name	GW	Soil	Substance Name	GW	Soil
1,2,4-Trichlorobenzene		<b>✓</b>	2,4,5-Trichlorophenol	<b>✓</b>	
2,4,6-Trichlorophenol	✓		2,4-Dimethylphenol	<b>✓</b>	<b>✓</b>
2-Chlorophenol		✓	Acenaphthene	✓	<b>✓</b>
Acenaphthylene	✓		Acetone	<b>✓</b>	<b>✓</b>
Anthracene	<b>✓</b>	<b>✓</b>	Benzene	<b>✓</b>	<b>✓</b>
Benzo(a)anthracene	✓	<b>✓</b>	Benzo(a)pyrene	<b>✓</b>	<b>✓</b>
Benzo(b)fluoranthene		✓	Benzo(ghi)perylene		<b>✓</b>
Benzo(k)fluoranthene		✓	bis(2-Ethylhexyl) phthalate	<b>✓</b>	<b>✓</b>
Chrysene	✓	<b>✓</b>	Dibenzo(a,h)anthracene		<b>✓</b>
Di-n-octyl phthalate		<b>✓</b>	Di-n-propylnitrosamine		<b>✓</b>
Fluoranthene	<b>✓</b>	<b>✓</b>	Fluorene	<b>✓</b>	<b>✓</b>
Indeno(1,2,3-cd)pyrene		✓	Naphthalene	<b>✓</b>	<b>✓</b>
o-Cresol	✓		p-Cresol	<b>✓</b>	<b>✓</b>
p-Dichlorobenzene		<b>✓</b>	Pentachlorophenol	<b>✓</b>	<b>✓</b>
Phenanthrene	✓	<b>✓</b>	Phenol	<b>✓</b>	
Pyrene	✓	<b>✓</b>	Tetrahydrofuran	<b>✓</b>	<b>✓</b>
Toluene	<b>✓</b>	<b>✓</b>	Xylenes	<b>✓</b>	<b>✓</b>

**SITE NAME:** Turner Air Force Base (Former)

00400/0001/001

**LOCATION:** 405 Cordelle Road

Albany, Dougherty County, GA 31708

Latitude 31 ° 35 ' 21 " N Longitude 84 ° 05 ' 05 " W

ACREAGE PARCEL NUMBER

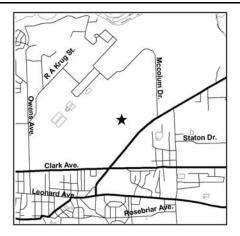
148

DATE LISTED

6/29/1994

### LAST KNOWN PROPERTY OWNER:

Miller Coors LLC 3939 West Highland Blvd. Milwakee, WI 53208



# STATUS OF CLEANUP ACTIVITIES:

Investigations are being conducted to determine how much cleanup is necessary for source materials, soil, and groundwater.

CLEANUP PRIORITY: The Director has designated this site as a Class II

# GA EPD DIRECTOR'S DETERMINATION REGARDING CORRECTIVE ACTION:

Pending

# REGULATED SUBSTANCES RELEASED, AND THREATS TO HUMAN HEALTH AND ENVIRONMENT POSED BY THE RELEASE:

This site has a known release of Dieldrin in groundwater at levels exceeding the reportable quantity. No human exposure via drinking water is suspected from this release. The nearest drinking water well is between 0.5 and 1 miles from the area affected by the release.

Substance Name	GW Soil	Substance Name	GW Soil
1,1,1-Trichloroethane	<b>✓</b>	1,1-Dichloroethane	
1,1-Dichloroethene	<b>✓</b>	Acetone	
Aldrin		alpha-Benzenehexachloride	
Arsenic	<b>✓</b>	Barium	
beta-Benzenehexachloride		bis(2-Ethylhexyl) phthalate	
Chloroform		Chromium	
Cis-1,2-Dichloroethene		DDE	
DDT		Dichloromethane	
Dieldrin		Endrin	
Heptachlor		Heptachlor epoxide	
Lead		Lindane	
Mercury		Methoxychlor	
trans-1,2-Dichloroethene		Trichloroethene	
Vinyl chloride	<b>✓</b>		

SITE NAME: Brockway Standard - Homerville Plant

**LOCATION:** 1601 Valdosta Highway

Homerville, Clinch County, GA 31634

Latitude 31 ° 01 ' 45 " N Longitude 82 ° 46 ' 25 " W

ACREAGE PARCEL NUMBER

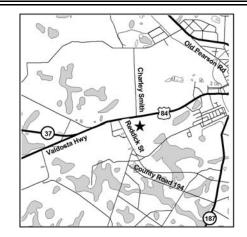
DATE LISTED

51.81 Map 63, Parcel 40 (aka 063 040)

6/29/1994

### LAST KNOWN PROPERTY OWNER:

BWAY Corporation 8607 Roberts Drive Atlanta, GA 30350



# STATUS OF CLEANUP ACTIVITIES:

Cleanup activities are being conducted for source materials, soil, and groundwater.

CLEANUP PRIORITY: The Director has designated this site as a Class II

### GA EPD DIRECTOR'S DETERMINATION REGARDING CORRECTIVE ACTION:

Pending

# REGULATED SUBSTANCES RELEASED, AND THREATS TO HUMAN HEALTH AND ENVIRONMENT POSED BY THE RELEASE:

This site has a known release of Vinyl chloride in groundwater at levels exceeding the reportable quantity. No human exposure via drinking water is suspected from this release. The nearest drinking water well is less than 0.5 miles from the area affected by the release.

Substance Name	GW Soil	Substance Name	GW Soil
1,1,1-Trichloroethane	<b>V</b>	1,1,2-Trichloroethane	
1,1-Dichloroethane	<b>✓</b> ✓	1,1-Dichloroethene	
1,2-Dichloroethane		Acetone	
Barium		Benzene	
bis(2-Ethylhexyl) phthalate		Cadmium	
Chlorobenzene		Chloroethane	
Chloroform		Chromium	
Copper		Dichloromethane	
Ethylbenzene		Lead	
Mercury		Methyl ethyl ketone	
Methyl isobutyl ketone		Nickel	
Selenium		Silver	
Styrene		Tetrachloroethene	
Toluene		trans-1,2-Dichloroethene	
trans-1,2-Dichloroethene		Trichloroethene	
Trichlorofluoromethane		Vinyl chloride	
Xylenes		Zinc	

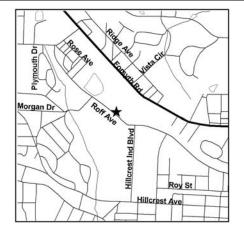
SITE NAME: Southern Wood Piedmont - Central of Georgia Railroad

LOCATION: 3210 Roff Ave

Macon, Bibb County, GA 312043453

Latitude 32 ° 50 ' 49 " N Longitude 83 ° 40 ' 30 " W

ACREAGE	PARCEL NUMBER	DATE LISTED
38	0073003033	6/29/1994
12.39	00730383332C	6/29/1994
35	00710168100	6/29/1994
8.7	00710168100B	6/29/1994



### LAST KNOWN PROPERTY OWNER:

Central of GA RR & So. Reg Ind'l Realty; ATTN:

Fosnot

c/o Norfolk Southern; 110 Franklin Rd. SE

Roanoke, VA 24042-0003

### STATUS OF CLEANUP ACTIVITIES:

Cleanup activities are being conducted for source materials, soil, and groundwater.

CLEANUP PRIORITY: The Director has designated this site as a Class I

#### GA EPD DIRECTOR'S DETERMINATION REGARDING CORRECTIVE ACTION:

The Director has determined that this site requires corrective action.

# REGULATED SUBSTANCES RELEASED, AND THREATS TO HUMAN HEALTH AND ENVIRONMENT POSED BY THE RELEASE:

This site has a known release of Benzo(a)pyrene in groundwater at levels exceeding the reportable quantity. No human exposure via drinking water is suspected from this release. The nearest drinking water well is between 0.5 and 1 miles from the area affected by the release.

This site has a known release of Benzo(a)pyrene in soil at levels exceeding the reportable quantity. This site has limited access. The nearest resident individual is less than 300 feet from the area affected by the release.

Substance Name	GW Soil	Substance Name	GW Soil
2,4-Dichlorophenoxyacetic acid, salts and esters	<b>✓</b>	2,4-Dimethylphenol	<b>✓</b>
2-Chlorophenol	<b>✓</b>	Acenaphthene	
Acenaphthylene	<b>✓</b>	Anthracene	
Benzene	<b>✓</b>	Benzo(a)anthracene	
Benzo(a)pyrene	<b>✓</b>	Benzo(b)fluoranthene	<b>✓</b>
Benzo(k)fluoranthene	<b>✓</b>	Chromium	<b>✓</b> □
Chrysene	<b>✓</b>	Dioxin	
Ethylbenzene	<b>✓</b>	Fluoranthene	<b>✓</b>
Fluorene	<b>✓</b>	Formaldehyde	<b>✓</b>
Heptachlorodibenzofurans.		Heptachlorodibenzo-p-dioxins	
Hexachlorodibenzofurans	<b>✓</b>	Hexachlorodibenzo-p-dioxins	
m-Cresol	<b>✓</b>	Naphthalene	<b>✓</b>
o-Cresol	<b>✓</b>	p-Cresol	<b>✓</b>
Pentachlorodibenzo-p-dioxins		Pentachlorophenol	<b>✓</b>
Phenanthrene	<b>✓</b>	Phenol	<b>✓</b>
Styrene	<b>✓</b>	Toluene	<b>✓</b>
Xylenes	<b>✓</b>		

SITE NAME: Mt Airy Wood Preserving Company

1036 Welcome Home Road LOCATION:

Mt Airy, Habersham County, GA 30563

Latitude 34 ° 31 ' 51 " N Longitude 83 ° 28 ' 18 " W

PARCEL NUMBER **ACREAGE** 134 051

**DATE LISTED** 

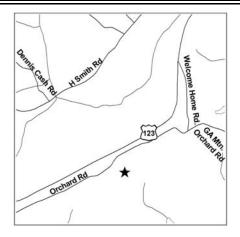
6/29/1994

LAST KNOWN PROPERTY OWNER:

Mt Airy Wood Preserving Company, Inc c/o Gregory B. Holcomb, Registered Agent 1036 Welcome Home Road

Mt. Airy, GA 30563

15.77



### STATUS OF CLEANUP ACTIVITIES:

Cleanup activities are being conducted for source materials, soil, and groundwater.

CLEANUP PRIORITY: The Director has designated this site as a Class IV

# GA EPD DIRECTOR'S DETERMINATION REGARDING CORRECTIVE ACTION:

The Director has determined that this site requires corrective action.

### REGULATED SUBSTANCES RELEASED, AND THREATS TO HUMAN HEALTH AND ENVIRONMENT POSED BY THE RELEASE:

This site has a known release of Xylene (total) in groundwater at levels exceeding the reportable quantity. No human exposure via drinking water is suspected from this release. The nearest drinking water well is less than 0.5 miles from the area affected by the release.

This site has a known release of Arsenic in soil at levels exceeding the reportable quantity. This site has unlimited access. The nearest resident individual is between 301 and 1000 feet from the area affected by the release.

Substance Name	GW Soil	Substance Name	GW Soil
Arsenic		Toluene	
Xylenes	<b>~</b>		

**SITE NAME:** Colonial Terminals, Plant #1

**LOCATION:** 101 N. Lathrop Ave.

Savannah, Chatham County, GA 31402

Latitude 32 ° 05 ' 43 " N Longitude 81 ° 06 ' 41 " W

ACREAGE PARCEL NUMBER

DATE LISTED

6/29/1994



1-0538-01-002

Colonial Oil Industries Inc.

PO Box 576

19.1

Savannah, Georgia 31402-0576



# STATUS OF CLEANUP ACTIVITIES:

Cleanup activities are being conducted for source materials, soil, and groundwater.

CLEANUP PRIORITY: The Director has designated this site as a Class IV

### GA EPD DIRECTOR'S DETERMINATION REGARDING CORRECTIVE ACTION:

The Director has determined that this site requires corrective action.

# REGULATED SUBSTANCES RELEASED, AND THREATS TO HUMAN HEALTH AND ENVIRONMENT POSED BY THE RELEASE:

This site has a known release of Vinyl Chloride in groundwater at levels exceeding the reportable quantity. No human exposure via drinking water is suspected from this release. The nearest drinking water well is greater than 3 miles from the area affected by the release.

Substance Name	GW	Soil	Substance Name	GW Soil
1,1,1-Trichloroethane	✓	<b>✓</b>	1,1,2-Trichloroethane	
1,1-Dichloroethane	✓	<b>✓</b>	1,1-Dichloroethene	
1,2-Dichloroethane	✓	<b>✓</b>	Acenaphthene	
Acenaphthylene	✓	<b>✓</b>	Antimony	
Benzene	✓		Benzo(a)pyrene	
Benzo(b)fluoranthene	✓	<b>✓</b>	Benzo(ghi)perylene	
Benzo(k)fluoranthene	✓	<b>✓</b>	Benzyl chloride	
Bromoform	✓		Chloroethane	
Chloroform	✓		Dichlorobromomethane	
Dichloromethane	✓	<b>✓</b>	Fluoranthene	
Fluorene	✓	<b>✓</b>	Naphthalene	
Pentachlorophenol	✓	<b>✓</b>	Pyrene	
Tetrachloroethene	✓	<b>✓</b>	Toluene	
trans-1,2-Dichloroethene	$\checkmark$	<b>✓</b>	Trichloroethene	
Vinyl chloride	$\checkmark$		Xylenes	

SITE NAME: General Electric Company LOCATION: 1935 Redmond Circle

Rome, Floyd County, GA 30165

Latitude 34 ° 16 ' 53 " N Longitude 85 ° 13 ' 24 " W

ACREAGE PARCEL NUMBER

243.22

DATE LISTED

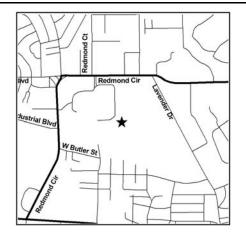
6/29/1994



H12Z 573

General Electric Company P.O. Box 4900

Scottsdale, AZ 85261-4900



EPD received notification of a release to the following property(s), and determined on the indicated date that the property should be sublisted as part of this site.

PARCEL NAME	ACREAGE	PARCEL NUMBER	DATE LISTED
2400 Redmond Circle	8.035	H13W 042	4/10/1997
2420 Redmond Circle	5.78	H13W 041	4/10/1997
Georgia Textile Corporation	0.85	H13W 040	4/10/1997
Former Gardner Wright Property	5.604	H13W 039	4/10/1997
Former Gardner Wright Property	3.214	H13W 038	4/10/1997
Georgia Textile Corporation	11.061	H13W 037	4/10/1997

### STATUS OF CLEANUP ACTIVITIES:

Cleanup activities are being conducted for source materials, soil, and groundwater.

CLEANUP PRIORITY: The Director has designated this site as a Class IV

### GA EPD DIRECTOR'S DETERMINATION REGARDING CORRECTIVE ACTION:

The Director has determined that this site requires corrective action.

# REGULATED SUBSTANCES RELEASED, AND THREATS TO HUMAN HEALTH AND ENVIRONMENT POSED BY THE RELEASE:

This site has a known release of PCBs in groundwater at levels exceeding the reportable quantity. No human exposure via drinking water is suspected from this release. The nearest drinking water well is between 0.5 and 1 miles from the area affected by the release.

This site has a known release of PCBs in soil at levels exceeding the reportable quantity. This site has unlimited access. The nearest resident individual is between 301 and 1000 feet from the area affected by the release.

Substance Name	GW Soil	Substance Name	GW Soil
1,1,1-Trichloroethane	<b>✓</b>	1,1-Dichloroethane	
1,1-Dichloroethene	<b>✓</b>	1,2,4-Trichlorobenzene	
1,2-Dichlorobenzene	<b>✓</b>	1,2-Dichloroethane	
Chloroethane	<b>✓</b>	m-Dichlorobenzene	
PCBs	<b>V</b>	p-Dichlorobenzene	
Tetrachloroethene	<b>✓</b>	Trichloroethene	
Vinyl chloride	<b>✓</b>		

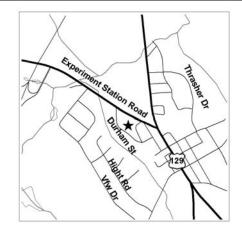
**SITE NAME:** American Linen Supply Company (former)

LOCATION: 1081 Experiment Station Road

Watkinsville, Oconee County, GA 30677

Latitude	33 ° 51 '	58 " N	Longitude	83 ° 24 '	50 " W

ACREAGE	PARCEL NUMBER	DATE LISTED
1.4	W03001B	6/29/1994
4.65	W03001	6/29/1994
0.83	W03001A	6/29/1994
8.13	W03001C	6/29/1994
3.9	W05041	6/29/1994
3.77	W03003	6/29/1994
1	W04002	6/29/1994
2.42	W04001	6/29/1994



#### LAST KNOWN PROPERTY OWNER:

AmeriPride Services, Inc. 650 Industrial Boulevard NE Minneapolis, MN 55413

### STATUS OF CLEANUP ACTIVITIES:

Cleanup activities are being conducted for source materials, soil, and groundwater.

CLEANUP PRIORITY: The Director has designated this site as a Class V

### GA EPD DIRECTOR'S DETERMINATION REGARDING CORRECTIVE ACTION:

The Director has determined that this site requires corrective action.

# REGULATED SUBSTANCES RELEASED, AND THREATS TO HUMAN HEALTH AND ENVIRONMENT POSED BY THE RELEASE:

This site has a known release of Tetrachloroethene in groundwater at levels exceeding the reportable quantity. No human exposure via drinking water is suspected from this release. The nearest drinking water well is less than 0.5 miles from the area affected by the release.

This site has a known release of Tetrachloroethene in soil at levels exceeding the reportable quantity. This site has unlimited access. The nearest resident individual is between 301 and 1000 feet from the area affected by the release.

Substance Name	GW Soil	Substance Name	GW Soil
1,1-Dichloroethene		Chlorobenzene	
Chloroform		Chromium	
Cis-1,2-Dichloroethene		Copper	
Tetrachloroethene		trans-1,2-Dichloroethene	
Trichloroethene		Vinyl chloride	
Zinc			

**SITE NAME:** Georgia Power - Athens Foundry Street Property

LOCATION: 775 E. Broad Street

Athens, Clarke County, GA 30601

Latitude 33 ° 57 ' 44 " N Longitude 83 ° 22 ' 20 " W

ACREAGE PARCEL NUMBER

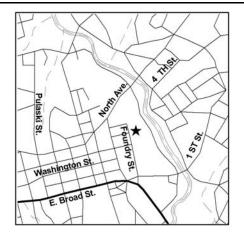
DATE LISTED

6.6 171B2A008

6/29/1994

### LAST KNOWN PROPERTY OWNER:

Unified Government of Athens Clarke County 301 College Ave Athens, GA 30601



### STATUS OF CLEANUP ACTIVITIES:

Hazardous Site Response Act cleanup levels have been met for source materials and soil. Cleanup activities are being conducted for groundwater.

CLEANUP PRIORITY: The Director has designated this site as a Class V

### GA EPD DIRECTOR'S DETERMINATION REGARDING CORRECTIVE ACTION:

The Director has determined that this site requires corrective action.

# REGULATED SUBSTANCES RELEASED, AND THREATS TO HUMAN HEALTH AND ENVIRONMENT POSED BY THE RELEASE:

This site has a known release of Cyanides (CN anion) in soil at levels exceeding the reportable quantity. This site has unlimited access. The nearest resident individual is less than 300 feet from the area affected by the release.

GW Soil	Substance Name	GW Soil
	Barium	
	Benzo(a)pyrene	
	Chromium	
<b>✓</b>	Fluoranthene	
	Naphthalene	
	Pyrene	
		Barium  Benzo(a)pyrene  Chromium  Fluoranthene  Naphthalene

**SITE NAME:** BASF Catalysts, LLC- Attapulgus Operations

LOCATION: 141 Engelhard Road

Attapulgus, Decatur County, GA 31715

Latitude 30 ° 44 ' 17 " N Longitude 84 ° 29 ' 23 " W

ACREAGE PARCEL NUMBER

DATE LISTED

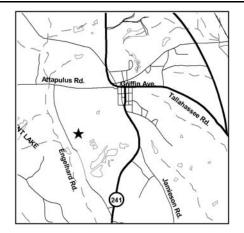
6/29/1994

LAST KNOWN PROPERTY OWNER:

201.63

01020-001-A00

BASF Catalysts, LLC 25 Middlesex-Essex Turnpike Iselin, NJ 08830-0770



# STATUS OF CLEANUP ACTIVITIES:

Cleanup activities are being conducted for source materials and groundwater.

CLEANUP PRIORITY: The Director has designated this site as a Class IV

### GA EPD DIRECTOR'S DETERMINATION REGARDING CORRECTIVE ACTION:

The Director has determined that this site requires corrective action.

# REGULATED SUBSTANCES RELEASED, AND THREATS TO HUMAN HEALTH AND ENVIRONMENT POSED BY THE RELEASE:

This site has a known release of Cadmium in groundwater at levels exceeding the reportable quantity. No human exposure via drinking water is suspected from this release. The nearest drinking water well is between 0.5 and 1 miles from the area affected by the release.

Substance Name	GW Soil	Substance Name	GW Soil
Arsenic	<b>✓</b> □	Barium	<b>✓</b>
Beryllium	<b>~</b>	Cadmium	<b>✓</b>
Chromium	<b>✓</b> □	Cobalt {reference only, not regulated substance}	
Lead	<b>✓</b> □	Mercury	
Nickel	<b>✓</b> □	Selenium	
Thallium	<b>✓</b> □	Zinc	

SITE NAME: Stevens Industries

**LOCATION:** 715 Martin Luther King Jr. Drive

Dawson, Terrell County, GA 39842

Latitude 31 ° 46 ' 44 " N Longitude 84 ° 27 ' 07 " W

ACREAGE PARCEL NUMBER

**DATE LISTED** 6/29/1994

9 30B 008 75.6 30B 007

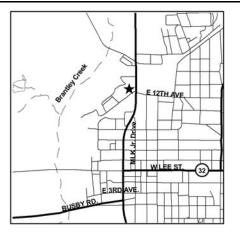
6/29/1994 6/29/1994

### LAST KNOWN PROPERTY OWNER:

Cargill, Inc 15407 McGinty Road West Wayzata, MN 55391

Golden Peanut Company, LLC 100 North Point Center East, Suite 400

Alpharetta, GA 30022-8262



### STATUS OF CLEANUP ACTIVITIES:

Cleanup activities are being conducted for source materials, soil, and groundwater.

CLEANUP PRIORITY: The Director has designated this site as a Class I

### GA EPD DIRECTOR'S DETERMINATION REGARDING CORRECTIVE ACTION:

The Director has determined that this site requires corrective action.

# REGULATED SUBSTANCES RELEASED, AND THREATS TO HUMAN HEALTH AND ENVIRONMENT POSED BY THE RELEASE:

This site has a known release of Lindane in groundwater at levels exceeding the reportable quantity. No human exposure via drinking water is suspected from this release. The nearest drinking water well is between 0.5 and 1 miles from the area affected by the release.

This site has a known release of Lindane in soil at levels exceeding the reportable quantity. This site has unlimited access. The nearest resident individual is less than 300 feet from the area affected by the release.

Substance Name	GW Soil	Substance Name	GW Soil
1,2-Dichloroethane	<b>✓</b>	Aldrin	
Benzene		beta-Benzenehexachloride	
Carbon tetrachloride	<b>✓</b>	Chlordane	
Chloroform		DDD	
DDE		DDT	
delta-Benzenehexachloride		Dieldrin	
Endosulfan (alpha)		Endrin	
Heptachlor		Heptachlor epoxide	
Lindane	<b>✓ ✓</b>	Tetrachloroethene	<b>V</b>
Toxaphene	<b>✓ ✓</b>		

SITE NAME: Marzone/Chevron - NPL Site OU1

900 E Golden Road LOCATION:

Tifton, Tift County, GA 31794

Latitude 31° 25′ 49 " N Longitude 83 ° 30 ' 09 " W

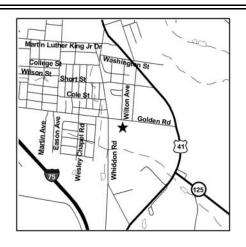
PARCEL NUMBER **ACREAGE** 

**DATE LISTED** T061-013 1.68 6/29/1994 T061 014 4.16 6/29/1994



Charline S. McElroy 211 West Ward St. Douglas, GA 31533 Harper Enterprises, Inc. P.O. Box 264

Tifton, GA 31793



### STATUS OF CLEANUP ACTIVITIES:

Cleanup activities are being conducted for source materials, soil, and groundwater.

CLEANUP PRIORITY: The Director has designated this site as a Class IV

### GA EPD DIRECTOR'S DETERMINATION REGARDING CORRECTIVE ACTION:

The Director has determined that this site requires corrective action.

### REGULATED SUBSTANCES RELEASED, AND THREATS TO HUMAN HEALTH AND ENVIRONMENT POSED BY THE RELEASE:

This site has a known release of Toxaphene in groundwater at levels exceeding the reportable quantity. No human exposure via drinking water is suspected from this release. The nearest drinking water well is less than 0.5 miles from the area affected by the release.

Substance Name	GW Soil	Substance Name	GW Soil
Acetone	<b>✓</b> ✓	alpha-Benzenehexachloride	
Arsenic	<b>✓</b>	beta-Benzenehexachloride	
Chlordane	<b>✓</b>	Chromium	
DDD	<b>✓</b> ✓	DDE	<b>✓ ✓</b>
DDT	<b>✓</b>	delta-Benzenehexachloride	
Dichloromethane	<b>✓</b>	Endosulfan-II	
Endrin	<b>✓</b>	Endrin aldehyde	
Ethylbenzene	<b>✓</b>	Heptachlor	
Heptachlor epoxide	<b>✓</b>	Lead	
Lindane		Malathion	
Methoxychlor	<b>✓</b>	Methyl ethyl ketone	
Methyl parathion	<b>✓</b>	Parathion	
PCBs	<b>✓</b>	Toluene	
Toxaphene	<b>✓</b>	Xylenes	
Zinc	<b>✓</b>		

**SITE NAME:** General Tire - Aldora Plant

LOCATION: 160 Aldora Street

Barnesville, Lamar County, GA 30204

Latitude 33 ° 03 ' 11 " N Longitude 84 ° 10 ' 37 " W

ACREAGE PARCEL NUMBER

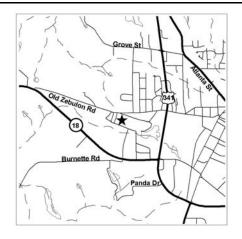
**DATE LISTED**6/29/1994
6/29/1994

5.68 B10-021 79.13 036-002

# LAST KNOWN PROPERTY OWNER:

Continental Tire North America LLC P.O. Box 5000

Ft. Mill, SC 29716-5000



### STATUS OF CLEANUP ACTIVITIES:

Cleanup activities are being conducted for source materials, soil, and groundwater.

CLEANUP PRIORITY: The Director has designated this site as a Class IV

# GA EPD DIRECTOR'S DETERMINATION REGARDING CORRECTIVE ACTION:

The Director has determined that this site requires corrective action.

# REGULATED SUBSTANCES RELEASED, AND THREATS TO HUMAN HEALTH AND ENVIRONMENT POSED BY THE RELEASE:

This site has a known release of Carbon disulfide in groundwater at levels exceeding the reportable quantity. No human exposure via drinking water is suspected from this release. The nearest drinking water well is between 0.5 and 1 miles from the area affected by the release.

This site has a known release of Carbon disulfide in soil at levels exceeding the reportable quantity. This site has limited access. The nearest resident individual is less than 300 feet from the area affected by the release.

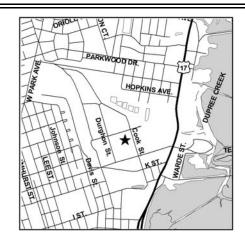
Substance Name	GW Soil	Substance Name	GW Soil
1,1-Dichloroethane	<b>✓</b> ✓	Carbon disulfide	<b>V V</b>
Chloroform	<b>✓ ✓</b>	Dichloromethane	<b>✓ ✓</b>
Tetrachloroethene	<b>✓ ✓</b>		

SITE NAME: Hercules LOCATION: 2801 Cook St

Brunswick, Glynn County, GA 31520

Latitude 31 ° 09 ' 55 " N Longitude 81 ° 28 ' 43 " W

ACREAGE	PARCEL NUMBER	DATE LISTED
5.56	01-05011	6/29/1994
152	01-03935	6/29/1994
26.39	01-03941	6/29/1994
16.37	01-03327	6/29/1994
120.05	01-06942	6/29/1994



# LAST KNOWN PROPERTY OWNER:

DRT America, Inc.

400 Governor Treutlen Drive

Rincon, GA 31326

Hercules, LLC

500 Hercules Road

Wilmington, DE 19808

### STATUS OF CLEANUP ACTIVITIES:

Cleanup activities are being conducted for source materials, soil, and groundwater.

**CLEANUP PRIORITY:** The Director has designated this site as a Class IV

# GA EPD DIRECTOR'S DETERMINATION REGARDING CORRECTIVE ACTION:

The Director has determined that this site requires corrective action.

# REGULATED SUBSTANCES RELEASED, AND THREATS TO HUMAN HEALTH AND ENVIRONMENT POSED BY THE RELEASE:

This site has a known release of Chromium in groundwater at levels exceeding the reportable quantity. No human exposure via drinking water is suspected from this release. The nearest drinking water well is less than 0.5 miles from the area affected by the release.

This site has a known release of Chromium in soil at levels exceeding the reportable quantity. This site has limited access. The nearest resident individual is less than 300 feet from the area affected by the release.

Substance Name	GW	Soil	Substance Name	GW Soil
1,1,2,2-Tetrachloroethane	<b>✓</b>		1,1,2-Trichloroethane	<b>✓</b>
1,1-Dichloroethane	✓		1,1-Dichloroethene	<b>✓</b> □
1,2-Dichlorobenzene	✓		1,2-Dichloroethane	<b>✓</b> □
1,2-Dichloropropane	✓		Acetone	<b>✓</b> □
Arsenic	✓	<b>✓</b>	Barium	<b>✓</b>
Benzene	✓	<b>✓</b>	Benzenehexachloride	
Carbon disulfide	✓		Carbon tetrachloride	<b>✓</b>
Chlorobenzene	✓	<b>✓</b>	Chloroform	
Chromium	✓	✓	Dichlorodifluoromethane	
Dichloromethane	✓		Diethyl phthalate	<b>✓</b>
Ethylbenzene	✓		m-Cresol	
Methyl ethyl ketone	✓		p-Dichlorobenzene	
Phenol	✓	✓	Styrene	
Tetrachloroethene	✓		Toluene	
Toxaphene	✓	<b>✓</b>	Xylenes	

# GEORGIA ENVIRONMENTAL PROTECTION DIVISION HAZARDOUS SITE INVENTORY

Site Number 10058

-		
	7:	
	ZINC	
L		

SITE NAME: Firestone Tire & Rubber Co. (Albany Plant)-NPL Site

LOCATION: 3300 Sylvester Road

Albany, Dougherty County, GA 31705

Latitude 31 ° 34 ' 06 " N Longitude 84 ° 03 ' 22 " W

ACREAGE PARCEL NUMBER

324.66

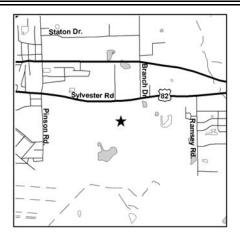
00140/00001/006

DATE LISTED

6/29/1994

LAST KNOWN PROPERTY OWNER:

COOP (GA) LLC 600 Fifth Avenue, 9th Floor New York, NY 10020



# STATUS OF CLEANUP ACTIVITIES:

Cleanup activities are being conducted for source materials, soil, and groundwater.

CLEANUP PRIORITY: The Director has designated this site as a Class IV

# GA EPD DIRECTOR'S DETERMINATION REGARDING CORRECTIVE ACTION:

The Director has determined that this site requires corrective action.

# REGULATED SUBSTANCES RELEASED, AND THREATS TO HUMAN HEALTH AND ENVIRONMENT POSED BY THE RELEASE:

This site has a known release of Benzene in groundwater at levels exceeding the reportable quantity. No human exposure via drinking water is suspected from this release. The nearest drinking water well is less than 0.5 miles from the area affected by the release.

Substance Name	GW Soil	Substance Name	GW Soil
1,1,1-Trichloroethane	<b>✓</b>	1,1-Dichloroethene	<b>~</b>
Benzene		PCBs	

SITE NAME: Southwire - Copper Division 372 Central High Road LOCATION:

Carrollton, Carroll County, GA 30117

Latitude 33 ° 33 ' 21 " N Longitude 85 ° 03 ' 37 " W

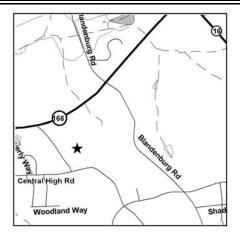
**ACREAGE** PARCEL NUMBER **DATE LISTED** 

6/29/1994

110-0007 LAST KNOWN PROPERTY OWNER:

> Southwire Company 1 Southwire Drive Carrollton, GA 30119

51.15



# STATUS OF CLEANUP ACTIVITIES:

Cleanup activities are being conducted for source materials, soil, and groundwater.

CLEANUP PRIORITY: The Director has designated this site as a Class IV

# GA EPD DIRECTOR'S DETERMINATION REGARDING CORRECTIVE ACTION:

The Director has determined that this site requires corrective action.

# REGULATED SUBSTANCES RELEASED, AND THREATS TO HUMAN HEALTH AND ENVIRONMENT POSED BY THE RELEASE:

This site has a known release of Cadmium in groundwater at levels exceeding the reportable quantity. No human exposure via drinking water is suspected from this release. The nearest drinking water well is between 0.5 and 1 miles from the area affected by the release.

Substance Name	GW Soil	Substance Name	GW Soil
Arsenic	<b>V</b>	Barium	<b>V</b>
Cadmium	<b>✓</b>	Chromium	<b>~</b>
Copper	<b>✓</b>	Lead	<b>~</b>
Mercury	<b>✓</b>	Nickel	<b>✓</b>
Zinc	<b>✓</b>		

SITE NAME: Southwire - Wire & Cable Division

**LOCATION:** 1 Southwire Drive

Carrollton, Carroll County, GA 30119

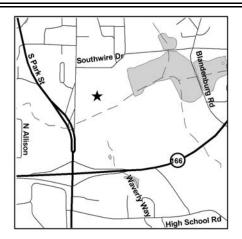
Latitude 33 ° 33 ' 31 " N Longitude 85 ° 04 ' 03 " W

ACREAGE PARCEL NUMBER DATE LISTED

118.16 C06 0100002 6/29/1994

# LAST KNOWN PROPERTY OWNER:

Southwire Company 1 Southwire Drive Carrollton, GA 30119



# STATUS OF CLEANUP ACTIVITIES:

Cleanup activities are being conducted for source materials, soil, and groundwater.

CLEANUP PRIORITY: The Director has designated this site as a Class IV

# GA EPD DIRECTOR'S DETERMINATION REGARDING CORRECTIVE ACTION:

The Director has determined that this site requires corrective action.

# REGULATED SUBSTANCES RELEASED, AND THREATS TO HUMAN HEALTH AND ENVIRONMENT POSED BY THE RELEASE:

This site has a suspected release of Lead in groundwater at levels exceeding the reportable quantity. No human exposure via drinking water is suspected from this release. The nearest drinking water well is less than 0.5 miles from the area affected by the release.

Substance Name	GW Soil	Substance Name	GW Soil
Copper	<b>~</b>	Dichloromethane	
Lead	<b>✓</b>	Nickel	

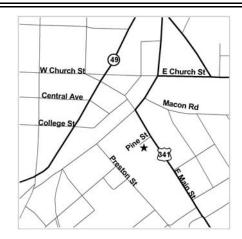
SITE NAME: Woolfolk Chemical Works - NPL Site

Intersection of Preston & Pine LOCATION:

Fort Valley, Peach County, GA 31030

Latitude 32 ° 33 ' 03 " N	Longitude 83 <sup>o</sup> 53 ' 04 " W
PARCEL NUMBER	DATE LISTED
Map F5F, Parcel 228	6/29/1994
Map F5F, Parcel 230	6/29/1994
Map F5F, Parcel 231	6/29/1994

0.66 0.22 0.16 0.18 Map F5F, Parcel 68 6/29/1994 Map F5F, Parcel 67 6/29/1994 4.9 Map F5F, Parcel 69 1.15 6/29/1994 Map F5F, Parcel 62 0.26 6/29/1994 Map F5F, Parcel 61 3.22 6/29/1994 Map F5F, Parcel 63 6/29/1994 1.55 0.73 Map F5F, Parcel 65 6/29/1994 Map F5F, Parcel 64 1.27 6/29/1994



### LAST KNOWN PROPERTY OWNER:

Canadyne-Georgia Corporation

Map F5D, Parcel 128

2400 Ellis Road

1.14

**ACREAGE** 

Durham, NC 27703-5543

Security Chemical Company

310 US Highway 341

Fort Valley, GA 31030

Allen Insurance and Realty

6/29/1994

P.O. Box 1439

Fort Valley, GA 30130

Woolfolk Chemical Works c/o Reichold

Chemicals

P.O. Box 13582 Atlanta, GA 30302

# STATUS OF CLEANUP ACTIVITIES:

Cleanup activities are being conducted for source materials, soil, and groundwater.

CLEANUP PRIORITY: The Director has designated this site as a Class IV

### GA EPD DIRECTOR'S DETERMINATION REGARDING CORRECTIVE ACTION:

The Director has determined that this site requires corrective action.

# REGULATED SUBSTANCES RELEASED, AND THREATS TO HUMAN HEALTH AND ENVIRONMENT POSED BY THE RELEASE:

This site has a known release of Arsenic in groundwater at levels exceeding the reportable quantity. No human exposure via drinking water is suspected from this release. The nearest drinking water well is between 1 and 2 miles from the area affected by the release.

This site has a known release of Arsenic in soil at levels exceeding the reportable quantity. This site has limited access. The nearest resident individual is less than 300 feet from the area affected by the release.

Substance Name	GW Soil	Substance Name	GW Soil
1,2-Dichloroethane	<b>~</b>	1,2-Dichloropropane	<b>✓</b>
Acetone		alpha-Benzenehexachloride	<b>✓</b>
Antimony		Arsenic	<b>✓</b>

# GEORGIA ENVIRONMENTAL PROTECTION DIVISION HAZARDOUS SITE INVENTORY

Site Number 10062

Benzenehexachloride		Benzo(a)pyrene	
Benzoic acid		beta-Benzenehexachloride	
bis(2-Ethylhexyl) phthalate		Cadmium	
Carbon disulfide		Chlordane	
Chloroform		Chromium	
Cis-1,2-Dichloroethene		DDD	
DDT		delta-Benzenehexachloride	
Dibutyl phthalate		Dieldrin	
Di-n-octyl phthalate		Dioxin	
Hexachlorobenzene		Lead	
Lindane	<b>✓</b>	Tetrachloroethene	
Toxaphene			

014/ 0-11

SITE NAME: Rockbridge Square Shopping Center

LOCATION: 1227 Rockbridge Road

Stone Mountain, Gwinnett County, GA 30087

Latitude 33 ° 50 ' 29 " N Longitude 84 ° 07 ' 57 " W

ACREAGE PARCEL NUMBER

8.89

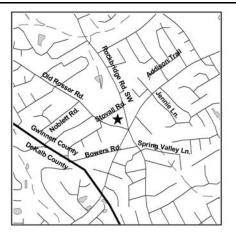
DATE LISTED

6/29/1994

# LAST KNOWN PROPERTY OWNER:

6078 047

SCI Rockbridge Fund 1, LLC 3801 W. Germantown Pike, Suite 203 Collegeville, PA 19462



# STATUS OF CLEANUP ACTIVITIES:

Hazardous Site Response Act cleanup levels have been met for source materials and soil. Cleanup activities are being conducted for groundwater.

CLEANUP PRIORITY: The Director has designated this site as a Class I

# GA EPD DIRECTOR'S DETERMINATION REGARDING CORRECTIVE ACTION:

The Director has determined that this site requires corrective action.

# REGULATED SUBSTANCES RELEASED, AND THREATS TO HUMAN HEALTH AND ENVIRONMENT POSED BY THE RELEASE:

This site has a known release of Tetrachloroethene in soil at levels exceeding the reportable quantity. This site has unlimited access. The nearest resident individual is less than 300 feet from the area affected by the release.

CW Call

Substance Name	GW SOII	Substance Name	GW Soil
1,1-Dichloroethane	<b>✓</b>	Chloroform	
Cis-1,2-Dichloroethene		Dichloromethane	
Methyl chloride		Methyl ethyl ketone	
Tetrachloroethene	<b>✓</b>	trans-1,2-Dichloroethene	
Trichloroethene	<b>✓</b>	Vinyl chloride	
	·	<u> </u>	

SITE NAME: Merck & Company

LOCATION: 3517 Radium Springs Road

00181 / 00001 / 007

Albany, Dougherty County, GA 31705

Latitude 31 ° 29 ' 50 " N Longitude 84 ° 07 ' 57 " W

ACREAGE PARCEL NUMBER

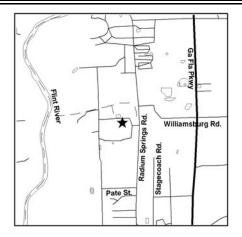
974.2

DATE LISTED

6/29/1994

LAST KNOWN PROPERTY OWNER:

Merck Sharpe & Dohme Corp. One Merck Drive; Box 100 Whitehouse Station, NJ 08889



# STATUS OF CLEANUP ACTIVITIES:

Cleanup activities are being conducted for source materials, soil, and groundwater.

CLEANUP PRIORITY: The Director has designated this site as a Class IV

# GA EPD DIRECTOR'S DETERMINATION REGARDING CORRECTIVE ACTION:

The Director has determined that this site requires corrective action.

# REGULATED SUBSTANCES RELEASED, AND THREATS TO HUMAN HEALTH AND ENVIRONMENT POSED BY THE RELEASE:

This site has a known release of Dichloromethane in groundwater at levels exceeding the reportable quantity. No human exposure via drinking water is suspected from this release. The nearest drinking water well is less than 0.5 miles from the area affected by the release.

Substance Name	GW Soil	Substance Name	GW Soil
1,1-Dichloroethene	<b>~</b>	Acetone	
Beryllium		Dichloromethane	
Toluene	<b>✓ ✓</b>		

SITE NAME: Rummel Fibre Company LOCATION: 607 Turner Chapel Road

Rome, Floyd County, GA 30161

Latitude 34 ° 14 ' 35 " N Longitude 85 ° 08 ' 00 " W

 ACREAGE
 PARCEL NUMBER
 DATE LISTED

 16.32
 K14 X 150
 6/29/1994

 1.58
 K14 X 151
 6/29/1994

 10.49
 K14 Y 013
 6/29/1994

# Maplewood Sq Valley Brook Dr Oakfield Dr Se Riverside Dr Se

# LAST KNOWN PROPERTY OWNER:

Walter F. Rummel P. O. Box 5081 Rome, GA 30161

INOHGA, LLC

1650 Des Peres Rd, Suite 303

Saint Louis, MO 63131

**RUMMEL** 

697 Rahway Ave

Union, NJ 07083

### STATUS OF CLEANUP ACTIVITIES:

Hazardous Site Response Act cleanup levels have been met for source materials and soil. Cleanup activities are being conducted for groundwater.

CLEANUP PRIORITY: The Director has designated this site as a Class V

# GA EPD DIRECTOR'S DETERMINATION REGARDING CORRECTIVE ACTION:

The Director has determined that this site requires corrective action.

# REGULATED SUBSTANCES RELEASED, AND THREATS TO HUMAN HEALTH AND ENVIRONMENT POSED BY THE RELEASE:

This site has a known release of Trichloroethene in groundwater at levels exceeding the reportable quantity. This release has resulted in known human exposure greater than or equal to the MCL for Trichloroethene.

Substance Name	GW Soil	Substance Name	GW Soil
1,1,1-Trichloroethane	<u> </u>	1,1,2-Trichloroethane	<u> </u>
• •	= =	• •	= =
1,1-Dichloroethane		1,1-Dichloroethene	<u> </u>
Acetone		Arsenic	
Cis-1,2-Dichloroethene	<b>✓</b>	Copper	<b>✓</b> ✓
Cyanides (soluble salts and complexes) n.o.s.		Ethylbenzene	
Tetrachloroethene	<b>✓</b>	Toluene	<b>✓</b>
trans-1,2-Dichloroethene	<b>✓</b>	Trichloroethene	<b>✓</b>
Vinyl chloride	<b>✓</b>	Xylenes	<b>✓</b>

**SITE NAME:** Pelham Phosphate Company

LOCATION: West Railroad St.

Pelham, Mitchell County, GA 31779

Latitude 31 ° 08 ' 28 " N Longitude 84 ° 09 ' 17 " W

ACREAGE PARCEL NUMBER

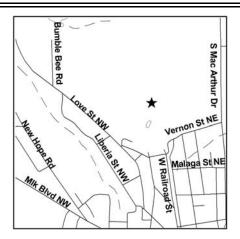
DATE LISTED

63.23 01010-014-000

6/29/1994

# LAST KNOWN PROPERTY OWNER:

Pelham Phosphate Company, c/o Jerry Stoller 8582 Caty Freeway, Suite 200 Houston, TX 77024



# STATUS OF CLEANUP ACTIVITIES:

Cleanup activities are being conducted for source materials, soil, and groundwater.

CLEANUP PRIORITY: The Director has designated this site as a Class I

# GA EPD DIRECTOR'S DETERMINATION REGARDING CORRECTIVE ACTION:

The Director has determined that this site requires corrective action.

# REGULATED SUBSTANCES RELEASED, AND THREATS TO HUMAN HEALTH AND ENVIRONMENT POSED BY THE RELEASE:

This site has a release of Lead that exceeds a reportable quantity because it has the potential to contaminate groundwater. The nearest drinking water well is less than 0.5 miles from the area affected by the release.

This site has a known release of Lead in soil at levels exceeding the reportable quantity. This site has unlimited access. The nearest resident individual is between 301 and 1000 feet from the area affected by the release.

Substance Name	GW Soil	Substance Name	GW Soil
Arsenic		Barium	
Cadmium		Chromium	
Lead		Silver	
Zinc			

SITE NAME: Georgia Ports Authority - Bainbridge Terminal

LOCATION: 1321 Spring Creek Road

Bainbridge, Decatur County, GA 31717

Latitude  $30^{\circ} 53' 56" N$  Longitude  $84^{\circ} 36' 27" W$ 

**DATE LISTED** 

ACREAGE PARCEL NUMBER

13.75 B0420-021-A00 6/29/1994 20.5 B0420-020-000 6/29/1994

# LAST KNOWN PROPERTY OWNER:

Georgia Ports Authority P.O. Box 2406 Savannah, GA 31402



### STATUS OF CLEANUP ACTIVITIES:

Cleanup activities are being conducted for source materials, soil, and groundwater.

CLEANUP PRIORITY: The Director has designated this site as a Class V

# GA EPD DIRECTOR'S DETERMINATION REGARDING CORRECTIVE ACTION:

The Director has determined that this site requires corrective action.

# REGULATED SUBSTANCES RELEASED, AND THREATS TO HUMAN HEALTH AND ENVIRONMENT POSED BY THE RELEASE:

This site has a known release of Lead in groundwater at levels exceeding the reportable quantity. No human exposure via drinking water is suspected from this release. The nearest drinking water well is between 0.5 and 1 miles from the area affected by the release.

This site has a known release of Lindane in soil at levels exceeding the reportable quantity. This site has limited access. The nearest resident individual is between 301 and 1000 feet from the area affected by the release.

Substance Name	GW Soil	Substance Name	GW Soil
alpha-Benzenehexachloride	<b>~</b>	beta-Benzenehexachloride	<b>V V</b>
delta-Benzenehexachloride	<b>✓</b>	Lead	
Lindane	<b>✓</b>		

**SITE NAME:** General Electric - Apparatus Service Center

**LOCATION:** 5035 Peachtree Industrial Blvd.

18 278 14 001

Chamblee, Dekalb County, GA 30341

Latitude 33 ° 53 ' 10 " N Longitude 84 ° 18 ' 53 " W

ACREAGE PARCEL NUMBER

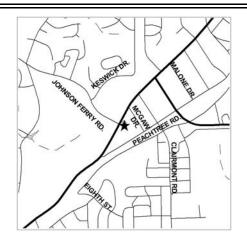
5.32

DATE LISTED

6/29/1994



General Electric Company One River Road, Bldg 6, Rm 211 Schenectady, NY 12345



EPD received notification of a release to the following property(s), and determined on the indicated date that the property should be sublisted as part of this site.

PARCEL NAME	ACREAGE	PARCEL NUMBER	DATE LISTED
5105 Peachtree Industrial Blvd. (Salt Lick Ptnrs)	1.6	18-300-09-005, 006	3/24/2006
Walmart (Chamblee Retail Investment, LLC)	1.93	18-300-03-001	10/15/2004
Peachtree McGaw LLC c/o Mr. Michael Perkins (GPC)	2.03	18-300-09-002	3/29/2004

# STATUS OF CLEANUP ACTIVITIES:

Cleanup activities are being conducted for source materials, soil, and groundwater.

**CLEANUP PRIORITY:** The Director has designated this site as a Class I

# GA EPD DIRECTOR'S DETERMINATION REGARDING CORRECTIVE ACTION:

The Director has determined that this site requires corrective action.

# REGULATED SUBSTANCES RELEASED, AND THREATS TO HUMAN HEALTH AND ENVIRONMENT POSED BY THE RELEASE:

This site has a known release of PCBs in soil at levels exceeding the reportable quantity. This site has limited access. The nearest resident individual is less than 300 feet from the area affected by the release.

Substance Name	GW	Soil	Substance Name	GW Soil
1,1,1-Trichloroethane	✓	<b>✓</b>	1,1,2-Trichloroethane	
1,1-Dichloroethane	<b>✓</b>	✓	1,1-Dichloroethene	
1,2,4-Trichlorobenzene	✓		1,2-Dichloroethane	
Acetone	✓		Benzene	
Chlorobenzene	✓	✓	Chloroethane	
Cis-1,2-Dichloroethene	✓	✓	Dichlorobenzene, N.O.S.	
Dichloromethane	✓		Ethylbenzene	
m-Dichlorobenzene		<b>✓</b>	Methyl ethyl ketone	
Methyl isobutyl ketone	✓		Naphthalene	
PCBs	✓	✓	p-Dichlorobenzene	
Tetrachloroethene	✓	<b>✓</b>	Toluene	
Trichloroethene	✓	<b>✓</b>	Vinyl chloride	
Xylenes	✓	✓		

SITE NAME: Dunlop Slazenger Corp LOCATION: 2101 Royston Hwy

Hartwell, Hart County, GA 30643

Latitude 34° 20' 02" N Longitude 82° 58' 01" W

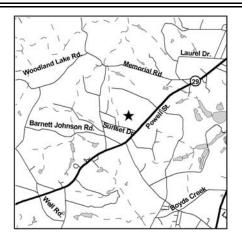
ACREAGE PARCEL NUMBER

DATE LISTED

69.9 C58 004 6/29/1994

# LAST KNOWN PROPERTY OWNER:

GPI Interim, Inc. c/o INVENSYS,Inc. P O BOX 239
New York, NY 10003



# STATUS OF CLEANUP ACTIVITIES:

Cleanup activities are being conducted for source materials, soil, and groundwater.

CLEANUP PRIORITY: The Director has designated this site as a Class V

# GA EPD DIRECTOR'S DETERMINATION REGARDING CORRECTIVE ACTION:

The Director has determined that this site requires corrective action.

# REGULATED SUBSTANCES RELEASED, AND THREATS TO HUMAN HEALTH AND ENVIRONMENT POSED BY THE RELEASE:

This site has a known release of 1,1,1-Trichloroethane in groundwater at levels exceeding the reportable quantity. No human exposure via drinking water is suspected from this release. The nearest drinking water well is less than 0.5 miles from the area affected by the release.

This site has a known release of 1,1,1-Trichloroethane in soil at levels exceeding the reportable quantity. This site has unlimited access. The nearest resident individual is between 301 and 1000 feet from the area affected by the release.

Substance Name	GW Soil	Substance Name	GW Soil
1,1,1-Trichloroethane	<b>V</b>	1,1-Dichloroethane	<b>✓</b> □
1,1-Dichloroethene	<b>✓ ✓</b>	Acetone	<b>✓ ✓</b>
Carbon disulfide		Chloroform	
Ethylbenzene		Tetrachloroethene	
Toluene	<b>✓</b>	Xylenes	

**SITE NAME:** 1610 Southland Circle (fka "Indcon")

17 0192-LL-051-6

**LOCATION:** 1610 Southland Circle

Atlanta, Fulton County, GA 30328

Latitude 33 ° 48 ' 06 " N Longitude 84 ° 26 ' 00 " W

ACREAGE PARCEL NUMBER

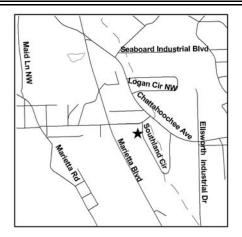
DATE LISTED

6/29/1994



GTG Properties LLC 1610 Southland Circle Atlanta, GA 30328

1.4



# STATUS OF CLEANUP ACTIVITIES:

Cleanup activities are being conducted for source materials, soil, and groundwater.

CLEANUP PRIORITY: The Director has designated this site as a Class I

# GA EPD DIRECTOR'S DETERMINATION REGARDING CORRECTIVE ACTION:

The Director has determined that this site requires corrective action.

# REGULATED SUBSTANCES RELEASED, AND THREATS TO HUMAN HEALTH AND ENVIRONMENT POSED BY THE RELEASE:

This site has a known release of PCBs in soil at levels exceeding the reportable quantity. This site has limited access. The nearest resident individual is less than 300 feet from the area affected by the release.

Substance Name	GW Soil	Substance Name	GW Soil
1,1-Dichloroethane	<b>✓</b>	1,2,4-Trichlorobenzene	<b>✓ ✓</b>
1,2-Dichlorobenzene	<b>✓</b>	1,2-Dichloroethane	
Acetone	<b>✓</b>	Carbon disulfide	
Chloroethane		Chloroform	
Cis-1,2-Dichloroethene	<b>✓</b>	Cumene	
Dibromochloromethane		Dichloroethylene, N.O.S.	
Ethylbenzene		Fluorene	
Naphthalene		PCBs	<b>✓</b>
Phenanthrene		Pyrene	
Tetrachloroethene		Toluene	
Trichloroethene	<b>✓ ✓</b>	Trichlorofluoromethane	
Vinyl chloride		Xylenes	

SITE NAME: Univar USA Inc. LOCATION: 2145 Skyland Court

Norcross, Gwinnett County, GA 30071-2960

Latitude 33 ° 54 ' 46 " N Longitude 84 ° 13 ' 51 " W

ACREAGE PARCEL NUMBER

6.63

1.67

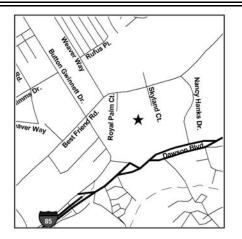
**DATE LISTED**6/29/1994
6/29/1994



R 6222 010

R 6221 023

Univar USA Inc W205 N6849 Woodward Ct. Menomonee Falls, WI 53051



# STATUS OF CLEANUP ACTIVITIES:

Cleanup activities are being conducted for source materials, soil, and groundwater.

CLEANUP PRIORITY: The Director has designated this site as a Class II

# GA EPD DIRECTOR'S DETERMINATION REGARDING CORRECTIVE ACTION:

Pending

# REGULATED SUBSTANCES RELEASED, AND THREATS TO HUMAN HEALTH AND ENVIRONMENT POSED BY THE RELEASE:

This site has a known release of Vinyl chloride in groundwater at levels exceeding the reportable quantity. No human exposure via drinking water is suspected from this release. The nearest drinking water well is between 0.5 and 1 miles from the area affected by the release.

GW Soil	Substance Name	GW Soil
<b>~</b>	1,1-Dichloroethane	
<b>~</b>	Benzene	
	Ethylbenzene	
<b>~</b>	Toluene	
<b>~</b>	Vinyl chloride	
<b>✓</b>		
		1,1-Dichloroethane  1,1-Dichloroethane  1,1-Dichloroethane  1,1-Dichloroethane  Ethylbenzene  Toluene  Vinyl chloride

SITE NAME: Southern Wood Piedmont - Augusta

LOCATION: 1650 Nixon Road

Augusta, Richmond County, GA 30906

Latitude 33 ° 25 ' 32 " N Longitude 81 ° 59 ' 59 " W

ACREAGE PARCEL NUMBER

78.48

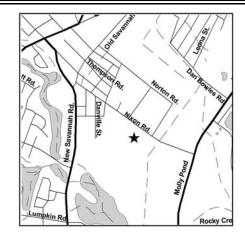
DATE LISTED

6/29/1994



Southern Wood Piedmont Company 1301 Riverplace Blvd., Suite 2300 Jacksonville, FL 32207

099-0-054-00-0



# STATUS OF CLEANUP ACTIVITIES:

Cleanup activities are being conducted for source materials, soil, and groundwater.

CLEANUP PRIORITY: The Director has designated this site as a Class IV

# GA EPD DIRECTOR'S DETERMINATION REGARDING CORRECTIVE ACTION:

The Director has determined that this site requires corrective action.

# REGULATED SUBSTANCES RELEASED, AND THREATS TO HUMAN HEALTH AND ENVIRONMENT POSED BY THE RELEASE:

This site has a known release of Benzo(a)pyrene in soil at levels exceeding the reportable quantity. This site has limited access. The nearest resident individual is less than 300 feet from the area affected by the release.

Substance Name	GW Soil	Substance Name	GW Soil
Acenaphthene		Anthracene	<b>V</b>
Arsenic	<b>✓ ✓</b>	Barium	<b>V</b>
Benzene	<b>~</b>	Benzo(a)anthracene	
Benzo(a)pyrene		Benzo(b)fluoranthene	
Chromium	<b>✓</b> □	Ethylbenzene	<b>~</b>
Fluoranthene	<b>✓ ✓</b>	Fluorene	
Lead	<b>✓</b>	Mercury	
Naphthalene	<b>✓ ✓</b>	Nickel	
Pentachlorophenol		Phenol	
Pyrene		Styrene	
Toluene	<b>✓</b>	Xylenes	
Zinc			

SITE NAME: Southern Wood Piedmont - East Point

**LOCATION:** 1745 Connally Drive

East Point, Fulton County, GA 30344

Latitude 33 ° 41 ' 24 " N Longitude 84 ° 26 ' 41 " W

ACREAGE PARCEL NUMBER

38.4

DATE LISTED

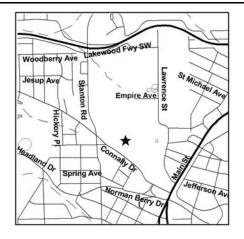
6/29/1994



Southern Wood Piedmont Company P.O. Box 5447

14-0155-LL-033-6

Spartanburg, SC 29304



# STATUS OF CLEANUP ACTIVITIES:

Cleanup activities are being conducted for source materials, soil, and groundwater.

CLEANUP PRIORITY: The Director has designated this site as a Class IV

# GA EPD DIRECTOR'S DETERMINATION REGARDING CORRECTIVE ACTION:

The Director has determined that this site requires corrective action.

# REGULATED SUBSTANCES RELEASED, AND THREATS TO HUMAN HEALTH AND ENVIRONMENT POSED BY THE RELEASE:

This site has a known release of Benzo(a)pyrene in soil at levels exceeding the reportable quantity. This site has limited access. The nearest resident individual is less than 300 feet from the area affected by the release.

Substance Name	GW Soil	Substance Name	GW Soil
2,4-Dimethylphenol	<b>✓</b> □	Acenaphthene	
Arsenic		Benzene	<b>~</b>
Benzo(a)anthracene		Benzo(a)pyrene	
Benzo(b)fluoranthene		Beryllium	<b>~</b>
Chromium	<b>✓</b>	Dibenzo(a,h)anthracene	
Ethylbenzene	<b>✓</b> □	Fluoranthene	<b>✓</b> ✓
Fluorene	<b>✓</b>	Lead	<b>~</b>
m-Cresol	<b>✓</b> □	Naphthalene	<b>✓ ✓</b>
Nickel	<b>~</b>	p-Cresol	
Pentachlorophenol		Pyrene	
Styrene	<b>✓</b> □	Toluene	
Xylenes	<b>~</b>		

**SITE NAME:** PPG Industries (former)

**LOCATION:** 801 Valley Drive

Perry, Houston County, GA 31069

Latitude 32°27' 41" N Longitude 83°45' 52" W

ACREAGE PARCEL NUMBER

177.43

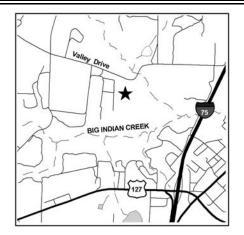
DATE LISTED

6/29/1994

# LAST KNOWN PROPERTY OWNER:

Gilmer Warehouse & Logistics, LLC 801 Valley Drive Perry, GA 31069

0P0370001000



# STATUS OF CLEANUP ACTIVITIES:

Cleanup activities are being conducted for source materials, soil, and groundwater.

CLEANUP PRIORITY: The Director has designated this site as a Class V

# GA EPD DIRECTOR'S DETERMINATION REGARDING CORRECTIVE ACTION:

The Director has determined that this site requires corrective action.

# REGULATED SUBSTANCES RELEASED, AND THREATS TO HUMAN HEALTH AND ENVIRONMENT POSED BY THE RELEASE:

This site has a known release of 1,1-Dichloroethene in groundwater at levels exceeding the reportable quantity. No human exposure via drinking water is suspected from this release. The nearest drinking water well is between 0.5 and 1 miles from the area affected by the release.

Substance Name	GW Soil	Substance Name	GW Soil
1,1,1-Trichloroethane	<b>✓</b>	1,1-Dichloroethene	
Acetone		Cis-1,2-Dichloroethene	
Dichloromethane	<b>✓</b>	Tetrachloroethene	
trans-1,2-Dichloroethene	<b>✓</b>	Trichloroethene	<b>~</b>

SITE NAME: Southern Bag Corp LOCATION: 910 River Street

Valdosta, Lowndes County, GA 31603

Latitude 30 ° 49 ' 48 " N Longitude 83 ° 17 ' 43 " W

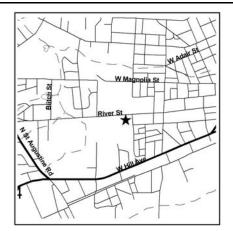
 ACREAGE
 PARCEL NUMBER
 DATE LISTED

 22.79
 0119A026
 6/29/1994

 2.2
 0119A027
 6/29/1994

 9.08
 0119B003
 6/29/1994

 0.31
 0119B004
 6/29/1994



# LAST KNOWN PROPERTY OWNER:

Dowling Bag Co. C/O Hood Packaging Corporation 25 Woodgreen Place Madison, MS 39110

SIS Properties LLC

807 River St

Valdosta, GA 31601

# STATUS OF CLEANUP ACTIVITIES:

Cleanup activities are being conducted for source materials, soil, and groundwater.

CLEANUP PRIORITY: The Director has designated this site as a Class V

# GA EPD DIRECTOR'S DETERMINATION REGARDING CORRECTIVE ACTION:

The Director has determined that this site requires corrective action.

# REGULATED SUBSTANCES RELEASED, AND THREATS TO HUMAN HEALTH AND ENVIRONMENT POSED BY THE RELEASE:

This site has a release of Lead that exceeds a reportable quantity because it has the potential to contaminate groundwater. The nearest drinking water well is between 0.5 and 1 miles from the area affected by the release. This site has a known release of Lead in soil at levels exceeding the reportable quantity. This site has limited access. The nearest resident individual is between 301 and 1000 feet from the area affected by the release.

GW Soil	Substance Name	GW Soil
<b>V</b>	Barium	<b>V V</b>
<b>✓</b>	Zinc	
	<b>V V</b>	Barium

**SITE NAME:** Bon L Manufacturing Company

LOCATION: 25 Bonnell Street

Newnan, Coweta County, GA 30263

	Latitude 33 ° 22 ' 55 " N	Longitude 84 $^{\rm o}$ 49 $^{\rm t}$ 00 " W
ACREAGE	PARCEL NUMBER	DATE LISTED
13.44	N43 016	6/29/1994
36.7	N42 0002 007	6/29/1994
37	N41 0001 001	6/29/1994
0.67	N23 0002 001	6/29/1994



# LAST KNOWN PROPERTY OWNER:

Bon L Manufacturing Company, Inc P.O. Box 428

N41 0004 007A

Newnan, GA 30264

0.69

# STATUS OF CLEANUP ACTIVITIES:

Cleanup activities are being conducted for source materials, soil, and groundwater.

CLEANUP PRIORITY: The Director has designated this site as a Class IV

# GA EPD DIRECTOR'S DETERMINATION REGARDING CORRECTIVE ACTION:

The Director has determined that this site requires corrective action.

# REGULATED SUBSTANCES RELEASED, AND THREATS TO HUMAN HEALTH AND ENVIRONMENT POSED BY THE RELEASE:

6/29/1994

This site has a known release of Chromium in groundwater at levels exceeding the reportable quantity. No human exposure via drinking water is suspected from this release. The nearest drinking water well is between 0.5 and 1 miles from the area affected by the release.

Substance Name	GW Soil	Substance Name	GW Soil
1,1,1-Trichloroethane	<b>✓</b>	1,1-Dichloroethane	<b>✓</b>
Barium		Cadmium	
Chloroform		Chromium	
Ethylbenzene		Lead	
Naphthalene		Nickel	
Tetrachloroethene		Toluene	
Trichloroethene	<b>✓</b>	Xylenes	<b>✓</b>

SITE NAME: Travis Field/Savannah International Airport LOCATION: Airport Commission, 400 Airway Avenue

Savannah, Chatham County, GA 31408

Latitude 32 ° 06 ' 58 " N Longitude 81 ° 11 ' 26 " W

ACREAGE PARCEL NUMBER

DATE LISTED 6/29/1994 6/29/1994

265.54 6-0986-01-002 77.19 2-0984-01-001

# LAST KNOWN PROPERTY OWNER:

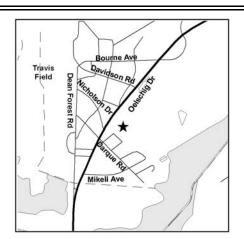
Savannah Airport Commission (Attn: Bill Johnson)

400 Airways Avenue Savannah, GA 31408

Norfolk Southern Railway Company, Attn: Arnie

Reddick

One Charlie Gay Drive Garden City, GA 31408



### STATUS OF CLEANUP ACTIVITIES:

Investigations are being conducted to determine how much cleanup is necessary for source materials and groundwater.

**CLEANUP PRIORITY:** The Director has designated this site as a Class II

# GA EPD DIRECTOR'S DETERMINATION REGARDING CORRECTIVE ACTION:

Pending

# REGULATED SUBSTANCES RELEASED, AND THREATS TO HUMAN HEALTH AND ENVIRONMENT POSED BY THE RELEASE:

This site has a known release of Chromium in groundwater at levels exceeding the reportable quantity. No human exposure via drinking water is suspected from this release. The nearest drinking water well is less than 0.5 miles from the area affected by the release.

This site has a known release of Lead in soil at levels exceeding the reportable quantity. This site has limited access. The nearest resident individual is less than 300 feet from the area affected by the release.

Substance Name	GW	Soil	Substance Name	GW So	il
2,6-Dinitrotoluene		<b>✓</b>	Acetone	<b>✓ ✓</b>	]
Arsenic	✓	✓	Beryllium	<b>✓</b>	]
beta-Benzenehexachloride	✓		bis(2-Ethylhexyl) phthalate		]
Cadmium		<b>✓</b>	Carbon disulfide		]
Chromium	✓	<b>✓</b>	Copper		]
DDD		✓	DDE		]
DDT		✓	Dichloromethane	<b>✓</b>	]
Dichloromethane		✓	Endrin		
Ethylbenzene		<b>✓</b>	Indeno(1,2,3-cd)pyrene		]
Lead	✓	<b>✓</b>	Mercury	<b>✓</b>	]
Methyl ethyl ketone		<b>✓</b>	Nickel		]
Silver		✓	Toluene		]
Trichloroethene		✓	Xylenes		]
Zinc	✓	<b>✓</b>			

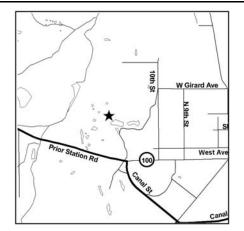
SITE NAME: Cedartown Municipal Landfill - Former NPL Site

**LOCATION:** 10th Street (1.8 miles west of Cedartown)

Cedartown, Polk County, GA 30125

Latitude 34 ° 00 ' 53 " N Longitude 85 ° 17 ' 15 " W

ACREAGEPARCEL NUMBERDATE LISTED4.34024-005A6/19/199586.8018-033A6/29/199412.68024-010A6/29/199417.24024-0076/29/1994



# LAST KNOWN PROPERTY OWNER:

City of Cedartown - City Manager City Hall, 201 East Avenue Cedartown, GA 30125

# STATUS OF CLEANUP ACTIVITIES:

Cleanup activities are being conducted for source materials and groundwater.

CLEANUP PRIORITY: The Director has designated this site as a Class IV

# GA EPD DIRECTOR'S DETERMINATION REGARDING CORRECTIVE ACTION:

The Director has determined that this site requires corrective action.

# REGULATED SUBSTANCES RELEASED, AND THREATS TO HUMAN HEALTH AND ENVIRONMENT POSED BY THE RELEASE:

This site has a release of Chromium that exceeds a reportable quantity because it has the potential to contaminate groundwater. The nearest drinking water well is between 0.5 and 1 miles from the area affected by the release.

Substance Name	GW Soil	Substance Name	GW Soil
1,2-Dichloroethane	<b>~</b>	Arsenic	<b>✓</b> □
Barium	<b>V</b>	Benzene	
Beryllium		bis(2-Ethylhexyl) phthalate	
Cadmium		Chromium	
Copper		Dichloromethane	
Lead		Nickel	
Zinc	<b>✓</b>		

**SITE NAME:** U.S. Naval Submarine Base, Kings Bay

**LOCATION:** 1063 USS Tennessee Avenue

Kings Bay, Camden County, GA 31547

Latitude 30 ° 48 ' 43 " N Longitude 81 ° 34 ' 13 " W

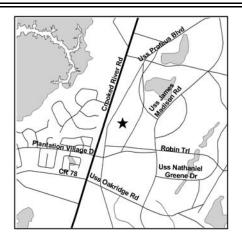
ACREAGE PARCEL NUMBER

DATE LISTED

24.53 147 001 6/29/1994

# LAST KNOWN PROPERTY OWNER:

Commanding Officer, Naval Submarine Base 1063 USS Tennessee Avenue Kings Bay, GA 31547



# STATUS OF CLEANUP ACTIVITIES:

Cleanup activities are being conducted for source materials, soil, and groundwater.

CLEANUP PRIORITY: The Director has designated this site as a Class IV

# GA EPD DIRECTOR'S DETERMINATION REGARDING CORRECTIVE ACTION:

The Director has determined that this site requires corrective action.

# REGULATED SUBSTANCES RELEASED, AND THREATS TO HUMAN HEALTH AND ENVIRONMENT POSED BY THE RELEASE:

This site has a known release of Vinyl chloride in groundwater at levels exceeding the reportable quantity. This release has resulted in suspected human exposure.

This site has a known release of Vinyl chloride in soil at levels exceeding the reportable quantity. This site has limited access. The nearest resident individual is less than 300 feet from the area affected by the release.

Substance Name	GW Soil	Substance Name	GW Soil
Acetone		Chlorobenzene	
Chloroethane	<b>~</b>	Chloroform	
Ethylbenzene		Methyl chloride	
p-Dichlorobenzene		Tetrachloroethene	
Toluene		Trichloroethene	
Vinyl chloride	<b>V</b>	Xylenes	<b>✓ ✓</b>

SITE NAME: U.S. Marine Corps Logistics Base - NPL Site

**LOCATION:** Fleming Road

Albany, Dougherty County, GA 31704

Latitude 31 ° 32 ' 57 " N Longitude 84 ° 03 ' 34 " W

ACREAGE PARCEL NUMBER

DATE LISTED

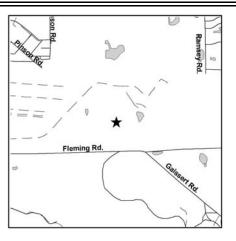
6/29/1994

# LAST KNOWN PROPERTY OWNER:

01000 / 00001 / 001

U.S. Marine Corps 814 Radford Blvd Albany, GA 31704

70



# STATUS OF CLEANUP ACTIVITIES:

Cleanup activities are being conducted for source materials, soil, and groundwater.

CLEANUP PRIORITY: The Director has designated this site as a Class IV

# GA EPD DIRECTOR'S DETERMINATION REGARDING CORRECTIVE ACTION:

The Director has determined that this site requires corrective action.

# REGULATED SUBSTANCES RELEASED, AND THREATS TO HUMAN HEALTH AND ENVIRONMENT POSED BY THE RELEASE:

This site has a known release of Trichloroethene in groundwater at levels exceeding the reportable quantity. This release has resulted in known human exposure less than the MCL for Trichloroethene.

This site has a known release of Lead in soil at levels exceeding the reportable quantity. This site has limited access. The nearest resident individual is between 1001 and 3000 feet from the area affected by the release.

Substance Name	GW Soil	Substance Name	GW Soil
1,1,2-Trichloroethane	<b>~</b>	1,1-Dichloroethene	
1,2-Dichloroethane	<b>✓</b> □	Antimony	
Arsenic		Barium	
Benzene		Cadmium	
Carbon disulfide	<b>~</b>	Carbon tetrachloride	
Chlorobenzene	$\checkmark$	Chloroform	
Chromium		Cis-1,2-Dichloroethene	
Dichloromethane		Lead	
Mercury		p-Dichlorobenzene	
Pentachlorophenol	<b>~</b>	Silver	
Toluene	$\checkmark$	Trichloroethene	
Vinyl chloride	$\checkmark$	Zinc	

SITE NAME: Central of GA RR/Bernuth-Lembcke Site

**LOCATION:** Off Kincey Road at GA Ports Authority Gate #2

Savannah, Chatham County, GA 31401

Latitude 32 ° 05 ' 43 " N Longitude 81 ° 06 ' 33 " W

ACREAGE PARCEL NUMBER

3.5

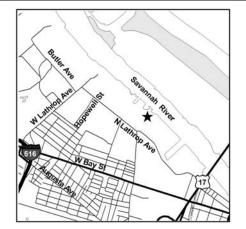
DATE LISTED

6/29/1994

LAST KNOWN PROPERTY OWNER:

Central of Georgia Railroad Company 125 Spring Street, Box 136 Atlanta, GA 30303

1-0536-01-003



# STATUS OF CLEANUP ACTIVITIES:

Cleanup activities are being conducted for source materials, soil, and groundwater.

CLEANUP PRIORITY: The Director has designated this site as a Class II

# GA EPD DIRECTOR'S DETERMINATION REGARDING CORRECTIVE ACTION:

Pending

# REGULATED SUBSTANCES RELEASED, AND THREATS TO HUMAN HEALTH AND ENVIRONMENT POSED BY THE RELEASE:

This site has a known release of Naphthalene in groundwater at levels exceeding the reportable quantity. No human exposure via drinking water is suspected from this release. The nearest drinking water well is less than 0.5 miles from the area affected by the release.

This site has a known release of Benzo(b)fluoranthene in soil at levels exceeding the reportable quantity. This site has limited access. The nearest resident individual is less than 300 feet from the area affected by the release.

Substance Name	GW Soil	Substance Name	GW Soil
Acenaphthene	<b>✓</b> ✓	Acenaphthylene	
Anthracene		Benzene	<b>~</b>
Benzo(a)anthracene		Benzo(a)pyrene	
Benzo(b)fluoranthene		Benzo(ghi)perylene	
Benzo(k)fluoranthene		Chrysene	
Chrysene		Dibenzo(a,h)anthracene	
Ethylbenzene	<b>✓</b> ✓	Fluoranthene	
Fluorene	<b>✓ ✓</b>	Indeno(1,2,3-cd)pyrene	
Naphthalene	<b>~</b>	Phenanthrene	
Phenanthrene		Pyrene	<b>~</b>
Toluene	<b>✓</b>	Xylenes	

SITE NAME: M&J Solvents Company LOCATION: 1577 Marietta Road NW

Atlanta, Fulton County, GA 30318

Latitude 33 ° 47 ' 42 " N Longitude 84 ° 26 ' 17 " W

ACREAGE PARCEL NUMBER
0.9756 17-0224-0001-043-3

Carroll Dr NW Laurel Ave NW

Laurel Ave NW

Agenty Studynum

Agenty Studyn

# LAST KNOWN PROPERTY OWNER:

1 Community Renewal, LLC P.O. Box 925 Stone Mountain, GA 30086

EPD received notification of a release to the following property(s), and determined on the indicated date that the property should be sublisted as part of this site.

PARCEL NAME	ACREAGE	PARCEL NUMBER	DATE LISTED
1557 Marietta Rd	6.93	17-0224-LL-053-4	4/30/2010
1499 Hill Street (aka 1587 Marietta Road)	4.15	17-0224-LL-052-6	4/30/2010

**DATE LISTED** 

6/29/1994

# STATUS OF CLEANUP ACTIVITIES:

Cleanup activities are being conducted for source materials, soil, and groundwater.

**CLEANUP PRIORITY:** The Director has designated this site as a Class V

# GA EPD DIRECTOR'S DETERMINATION REGARDING CORRECTIVE ACTION:

The Director has determined that this site requires corrective action.

# REGULATED SUBSTANCES RELEASED, AND THREATS TO HUMAN HEALTH AND ENVIRONMENT POSED BY THE RELEASE:

This site has a known release of Vinyl chloride in groundwater at levels exceeding the reportable quantity. This release has resulted in suspected human exposure.

Substance Name	GW Soil	Substance Name	GW Soil
1,1,1-Trichloroethane	<b>~</b>	1,1,2-Trichloroethane	<b>✓</b> □
1,1-Dichloroethane	<b>~</b>	1,1-Dichloroethene	<b>✓</b> □
Acetone	<b>✓</b>	Benzene	
Benzo(a)pyrene	<b>~</b>	Benzoic acid	
bis(2-Ethylhexyl) phthalate		Chloroethane	
Chloroform		Cis-1,2-Dichloroethene	
Cumene		Dichloromethane	
Ethylbenzene		Isophorone	
m-Cresol		Methyl ethyl ketone	<b>~</b>
Methyl isobutyl ketone		Naphthalene	
o-Cresol		p-Dioxane	
Pentachlorophenol		Phenol	
Tetrachloroethene	<b>✓</b>	Tetrahydrofuran	
Toluene	<b>✓</b>	trans-1,2-Dichloroethene	
Trichloroethene	<b>✓</b>	Vinyl chloride	
Xylenes	<b>V</b>		

SITE NAME: Atlanta Gas Light Company - Waycross MGP Site

903 Glenmore Avenue LOCATION:

Waycross, Ware County, GA 31501

Latitude 31 ° 11 ' 56 " N Longitude 82 ° 22 ' 26 " W

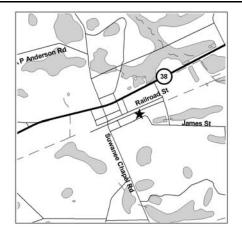
PARCEL NUMBER **ACREAGE** 

1

**DATE LISTED** WA0101017 6/29/1994

# LAST KNOWN PROPERTY OWNER:

Atlanta Gas Light Company P.O. Box 4569 - Location 1313 Atlanta, GA 30302



# STATUS OF CLEANUP ACTIVITIES:

Cleanup activities are being conducted for source materials, soil, and groundwater.

CLEANUP PRIORITY: The Director has designated this site as a Class V

# GA EPD DIRECTOR'S DETERMINATION REGARDING CORRECTIVE ACTION:

The Director has determined that this site requires corrective action.

# REGULATED SUBSTANCES RELEASED, AND THREATS TO HUMAN HEALTH AND ENVIRONMENT POSED BY THE RELEASE:

This site has a known release of Benzo(a)pyrene in groundwater at levels exceeding the reportable quantity. No human exposure via drinking water is suspected from this release. The nearest drinking water well is between 1 and 2 miles from the area affected by the release.

Substance Name	GW	Soil	Substance Name	GW	Soil
1,2,4-Trichlorobenzene	<b>✓</b>		2,4-Dimethylphenol	✓	
2,4-Dinitrotoluene	✓		2-Chlorophenol	✓	
4-Chloro-3-methylphenol	✓		Acenaphthene	✓	<b>✓</b>
Acenaphthylene	<b>✓</b>	<b>✓</b>	Acetone	$\checkmark$	<b>✓</b>
Anthracene	✓	<b>✓</b>	Arsenic	$\checkmark$	
Barium	✓		Benzene	✓	<b>✓</b>
Benzo(a)anthracene	✓	<b>✓</b>	Benzo(a)pyrene	✓	<b>✓</b>
Benzo(b)fluoranthene	✓	<b>✓</b>	Benzo(ghi)perylene		<b>✓</b>
Benzo(k)fluoranthene	✓	<b>✓</b>	Beryllium	✓	
bis(2-Ethylhexyl) phthalate	✓		Carbon disulfide	✓	<b>✓</b>
Chloroform	✓		Chromium	$\checkmark$	
Chrysene	✓	<b>✓</b>	Copper	✓	
Dibenzo(a,h)anthracene		<b>✓</b>	Dichloromethane	$\checkmark$	<b>✓</b>
Di-n-propylnitrosamine	✓		Ethylbenzene	✓	<b>✓</b>
Fluoranthene	<b>✓</b>	<b>✓</b>	Fluorene	<b>✓</b>	<b>✓</b>
Heptachlor	✓		Heptachlor epoxide	$\checkmark$	
Indeno(1,2,3-cd)pyrene		<b>✓</b>	Lead	$\checkmark$	<b>✓</b>
m-Dichlorobenzene	✓		Naphthalene	$\checkmark$	<b>✓</b>
Nickel	✓		Nitrobenzene	✓	
N-Nitrosodiphenylamine		<b>✓</b>	o-Cresol	✓	
PCBs		<b>✓</b>	p-Cresol	✓	
p-Dichlorobenzene	✓		Pentachlorophenol	$\checkmark$	
Phenanthrene	✓	<b>✓</b>	Phenol	$\checkmark$	
Pyrene	✓	<b>✓</b>	Selenium	✓	

# GEORGIA ENVIRONMENTAL PROTECTION DIVISION HAZARDOUS SITE INVENTORY

Site Number

10097

Styrene	<b>V</b>	Toluene	<b>V V</b>
Xylenes		Zinc	

# GEORGIA ENVIRONMENTAL PROTECTION DIVISION HAZARDOUS SITE INVENTORY

Site Number

10097

Styrene	<b>V</b>	Toluene	<b>V V</b>
Xylenes		Zinc	

SITE NAME: Colonial Terminals, Plant #2 LOCATION: 373 North Lathrop Avenue

Savannah, Chatham County, GA 31402

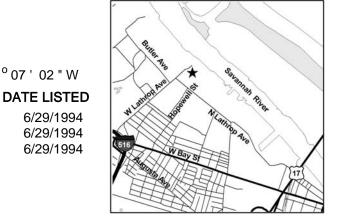
Latitude 32 ° 06 ' 00 " N Longitude 81 ° 07 ' 02 " W

ACREAGE PARCEL NUMBER

 10.8
 1-0550-02-004
 6/29/1994

 17.31
 1-0549-01-002
 6/29/1994

 8.26
 1-0549-01-002A
 6/29/1994



# LAST KNOWN PROPERTY OWNER:

Colonial Terminals, Inc P.O. Box 576 Savannah, GA 31402

# STATUS OF CLEANUP ACTIVITIES:

Cleanup activities are being conducted for source materials, soil, and groundwater.

CLEANUP PRIORITY: The Director has designated this site as a Class V

# GA EPD DIRECTOR'S DETERMINATION REGARDING CORRECTIVE ACTION:

The Director has determined that this site requires corrective action.

# REGULATED SUBSTANCES RELEASED, AND THREATS TO HUMAN HEALTH AND ENVIRONMENT POSED BY THE RELEASE:

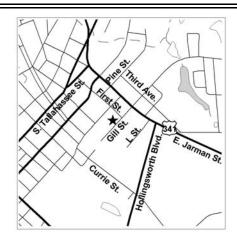
This site has a known release of Lead in groundwater at levels exceeding the reportable quantity. No human exposure via drinking water is suspected from this release. The nearest drinking water well is between 0.5 and 1 miles from the area affected by the release.

Substance Name	GW Soil	Substance Name	GW Soil
1,1-Dichloroethene		2,4-Dinitrotoluene	<b>✓</b> □
Antimony		Arsenic	<b>✓ ✓</b>
Barium		Beryllium	
Cadmium		Chromium	
Cis-1,2-Dichloroethene		Copper	
Dichloromethane		Lead	<b>V</b>
Nickel		Tetrachloroethene	<b>~</b>
trans-1,2-Dichloroethene		Trichloroethene	<b>V</b>
Vinyl chloride		Zinc	

SITE NAME: Alco Controls LOCATION: 400 East First Street

Hazlehurst, Jeff Davis County, GA 31539

	Latitude 31 <sup>o</sup> 51 ' 56 " N	Longitude 82 ° 35 ' 33 " W
ACREAGE	PARCEL NUMBER	DATE LISTED
0.2	H0015 179	6/29/1994
0.09	H0015 146	6/29/1994
0.08	H0015 147	6/29/1994
0.15	H0015 178	6/29/1994
0.2	H0015 150	6/29/1994
0.27	H0015 149	6/29/1994
0.27	H0015 148	6/29/1994
0.44	H0015 177	6/29/1994
0.86	H0015 176	6/29/1994
4.1	H0015 181	6/29/1994
7	H0015 145	6/29/1994



# LAST KNOWN PROPERTY OWNER:

Emerson Electric Company 8000 West Florissant Avenue St. Louis, MO 63136

# STATUS OF CLEANUP ACTIVITIES:

Cleanup activities are being conducted for source materials, soil, and groundwater.

**CLEANUP PRIORITY:** The Director has designated this site as a Class V

# GA EPD DIRECTOR'S DETERMINATION REGARDING CORRECTIVE ACTION:

The Director has determined that this site requires corrective action.

# REGULATED SUBSTANCES RELEASED, AND THREATS TO HUMAN HEALTH AND ENVIRONMENT POSED BY THE RELEASE:

This site has a known release of Vinyl chloride in groundwater at levels exceeding the reportable quantity. No human exposure via drinking water is suspected from this release. The nearest drinking water well is less than 0.5 miles from the area affected by the release.

Substance Name	GW Soil	Substance Name	GW Soil
1,1,2-Trichloroethane	<b>~</b>	1,2-Dichloroethane	
Acetone	<b>~</b>	Benzene	
Cis-1,2-Dichloroethene		Dichloromethane	
Ethylbenzene	<b>~</b>	Tetrachloroethene	
Toluene	<b>~</b>	trans-1,2-Dichloroethene	
Trichloroethene		Vinyl chloride	
Xylenes	<b>✓</b>		

SITE NAME: CSX Transportation - Powell Duffryn

**LOCATION:** Hutchinson Island

Savannah, Chatham County, GA 31421

Latitude 32 ° 05 ' 17 " N Longitude 81 ° 05 ' 37 " W

ACREAGE PARCEL NUMBER

32.91

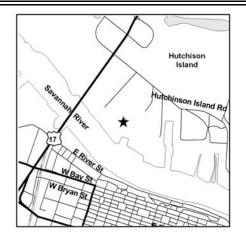
DATE LISTED

1/10/1997

# LAST KNOWN PROPERTY OWNER:

1-0436-01-017

CSX Transportation, Inc. 500 Water Street
Jacksonville, FL 32202



# STATUS OF CLEANUP ACTIVITIES:

Cleanup activities are being conducted for source materials, soil, and groundwater.

CLEANUP PRIORITY: The Director has designated this site as a Class V

# GA EPD DIRECTOR'S DETERMINATION REGARDING CORRECTIVE ACTION:

The Director has determined that this site requires corrective action.

# REGULATED SUBSTANCES RELEASED, AND THREATS TO HUMAN HEALTH AND ENVIRONMENT POSED BY THE RELEASE:

This site has a known release of Lead in groundwater at levels exceeding the reportable quantity. No human exposure via drinking water is suspected from this release. The nearest drinking water well is between 1 and 2 miles from the area affected by the release.

This site has a known release of Lead in soil at levels exceeding the reportable quantity. This site has limited access. The nearest resident individual is between 1001 and 3000 feet from the area affected by the release.

Substance Name	GW	Soil	Substance Name	GW Soil
Acenaphthene	<b>✓</b>	<b>✓</b>	Acenaphthylene	
Ammonia	<b>✓</b>	<b>✓</b>	Anthracene	
Arsenic	<b>✓</b>	<b>✓</b>	Benzene	
Benzo(a)anthracene		<b>✓</b>	Benzo(a)pyrene	
Benzo(b)fluoranthene		<b>✓</b>	Benzo(k)fluoranthene	
Beryllium		<b>✓</b>	Cadmium	
Chromium	<b>✓</b>	<b>✓</b>	Chrysene	
Dibenzo(a,h)anthracene		<b>✓</b>	Ethylbenzene	
Fluoranthene	<b>✓</b>	<b>✓</b>	Fluorene	
Indeno(1,2,3-cd)pyrene		<b>✓</b>	Lead	
Mercury		<b>✓</b>	Naphthalene	
Nickel	<b>✓</b>		Phenanthrene	
Pyrene	<b>✓</b>	<b>✓</b>	Toluene	
Xylenes	✓	<b>✓</b>	Zinc	<b>✓</b>

SITE NAME: Cedartown Battery Site

**LOCATION:** Mountain Home Road and Prior Station Road

Cedartown, Polk County, GA 30125

Latitude 34 ° 00 ' 53 " N Longitude 85 ° 17 ' 56 " W

ACREAGE PARCEL NUMBER

**DATE LISTED** 11/3/2015

4 018-033W 2.06 018-033

11/3/2015 6/29/1994

# LAST KNOWN PROPERTY OWNER:

Silverthorn, LLC

c/o Stan Stevens, P. O. Box 2181

Gainesville, GA 30503

Cedartown North Partnership, LLC

c/o Mr. E. Byron Slaughter, 330 West Avenue,

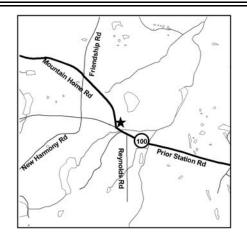
Suite 101

Cedartown, GA 30215

Donald A. Langley

773 Cheatham Hill Trail SW

Marietta, GA 30064



EPD received notification of a release to the following property(s), and determined on the indicated date that the property should be sublisted as part of this site.

PARCEL NAME ACREAGE PARCEL NUMBER DATE LISTED

Cedartown North Partnership Tract

14.4 018-033Y

2/20/2009

STATUS OF CLEANUP ACTIVITIES:

Cleanup activities are being conducted for source materials, soil, and groundwater.

**CLEANUP PRIORITY:** The Director has designated this site as a Class I

### GA EPD DIRECTOR'S DETERMINATION REGARDING CORRECTIVE ACTION:

The Director has determined that this site requires corrective action.

# REGULATED SUBSTANCES RELEASED, AND THREATS TO HUMAN HEALTH AND ENVIRONMENT POSED BY THE RELEASE:

This site has a known release of Lead in soil at levels exceeding the reportable quantity. This site has unlimited access. The nearest resident individual is less than 300 feet from the area affected by the release.

Substance Name	GW Soil Su	ıbstance Name	GW Soil
Lead	<b>✓ ✓</b>		

SITE NAME: Scripto Plant & Office Complex (Former) 423 John Wesley Dobbs St. & 430 Irwin Street LOCATION:

Atlanta, Fulton County, GA 30312

Latitude  $33^{\circ}45'30"N$ Longitude 84 ° 22 ' 23 " W

PARCEL NUMBER **ACREAGE** 

**DATE LISTED** 

14004600080496 2.18

6/29/1994 6/29/1994

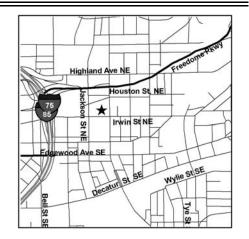
1.58 14004600080439

LAST KNOWN PROPERTY OWNER:

National Park Service, MLK National Historic Site

450 Auburn Ave.

Atlanta, GA 30312



EPD received notification of a release to the following property(s), and determined on the indicated date that the property should be sublisted as part of this site.

**PARCEL NAME** PARCEL NUMBER ACREAGE DATE LISTED

409 John Wesley Dobbs Avenue

0.574 14004600080413 12/15/2008

STATUS OF CLEANUP ACTIVITIES:

Cleanup activities are being conducted for source materials, soil, and groundwater.

CLEANUP PRIORITY: The Director has designated this site as a Class IV

# GA EPD DIRECTOR'S DETERMINATION REGARDING CORRECTIVE ACTION:

The Director has determined that this site requires corrective action.

# REGULATED SUBSTANCES RELEASED, AND THREATS TO HUMAN HEALTH AND ENVIRONMENT POSED BY THE RELEASE:

This site has a known release of Arsenic in soil at levels exceeding the reportable quantity. This site has limited access. The nearest resident individual is between 301 and 1000 feet from the area affected by the release.

Substance Name	GW Soil	Substance Name	GW Soil
1,1,1-Trichloroethane	<b>✓</b>	1,2-Dichloroethane	<b>V</b>
Acetone	<b>✓</b>	Arsenic	<b>✓</b> ✓
Barium	<b>✓</b>	Cadmium	
Chloroform	<b>✓</b>	Chromium	
Cyanides (soluble salts and complexes) n.o.s.	<b>V</b>	Lead	
Tetrachloroethene	<b>V</b>	Trichloroethene	
Zinc	<b>✓</b>		

**SITE NAME:** U.S. Army - Fort Benning (FBSB-86)

**LOCATION:** GA Hwy 1 & U.S. 27

Fort Benning, Muscogee County, GA 31905

Latitude  $32^{\circ} 21' 50" N$  Longitude  $84^{\circ} 58' 47" W$ 

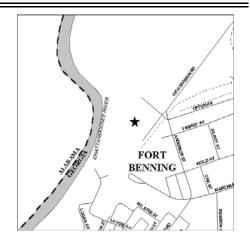
ACREAGE PARCEL NUMBER DATE LISTED

668 Land Lot 104 of the 7th District (former 6/29/1994

#### LAST KNOWN PROPERTY OWNER:

U.S. Army Infantry Center

ATTN: ATZB-PWN-P; Commander Fort Benning, GA 31905-5122



#### STATUS OF CLEANUP ACTIVITIES:

Cleanup activities are being conducted for source materials, soil, and groundwater.

CLEANUP PRIORITY: The Director has designated this site as a Class IV

#### GA EPD DIRECTOR'S DETERMINATION REGARDING CORRECTIVE ACTION:

The Director has determined that this site requires corrective action.

# REGULATED SUBSTANCES RELEASED, AND THREATS TO HUMAN HEALTH AND ENVIRONMENT POSED BY THE RELEASE:

This site has a known release of Chlordane in soil at levels exceeding the reportable quantity. This site has limited access. The nearest resident individual is between 301 and 1000 feet from the area affected by the release.

Substance Name	GW	Soil	Substance Name	GW	Soil
2,4,5-Trichlorophenoxyacetic acid		<b>~</b>	2,4-Dichlorophenoxyacetic acid, salts and esters		<b>✓</b>
Acenaphthylene		<b>✓</b>	Aldrin	<b>✓</b>	<b>✓</b>
alpha-Benzenehexachloride	✓		Arsenic	<b>✓</b>	<b>✓</b>
Benzene		<b>✓</b>	Benzo(a)anthracene		<b>✓</b>
Benzo(b)fluoranthene		<b>✓</b>	Benzo(ghi)perylene		<b>✓</b>
Benzo(k)fluoranthene		<b>✓</b>	beta-Benzenehexachloride	<b>✓</b>	<b>✓</b>
Cadmium	<b>✓</b>	<b>✓</b>	Chlordane	<b>✓</b>	<b>✓</b>
Chlorobenzene	✓		Chrysene		<b>✓</b>
DDD	✓	✓	DDE	<b>✓</b>	<b>✓</b>
DDT	✓	✓	delta-Benzenehexachloride	<b>✓</b>	<b>✓</b>
Dibenzo(a,h)anthracene		<b>✓</b>	Dichlorobenzene, N.O.S.	<b>✓</b>	
Dieldrin	<b>✓</b>	<b>✓</b>	Endosulfan (alpha)	<b>✓</b>	<b>✓</b>
Endosulfan-II	<b>✓</b>	<b>✓</b>	Endrin	<b>✓</b>	
Endrin aldehyde	✓		Fluoranthene		<b>✓</b>
Heptachlor	✓	✓	Heptachlor epoxide	<b>✓</b>	<b>✓</b>
Indeno(1,2,3-cd)pyrene		<b>✓</b>	Isodrin	<b>✓</b>	<b>✓</b>
Lead	<b>✓</b>	<b>✓</b>	Lindane	<b>✓</b>	<b>✓</b>
Malathion		<b>✓</b>	Mercury		<b>✓</b>
Methoxychlor		<b>✓</b>	Parathion		<b>✓</b>
Pentachlorophenol		✓	Phenanthrene		<b>✓</b>
Pyrene		✓	Silvex		<b>✓</b>

OM C-:

SITE NAME: Atlanta Gas Light Company - Valdosta MGP Site

J. F. Scruggs Drive LOCATION:

Valdosta, Lowndes County, GA 31603

Latitude 30°49'28"N Longitude 83 ° 17 ′ 12 " W

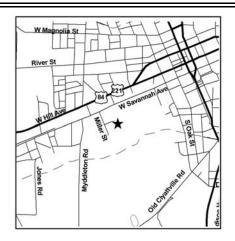
PARCEL NUMBER **ACREAGE** 

**DATE LISTED** 0120C 202 22.62 6/29/1994 6/29/1994 3.09 0119D 068

#### LAST KNOWN PROPERTY OWNER:

AGL Resources ATTN: Greg Corbett

P.O. Box 4569 Atlanta, GA 30302



#### STATUS OF CLEANUP ACTIVITIES:

Hazardous Site Response Act cleanup levels have been met for source materials and soil. Cleanup activities are being conducted for groundwater.

CLEANUP PRIORITY: The Director has designated this site as a Class IV

#### GA EPD DIRECTOR'S DETERMINATION REGARDING CORRECTIVE ACTION:

The Director has determined that this site requires corrective action.

#### REGULATED SUBSTANCES RELEASED, AND THREATS TO HUMAN HEALTH AND ENVIRONMENT POSED BY THE RELEASE:

This site has a known release of Benzo(a)pyrene in groundwater at levels exceeding the reportable quantity. No human exposure via drinking water is suspected from this release. The nearest drinking water well is between 0.5 and 1 miles from the area affected by the release.

CW Call

Substance Name	GW	Soil	Substance Name	GW :	Soil
2,4-Dimethylphenol	✓		Acenaphthene	<b>✓</b>	
Acenaphthylene	✓		Acetone	<b>✓</b>	
Anthracene	✓		Arsenic	<b>✓</b>	
Barium	✓	<b>✓</b>	Benzene	<b>✓</b>	<b>✓</b>
Benzo(a)anthracene	✓	<b>✓</b>	Benzo(a)pyrene	<b>✓</b>	<b>✓</b>
Benzo(b)fluoranthene	✓	<b>✓</b>	Benzo(ghi)perylene	<b>✓</b>	
Benzo(k)fluoranthene	✓	<b>✓</b>	Cadmium	<b>✓</b>	
Chromium	✓		Chrysene		<b>✓</b>
Copper	✓		Cyanides (soluble salts and complexes) n.o.s.	<b>✓</b>	
DDT		<b>✓</b>	Dibenzo(a,h)anthracene		<b>✓</b>
Dieldrin		<b>✓</b>	Diethyl phthalate		<b>✓</b>
Ethylbenzene	✓		Fluoranthene	<b>✓</b>	<b>✓</b>
Fluorene	✓		Heptachlor		<b>✓</b>
Indeno(1,2,3-cd)pyrene	✓	<b>✓</b>	Lead	<b>✓</b>	
Naphthalene	✓	<b>✓</b>	Nickel	<b>✓</b>	
o-Cresol		<b>✓</b>	Pentachlorophenol		<b>✓</b>
Phenanthrene	✓		Phenol	<b>✓</b>	
Pyrene	✓		Thallium	<b>✓</b>	
Toluene	✓		Xylenes		<b>✓</b>
Zinc	✓				

SITE NAME: Union Camp Corp - Former Amoco Property

**LOCATION:** West Lathrop Avenue

Savannah, Chatham County, GA 31402

Latitude 32 ° 06 ' 08 " N Longitude 81 ° 07 ' 59 " W

ACREAGE PARCEL NUMBER

29.51

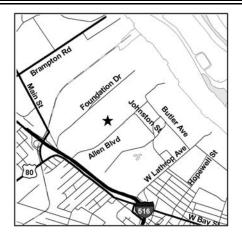
DATE LISTED

6/29/1994

#### LAST KNOWN PROPERTY OWNER:

1-0623-01-004

International Paper Company P.O. Box 2118 Memphis, TN 38101



#### STATUS OF CLEANUP ACTIVITIES:

Cleanup activities are being conducted for source materials, soil, and groundwater.

CLEANUP PRIORITY: The Director has designated this site as a Class IV

#### GA EPD DIRECTOR'S DETERMINATION REGARDING CORRECTIVE ACTION:

The Director has determined that this site requires corrective action.

# REGULATED SUBSTANCES RELEASED, AND THREATS TO HUMAN HEALTH AND ENVIRONMENT POSED BY THE RELEASE:

This site has a known release of Mercury in groundwater at levels exceeding the reportable quantity. No human exposure via drinking water is suspected from this release. The nearest drinking water well is between 1 and 2 miles from the area affected by the release.

Substance Name	GW Soil	Substance Name	GW Soil
Beryllium	<b>✓</b>	Mercury	<b>~</b>
Nickel			

**SITE NAME:** Phibro-Tech (fka C P Chemicals)

**LOCATION:** 4080 Industry Road

Powder Springs, Cobb County, GA 30127

Latitude 33 ° 51 ' 11 " N Longitude 84 ° 39 ' 02 " W

ACREAGE PARCEL NUMBER

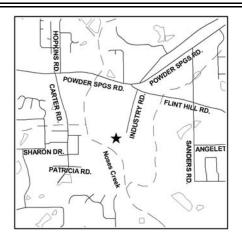
16

DATE LISTED

190 942000 20 6/29/1994

#### LAST KNOWN PROPERTY OWNER:

Phibro-Tech, Inc. Glenpointe Center East, Third Floor, 300 Frank W. Burr Blvd., Suite 21 Teaneck, NJ 07666-6712



#### STATUS OF CLEANUP ACTIVITIES:

Cleanup activities are being conducted for source materials, soil, and groundwater.

CLEANUP PRIORITY: The Director has designated this site as a Class IV

#### GA EPD DIRECTOR'S DETERMINATION REGARDING CORRECTIVE ACTION:

The Director has determined that this site requires corrective action.

# REGULATED SUBSTANCES RELEASED, AND THREATS TO HUMAN HEALTH AND ENVIRONMENT POSED BY THE RELEASE:

This site has a known release of Arsenic in groundwater at levels exceeding the reportable quantity. No human exposure via drinking water is suspected from this release. The nearest drinking water well is less than 0.5 miles from the area affected by the release.

Substance Name	GW Soil	Substance Name	GW Soil
Acetone		Arsenic	<b>✓</b> □
Barium		Benzene	
Chromium	<b>✓</b>	Copper	<b>✓ ✓</b>
Lead	<b>✓</b>	Selenium	<b>✓ ✓</b>
Toluene		Zinc	

SITE NAME: Georgia Metals

**LOCATION:** 4000 Industry Road SW

Powder Springs, Cobb County, GA 30073

Latitude 33 ° 51 ' 18 " N Longitude 84 ° 39 ' 01 " W

ACREAGE PARCEL NUMBER

DATE LISTED

19094100020 6/29/1994

#### LAST KNOWN PROPERTY OWNER:

GMBR, LLC

5.6

c/o Ajay North America, LLC, 1400 Industry Rd

Powder Springs, GA 30127

Nancy V. Montet

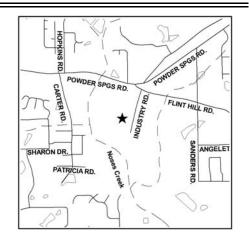
4136 Orchard Lake Court SE

Atlanta, GA 30339-4633

Robert F. Montet

9725 Farmbrook Lane

Alpharetta, GA 30022-5503



EPD received notification of a release to the following property(s), and determined on the indicated date that the property should be sublisted as part of this site.

PARCEL NAMEACREAGEPARCEL NUMBERDATE LISTEDMontet Property34.51909410001012/5/2014

#### STATUS OF CLEANUP ACTIVITIES:

Hazardous Site Response Act cleanup levels have been met for source materials through institutional and engineering controls to eliminate or reduce present and future threats to human health and the environment. Cleanup activities are being conducted for soil. Investigations are being conducted to determine how much cleanup is necessary for groundwater.

CLEANUP PRIORITY: The Director has designated this site as a Class I

#### GA EPD DIRECTOR'S DETERMINATION REGARDING CORRECTIVE ACTION:

The Director has determined that this site requires corrective action.

# REGULATED SUBSTANCES RELEASED, AND THREATS TO HUMAN HEALTH AND ENVIRONMENT POSED BY THE RELEASE:

This site has a known release of Lead in soil at levels exceeding the reportable quantity. This site has unlimited access. The nearest resident individual is between 1001 and 3000 feet from the area affected by the release.

Substance Name	GW Soil	Substance Name	GW Soil
Lead	<b>✓ ✓</b>	Zinc	

SITE NAME: Amoco Fabrics & Fibers - Hazlehurst Mills

**LOCATION:** 4 Gill Street

8.06

Hazlehurst, Jeff Davis County, GA 31539

Latitude 31 ° 51 ' 52 " N Longitude 82 ° 35 ' 28 " W

ACREAGE PARCEL NUMBER

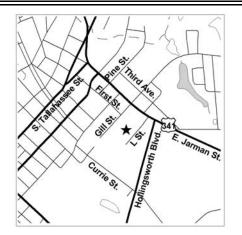
DATE LISTED

6/29/1994

#### LAST KNOWN PROPERTY OWNER:

H0015 180

Joint Development Authority of Jeff Davis County 95 E. Jarman St. Hazlehurst, Ga 31539



#### STATUS OF CLEANUP ACTIVITIES:

Cleanup activities are being conducted for source materials, soil, and groundwater.

CLEANUP PRIORITY: The Director has designated this site as a Class II

#### GA EPD DIRECTOR'S DETERMINATION REGARDING CORRECTIVE ACTION:

Pending

# REGULATED SUBSTANCES RELEASED, AND THREATS TO HUMAN HEALTH AND ENVIRONMENT POSED BY THE RELEASE:

This site has a known release of Vinyl chloride in groundwater at levels exceeding the reportable quantity. No human exposure via drinking water is suspected from this release. The nearest drinking water well is between 0.5 and 1 miles from the area affected by the release.

GW Soil	Substance Name	GW Soil
<b>✓</b>	Benzene	
<b>✓</b>	Carbon tetrachloride	
<b>✓</b>	Ethylbenzene	
<b>✓</b>	Trichloroethene	
<b>V</b>	Xylenes	
	<ul><li>✓</li><li>✓</li><li>✓</li><li>✓</li><li>✓</li></ul>	Benzene Carbon tetrachloride Ethylbenzene Trichloroethene

SITE NAME: Arivec Chemicals LOCATION: 7962 Huey Road

Douglasville, Douglas County, GA 30133

Latitude 33 ° 45 ' 45 " N Longitude 84 ° 43 ' 58 " W

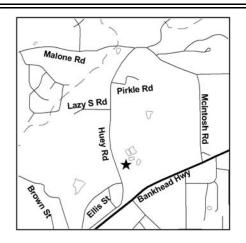
ACREAGE PARCEL NUMBER

6/29/1994 6/29/1994

1.14 0825182B016 2.12 0825182B001

#### LAST KNOWN PROPERTY OWNER:

Mr. James Parivechio 554 Washington Boulevard Dallas, GA 30132 Arivec Chemicals 7962 Huey Road Douglasville, GA 30133



#### STATUS OF CLEANUP ACTIVITIES:

Cleanup activities are being conducted for source materials, soil, and groundwater.

CLEANUP PRIORITY: The Director has designated this site as a Class I

#### GA EPD DIRECTOR'S DETERMINATION REGARDING CORRECTIVE ACTION:

The Director has determined that this site requires corrective action.

# REGULATED SUBSTANCES RELEASED, AND THREATS TO HUMAN HEALTH AND ENVIRONMENT POSED BY THE RELEASE:

This site has a release of Lead that exceeds a reportable quantity because it has the potential to contaminate groundwater. The nearest drinking water well is less than 0.5 miles from the area affected by the release.

Substance Name	GW	Soil	Substance Name	GW	Soil
1,1,1,2-Tetrachloroethane	✓		1,1,1-Trichloroethane	<b>✓</b>	<b>✓</b>
1,1,2,2-Tetrachloroethane	✓		1,1,2-Trichloroethane		<b>✓</b>
1,1-Dichloroethane	✓	<b>✓</b>	1,1-Dichloroethene	<b>✓</b>	
1,2-Dichlorobenzene	✓		1,2-Dichloroethane	<b>✓</b>	
Acetone	✓		Benzene	<b>✓</b>	
bis(2-Ethylhexyl) phthalate		<b>✓</b>	Cadmium		<b>✓</b>
Carbon disulfide	✓		Carbon tetrachloride	<b>✓</b>	
Chlorobenzene	✓		Chloroethane	<b>✓</b>	
Chloroform	✓	<b>✓</b>	Chromium		<b>✓</b>
Cis-1,2-Dichloroethene	✓	<b>✓</b>	Cumene	<b>✓</b>	
Cyclohexane	✓		Dichloromethane	<b>✓</b>	<b>✓</b>
Ethylbenzene	✓		Hexachlorobutadiene	<b>✓</b>	
Lead	✓		m-Dichlorobenzene	<b>✓</b>	
Mercury		<b>✓</b>	Methyl ethyl ketone	<b>✓</b>	<b>✓</b>
Methyl isobutyl ketone	✓	✓	Naphthalene	<b>✓</b>	
N-Nitrosodimethylamine		<b>✓</b>	PCBs		<b>✓</b>
p-Dichlorobenzene	✓		Phenol		<b>✓</b>
Selenium		<b>✓</b>	Styrene		<b>✓</b>
Tetrachloroethene	<b>✓</b>	<b>✓</b>	Toluene	✓	<b>✓</b>
trans-1,2-Dichloroethene	✓		Trichloroethene	✓	<b>✓</b>
Trichlorofluoromethane	✓		Trichloropropane, N.O.S.	✓	
Vinyl chloride	✓		Xylenes	✓	

SITE NAME: Perma-Fix of South Georgia (fka Chemical Conservation of

LOCATION: 1612 James P. Rodgers Circle

Valdosta, Lowndes County, GA 31601

Latitude 30 ° 47 ' 51 " N Longitude 83 ° 16 ' 51 " W

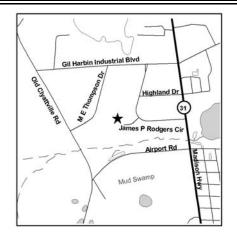
ACREAGE PARCEL NUMBER

**DATE LISTED** 6/29/1994

3.56 0126A 010

LAST KNOWN PROPERTY OWNER:

PERMA - Fix of South Georgia Inc. 1612 James P. Rodgers Circle Valdosta, GA 31601



#### STATUS OF CLEANUP ACTIVITIES:

Cleanup activities are being conducted for source materials, soil, and groundwater.

CLEANUP PRIORITY: The Director has designated this site as a Class IV

#### GA EPD DIRECTOR'S DETERMINATION REGARDING CORRECTIVE ACTION:

The Director has determined that this site requires corrective action.

# REGULATED SUBSTANCES RELEASED, AND THREATS TO HUMAN HEALTH AND ENVIRONMENT POSED BY THE RELEASE:

This site has a known release of Vinyl chloride in groundwater at levels exceeding the reportable quantity. No human exposure via drinking water is suspected from this release. The nearest drinking water well is between 0.5 and 1 miles from the area affected by the release.

Substance Name	GW Soil	Substance Name	GW Soil
1,1,1-Trichloroethane	<b>✓</b>	1,1-Dichloroethane	<b>~</b>
1,1-Dichloroethene		2,4,6-Trichlorophenol	
Benzene	<b>✓</b>	Butyl benzyl phthalate	
Dibutyl phthalate		Dichloromethane	
Dimethyl phthalate		Di-n-octyl phthalate	
Ethylbenzene		Isophorone	
Lead		Naphthalene	
Phenol		Tetrachloroethene	
Toluene		trans-1,2-Dichloroethene	
Trichloroethene		Vinyl chloride	

SITE NAME: U.S. Army Corps of Engineers Airstrip (current)

LOCATION: Corps Airport Road

Chattahoochee (FL), Decatur County, GA 32324

Latitude 30 ° 43 ' 56 " N Longitude 84 ° 49 ' 56 " W

ACREAGE PARCEL NUMBER

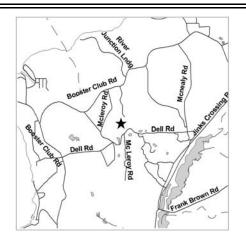
11

DATE LISTED

Map 16A, Parcel 41 6/29/1994

#### LAST KNOWN PROPERTY OWNER:

U.S. Army Corps of Engineers, Mobile District CESAM-OP-TR (Stanfield), P.O. Box 2288 Mobile, AL 36628



#### STATUS OF CLEANUP ACTIVITIES:

Investigations are being conducted to determine how much cleanup is necessary for source materials, soil, and groundwater.

CLEANUP PRIORITY: The Director has designated this site as a Class II

#### GA EPD DIRECTOR'S DETERMINATION REGARDING CORRECTIVE ACTION:

Pending

## REGULATED SUBSTANCES RELEASED, AND THREATS TO HUMAN HEALTH AND ENVIRONMENT POSED BY THE RELEASE:

This site has a known release of Dieldrin in groundwater at levels exceeding the reportable quantity. No human exposure via drinking water is suspected from this release. The nearest drinking water well is less than 0.5 miles from the area affected by the release.

This site has a known release of Dieldrin in soil at levels exceeding the reportable quantity. This site has limited access. The nearest resident individual is less than 300 feet from the area affected by the release.

Substance Name	GW Soil	Substance Name	GW Soil
Aldrin	<b>V</b>	alpha-Benzenehexachloride	
beta-Benzenehexachloride		DDD	
DDE		DDT	
delta-Benzenehexachloride	<b>~</b>	Dieldrin	
Endosulfan (alpha)	<b>~</b>	Endosulfan sulfate	
Endosulfan-II		Endrin	
Endrin aldehyde	<b>✓</b>	Heptachlor	
Heptachlor epoxide	<b>✓ ✓</b>	Lindane	
Methoxychlor	<b>✓</b>		

SITE NAME: Atlanta Gas Light Company - Savannah MGP Site LOCATION: Area West & SW of E. Bay St. & Gen. McIntosh Blvd.

Savannah, Chatham County, GA 31401

Latitude 32 ° 04 ' 41 " N Longitude 81 ° 05 ' 01 " W

ACREAGE PARCEL NUMBER

0.07 2-0005-06-027L 4.215 2-0005-06-0012 DATE LISTED

6/29/1994 6/29/1994

# Savannah River EBay St Bay St EPresident St

#### LAST KNOWN PROPERTY OWNER:

Randolph Street Development LLC 24 Abercorn St. Savannah, GA 31401 Atlanta Gas Light Co. P.O. Box 4569 - Location 1150 Atlanta, GA 30302-4569

#### STATUS OF CLEANUP ACTIVITIES:

Hazardous Site Response Act cleanup levels have been met for source materials and soil through institutional and engineering controls to eliminate or reduce present and future threats to human health and the environment. Cleanup activities are being conducted for groundwater.

CLEANUP PRIORITY: The Director has designated this site as a Class IV

#### GA EPD DIRECTOR'S DETERMINATION REGARDING CORRECTIVE ACTION:

The Director has determined that this site requires corrective action.

## REGULATED SUBSTANCES RELEASED, AND THREATS TO HUMAN HEALTH AND ENVIRONMENT POSED BY THE RELEASE:

This site has a known release of Benzo(a)pyrene in groundwater at levels exceeding the reportable quantity. No human exposure via drinking water is suspected from this release. The nearest drinking water well is between 0.5 and 1 miles from the area affected by the release.

This site has a known release of Benzo(a)pyrene in soil at levels exceeding the reportable quantity. This site has unlimited access. The nearest resident individual is less than 300 feet from the area affected by the release.

Substance Name	GW Soil	Substance Name	GW Soil
2,4-Dimethylphenol		2,4-Dinitrotoluene	<b>V</b>
2,6-Dinitrotoluene		2-Chloronaphthalene	
Acenaphthene	<b>✓</b>	Acenaphthylene	
Acetone		Anthracene	
Antimony		Arsenic	
Barium		Benzene	
Benzo(a)anthracene		Benzo(a)pyrene	
Benzo(b)fluoranthene	<b>✓</b>	Benzo(ghi)perylene	
Benzo(k)fluoranthene		bis(2-Ethylhexyl) phthalate	
Cadmium		Carbon disulfide	
Chloroform		Chromium	
Chrysene		Copper	
Cyanides (CN anion)		Dibenzo(a,h)anthracene	
Dichloromethane		Diethyl phthalate	
Ethylbenzene		Fluoranthene	
Fluorene		Heptachlor	<b>✓</b>
Indeno(1,2,3-cd)pyrene		Lead	

# GEORGIA ENVIRONMENTAL PROTECTION DIVISION HAZARDOUS SITE INVENTORY

Site Number 10128

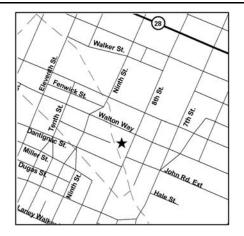
Mercury	<b>V</b>	Naphthalene	<b>V V</b>
Nickel		p-Cresol	
Phenanthrene		p-Nitrophenol	
Pyrene		Selenium	
Silver		Styrene	<b>✓ ✓</b>
Thallium		Toluene	<b>~</b>
Xylenes		Zinc	

SITE NAME: Atlanta Gas Light Company - Augusta MGP Site LOCATION: Walton Way & Eighth Street (807 8th Street)

Augusta, Richmond County, GA 30901

Latitude 33°28' 04" N Longitude 81°58' 11" W

ACREAGE	PARCEL NUMBER	DATE LISTED
0.06	046-4-189-00-0	11/23/1998
0.44	046-4-185-00-0	11/23/1998
0.63	047-3-327-02-0	11/23/1998
0.89	047-3-327-01-0	11/23/1998
2.28	047-3-225-00-0	11/23/1998



#### LAST KNOWN PROPERTY OWNER:

Atlanta Gas Light Company P.O. Box 4569 - Location 1313 Atlanta, GA 30302

EPD received notification of a release to the following property(s), and determined on the indicated date that the property should be sublisted as part of this site.

PARCEL NAME	ACREAGE	PARCEL NUMBER	DATE LISTED
First Union Tract A	1.63	046-2-102-03-0	4/18/2005
GBI-Eastern Regional Lab	0.48	047-3-362-00-0	11/23/1998

#### STATUS OF CLEANUP ACTIVITIES:

Hazardous Site Response Act cleanup levels have been met for source materials and soil through institutional and engineering controls to eliminate or reduce present and future threats to human health and the environment. Cleanup activities are being conducted for groundwater.

CLEANUP PRIORITY: The Director has designated this site as a Class V

#### GA EPD DIRECTOR'S DETERMINATION REGARDING CORRECTIVE ACTION:

The Director has determined that this site requires corrective action.

## REGULATED SUBSTANCES RELEASED, AND THREATS TO HUMAN HEALTH AND ENVIRONMENT POSED BY THE RELEASE:

This site has a known release of Benzo(a)pyrene in soil at levels exceeding the reportable quantity. This site has unlimited access. The nearest resident individual is less than 300 feet from the area affected by the release.

Substance Name	GW	Soil	Substance Name	GW	Soil
2,4-Dimethylphenol	<b>✓</b>	<b>✓</b>	2,4-Dinitrotoluene		<b>✓</b>
Acenaphthene	<b>✓</b>	<b>✓</b>	Acenaphthylene	$\checkmark$	<b>✓</b>
Acetone	✓	<b>✓</b>	Anthracene	<b>✓</b>	<b>✓</b>
Antimony		<b>✓</b>	Arsenic	<b>✓</b>	
Barium	<b>✓</b>		Benzene	$\checkmark$	<b>✓</b>
Benzo(a)anthracene	<b>✓</b>	<b>✓</b>	Benzo(a)pyrene		<b>✓</b>
Benzo(b)fluoranthene	✓	<b>✓</b>	Benzo(ghi)perylene	$\checkmark$	<b>✓</b>
Benzo(k)fluoranthene	✓	<b>✓</b>	Beryllium	$\checkmark$	
bis(2-Ethylhexyl) phthalate	<b>✓</b>		Cadmium	$\checkmark$	
Carbon disulfide	<b>✓</b>	<b>✓</b>	Chlorobenzene	$\checkmark$	
Chromium	✓		Chrysene	$\checkmark$	<b>✓</b>
Copper	<b>✓</b>		Cyanides (soluble salts and complexes) n.o.s.	$\checkmark$	<b>✓</b>

# GEORGIA ENVIRONMENTAL PROTECTION DIVISION HAZARDOUS SITE INVENTORY

Site Number 10132

Dibenzo(a,h)anthracene	<b>V V</b>	Dichloromethane	<b>V V</b>
Diethyl phthalate	<b>✓</b>	Ethylbenzene	
Fluoranthene	<b>✓</b> ✓	Fluorene	
Heptachlor		Indeno(1,2,3-cd)pyrene	
Lead		Lead	
Mercury		Naphthalene	
Nickel		o-Cresol	
PCBs		p-Chloroaniline	
p-Cresol		Phenanthrene	
Phenol		Pyrene	
Selenium	<b>✓</b>	Styrene	
Thallium		Toluene	
Xylenes	<b>~</b>	Zinc	

SITE NAME: Chemical Specialties, Inc (CSI)

**LOCATION:** 1219 Old Clyattville Road

Valdosta, Lowndes County, GA 31601

Latitude 30 ° 48 ' 35 " N Longitude 83 ° 17 ' 15 " W

ACREAGE PARCEL NUMBER

6.56

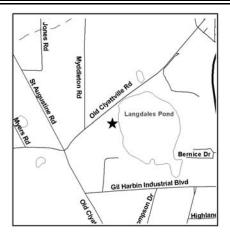
DATE LISTED

6/29/1994

LAST KNOWN PROPERTY OWNER:

0121D 022

Albemarle Corporation 451 Florida Street Baton Rouge, LA 70801-1765



#### STATUS OF CLEANUP ACTIVITIES:

Cleanup activities are being conducted for source materials, soil, and groundwater.

CLEANUP PRIORITY: The Director has designated this site as a Class IV

#### GA EPD DIRECTOR'S DETERMINATION REGARDING CORRECTIVE ACTION:

The Director has determined that this site requires corrective action.

# REGULATED SUBSTANCES RELEASED, AND THREATS TO HUMAN HEALTH AND ENVIRONMENT POSED BY THE RELEASE:

This site has a known release of Arsenic in groundwater at levels exceeding the reportable quantity. No human exposure via drinking water is suspected from this release. The nearest drinking water well is less than 0.5 miles from the area affected by the release.

This site has a known release of Arsenic in soil at levels exceeding the reportable quantity. This site has limited access. The nearest resident individual is between 301 and 1000 feet from the area affected by the release.

Substance Name	GW Soil	Substance Name	GW Soil
Arsenic	<b>✓</b>	Barium	
Chromium	<b>✓</b>	Copper	
Zinc			

SITE NAME: Monroe Auto Equipment Company (Tenneco)

200 McIntyre Drive LOCATION:

Hartwell, Hart County, GA 30643

Latitude 34 ° 21 ' 14 " N Longitude 82 ° 56 ' 35 " W

PARCEL NUMBER **ACREAGE** 

**DATE LISTED** 6/29/1994

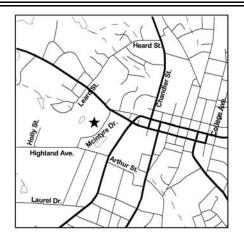
25.3 I56B 019 30.4 157C 003 6/29/1994

#### LAST KNOWN PROPERTY OWNER:

Tenneco, Inc.

500 North Field Drive

Lake Forest, IL 60045-2595



#### STATUS OF CLEANUP ACTIVITIES:

Cleanup activities are being conducted for source materials, soil, and groundwater.

CLEANUP PRIORITY: The Director has designated this site as a Class V

#### GA EPD DIRECTOR'S DETERMINATION REGARDING CORRECTIVE ACTION:

The Director has determined that this site requires corrective action.

#### REGULATED SUBSTANCES RELEASED, AND THREATS TO HUMAN HEALTH AND ENVIRONMENT POSED BY THE RELEASE:

This site has a known release of Trichloroethene in groundwater at levels exceeding the reportable quantity. This release has resulted in known human exposure greater than or equal to the MCL for Trichloroethene.

This site has a known release of Vinyl chloride in soil at levels exceeding the reportable quantity. This site has limited access. The nearest resident individual is between 301 and 1000 feet from the area affected by the release.

Substance Name	GW Soil	Substance Name	GW Soil
1,1,1-Trichloroethane	<b>~</b>	1,1-Dichloroethane	<b>✓ ✓</b>
1,1-Dichloroethene		1,2-Dichloroethane	<b>✓</b> □
Cis-1,2-Dichloroethene		Tetrachloroethene	<b>✓</b> □
Trichloroethene		Vinyl chloride	<b>✓ ✓</b>

**SITE NAME:** Monsanto Chemical Company - (former NPL Site)

LOCATION: 1610 Marvin Griffin Road

Augusta, Richmond County, GA 30906

Latitude 33 ° 23 ' 27 " N Longitude 81 ° 59 ' 26 " W

ACREAGE PARCEL NUMBER

DATE LISTED

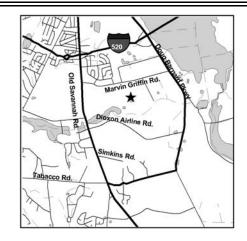
40.13 134-0-008-00-0

6/29/1994

#### LAST KNOWN PROPERTY OWNER:

Prayon Inc.

1610 Marvin Griffin Rd. Augusta, Ga 30906



#### STATUS OF CLEANUP ACTIVITIES:

Cleanup activities are being conducted for source materials, soil, and groundwater.

CLEANUP PRIORITY: The Director has designated this site as a Class IV

#### GA EPD DIRECTOR'S DETERMINATION REGARDING CORRECTIVE ACTION:

The Director has determined that this site requires corrective action.

# REGULATED SUBSTANCES RELEASED, AND THREATS TO HUMAN HEALTH AND ENVIRONMENT POSED BY THE RELEASE:

This site has a known release of Arsenic in groundwater at levels exceeding the reportable quantity. No human exposure via drinking water is suspected from this release. The nearest drinking water well is between 1 and 2 miles from the area affected by the release.

Substance Name	GW Soil Substance Name	GW Soil
Arsenic	<b>✓</b> □	

**SITE NAME:** York Casket Hardware (fka Piedmont Metals)

**LOCATION:** 506 Maltbie Street

Lawrenceville, Gwinnett County, GA 30046

Latitude 33 ° 57 ' 53 " N Longitude 84 ° 00 ' 01 " W

ACREAGE PARCEL NUMBER

15.321

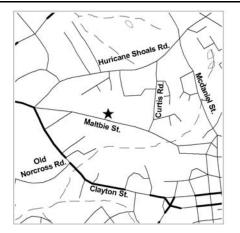
DATE LISTED

6/29/1994



Matthews International Corporation Two North Shore Center Pittsburgh, PA 15212

R5144 050A



#### STATUS OF CLEANUP ACTIVITIES:

Cleanup activities are being conducted for source materials, soil, and groundwater.

CLEANUP PRIORITY: The Director has designated this site as a Class IV

#### GA EPD DIRECTOR'S DETERMINATION REGARDING CORRECTIVE ACTION:

The Director has determined that this site requires corrective action.

# REGULATED SUBSTANCES RELEASED, AND THREATS TO HUMAN HEALTH AND ENVIRONMENT POSED BY THE RELEASE:

This site has a known release of Nickel in groundwater at levels exceeding the reportable quantity. No human exposure via drinking water is suspected from this release. The nearest drinking water well is between 1 and 2 miles from the area affected by the release.

This site has a known release of Nickel in soil at levels exceeding the reportable quantity. This site has limited access. The nearest resident individual is between 301 and 1000 feet from the area affected by the release.

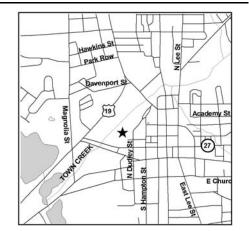
Substance Name	GW Soil	Substance Name	GW Soil
1,1,1-Trichloroethane	<b>✓</b> ✓	Barium	
Cis-1,2-Dichloroethene	<b>✓</b>	Copper	
Cyanides (soluble salts and complexes) n.o.s.	<b>~</b>	Nickel	<b>✓</b>
Silver		Tetrachloroethene	<b>✓</b>
Trichloroethene	<b>~</b>	Zinc	<b>✓ ✓</b>
			·

SITE NAME: 304 N Dudley Street Site LOCATION: 304 N Dudley Street

Americus, Sumter County, GA 31709

Latitude 32 ° 04 ' 29 " N Longitude 84 ° 14 ' 18 " W

ACREAGE	PARCEL NUMBER	DATE LISTED
1.11	Norfolk Southern R/W	6/29/1994
5.7	Parcel 5-1-4	6/29/1994
0.46	Parcel 5-3-10	6/29/1994
0.37	Parcel 5-3-9	6/29/1994
1.35	Parcel 5-3-2	6/29/1994



#### LAST KNOWN PROPERTY OWNER:

William Herrin

410 District Line Road Americus, GA 31709

William Herrin

Bill Herrin Plumbing Co., PO Box 6855

Americus, GA 31709

Norfolk Southern Railway Company 1200 Peachtree Street, NE, Box 13 Atlanta, Georgia 30309

John Beaver

129 E. Shore Ave. Americus, GA 31719

#### STATUS OF CLEANUP ACTIVITIES:

Cleanup activities are being conducted for source materials and groundwater. Hazardous Site Response Act cleanup levels have been met for soil.

CLEANUP PRIORITY: The Director has designated this site as a Class V

#### GA EPD DIRECTOR'S DETERMINATION REGARDING CORRECTIVE ACTION:

The Director has determined that this site requires corrective action.

# REGULATED SUBSTANCES RELEASED, AND THREATS TO HUMAN HEALTH AND ENVIRONMENT POSED BY THE RELEASE:

This site has a known release of Benzo(a)pyrene in groundwater at levels exceeding the reportable quantity. No human exposure via drinking water is suspected from this release. The nearest drinking water well is between 0.5 and 1 miles from the area affected by the release.

Substance Name	GW	Soil	Substance Name	GW	Soil
2,4-Dimethylphenol	<b>✓</b>		Acenaphthene	<b>✓</b>	<b>✓</b>
Acenaphthylene	✓	<b>✓</b>	Anthracene	<b>✓</b>	<b>✓</b>
Arsenic	✓	<b>✓</b>	Barium	<b>✓</b>	<b>✓</b>
Benzene	✓	<b>✓</b>	Benzo(a)anthracene	<b>✓</b>	<b>✓</b>
Benzo(a)pyrene	✓	<b>✓</b>	Benzo(b)fluoranthene	<b>✓</b>	<b>✓</b>
Benzo(ghi)perylene	✓	<b>✓</b>	Benzo(k)fluoranthene		<b>✓</b>
Cadmium	<b>✓</b>	<b>✓</b>	Chromium	<b>✓</b>	<b>✓</b>
Chrysene	✓	<b>✓</b>	Cyanides (soluble salts and complexes) n.o.s.	<b>✓</b>	
Dibenzo(a,h)anthracene		<b>✓</b>	Ethylbenzene	<b>✓</b>	<b>✓</b>
Fluoranthene	✓	<b>✓</b>	Fluorene	<b>✓</b>	<b>✓</b>
Indeno(1,2,3-cd)pyrene	✓	<b>✓</b>	Lead	<b>✓</b>	<b>✓</b>
Mercury	✓	<b>✓</b>	Naphthalene	<b>✓</b>	<b>✓</b>
Phenanthrene	<b>✓</b>	✓	Pyrene	<b>~</b>	<b>✓</b>

# GEORGIA ENVIRONMENTAL PROTECTION DIVISION HAZARDOUS SITE INVENTORY

Site Number 10139

✓ ✓ Toluene	<b>V V</b>
	<ul><li>✓ ✓ Toluene</li><li>✓ ✓</li></ul>

SITE NAME: Union Timber LOCATION: US Route 84

Homerville, Clinch County, GA 31634

Latitude 31 ° 01 ' 47 " N Longitude 82 ° 45 ' 59 " W

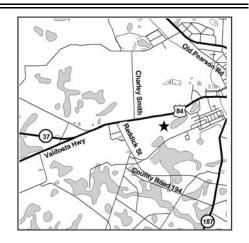
ACREAGE PARCEL NUMBER

DATE LISTED 6/29/1994 6/29/1994

28.03 063 063D 34.29 063 059

#### LAST KNOWN PROPERTY OWNER:

Estate of Alex K. Sessoms P.O. Box 238 Homerville, GA 31634



#### STATUS OF CLEANUP ACTIVITIES:

Cleanup activities are being conducted for source materials and soil. Investigations are being conducted to determine how much cleanup is necessary for groundwater.

CLEANUP PRIORITY: The Director has designated this site as a Class I

#### GA EPD DIRECTOR'S DETERMINATION REGARDING CORRECTIVE ACTION:

The Director has determined that this site requires corrective action.

# REGULATED SUBSTANCES RELEASED, AND THREATS TO HUMAN HEALTH AND ENVIRONMENT POSED BY THE RELEASE:

This site has a known release of 2,4,5-Trichlorophenol in groundwater at levels exceeding the reportable quantity. This release has resulted in known human exposure, with no MCL having been established for 2,4,5-Trichlorophenol.

This site has a known release of Dibenzo(a,h)anthracene in soil at levels exceeding the reportable quantity. This site has unlimited access. The nearest resident individual is between 301 and 1000 feet from the area affected by the release.

Substance Name	GW Soil	Substance Name	GW Soil
2,4,5-Trichlorophenol		2,4-Dimethylphenol	<b>~</b>
Acenaphthene		Benzo(a)anthracene	
Benzo(a)anthracene		Benzo(a)pyrene	
Benzo(k)fluoranthene		Chrysene	
Dibenzo(a,h)anthracene		Fluoranthene	
Fluorene		Formaldehyde	
Indeno(1,2,3-cd)pyrene		m-Cresol	
Naphthalene		p-Cresol	
Pyrene	<b>✓</b>	Zinc	<b>✓</b> □

SITE NAME: Southern States LOCATION: 30 Georgia Ave.

Hampton, Henry County, GA 30228

Latitude  $33^{\circ}23'09"N$  Longitude  $84^{\circ}17'24"W$ 

ACREAGE PARCEL NUMBER

DATE LISTED

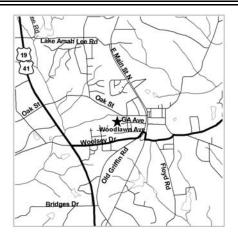
0 29.31

H03-05010000

6/30/1997

#### LAST KNOWN PROPERTY OWNER:

Southern States, LLC 30 Georgia Ave. Hampton, GA 30228



EPD received notification of a release to the following property(s), and determined on the indicated date that the property should be sublisted as part of this site.

PARCEL NAME	ACREAGE	PARCEL NUMBER	DATE LISTED
Hampton Ridge Subdivision	13.8	022-01-060-000	6/30/1997
Tri-County Subdivision	37.71	008-01-001-000	6/30/1997

#### STATUS OF CLEANUP ACTIVITIES:

Cleanup activities are being conducted for source materials, soil, and groundwater.

**CLEANUP PRIORITY:** The Director has designated this site as a Class V

#### GA EPD DIRECTOR'S DETERMINATION REGARDING CORRECTIVE ACTION:

The Director has determined that this site requires corrective action.

# REGULATED SUBSTANCES RELEASED, AND THREATS TO HUMAN HEALTH AND ENVIRONMENT POSED BY THE RELEASE:

This site has a known release of Vinyl chloride in groundwater at levels exceeding the reportable quantity. No human exposure via drinking water is suspected from this release. The nearest drinking water well is less than 0.5 miles from the area affected by the release.

Substance Name	GW Soil	Substance Name	GW Soil
1,1,1-Trichloroethane	<b>V</b>	1,1,2-Trichloroethane	<b>✓</b> □
1,1-Dichloroethane	<b>~</b>	1,1-Dichloroethene	
1,2-Dichloropropane	<b>~</b>	Acetone	
Carbon disulfide	<b>✓</b>	Carbon tetrachloride	
Chloroethane		Chloroform	
Cis-1,2-Dichloroethene	<b>~</b>	Tetrachloroethene	
Toluene	<b>~</b>	trans-1,2-Dichloroethene	
Trichloroethene	<b>~</b>	Vinyl chloride	
Xylenes	<b>✓</b>		

SITE NAME: So Green Waste Pile Highland Avenue LOCATION:

Tifton, Tift County, GA 31794

Latitude 31 ° 26 ' 32 " N Longitude 83 ° 30 ' 38 " W

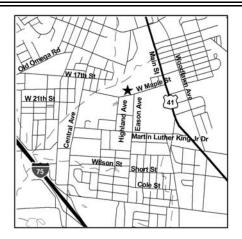
PARCEL NUMBER **ACREAGE** 

**DATE LISTED** T045 149 6/29/1994

#### LAST KNOWN PROPERTY OWNER:

Aries Alpha, Inc. PO Box 1733 Tifton, GA 31793-1733

3



#### STATUS OF CLEANUP ACTIVITIES:

Cleanup activities are being conducted for source materials, soil, and groundwater.

CLEANUP PRIORITY: The Director has designated this site as a Class IV

#### GA EPD DIRECTOR'S DETERMINATION REGARDING CORRECTIVE ACTION:

The Director has determined that this site requires corrective action.

#### REGULATED SUBSTANCES RELEASED, AND THREATS TO HUMAN HEALTH AND ENVIRONMENT POSED BY THE RELEASE:

This site has a known release of Cadmium in groundwater at levels exceeding the reportable quantity. No human exposure via drinking water is suspected from this release. The nearest drinking water well is between 1 and 2 miles from the area affected by the release.

This site has a known release of Cadmium in soil at levels exceeding the reportable quantity. This site has unlimited access. The nearest resident individual is between 301 and 1000 feet from the area affected by the release.

Substance Name	GW	Soil	Substance Name	GW Soil
Acetone		<b>~</b>	Arsenic	
Barium	✓	<b>✓</b>	Benzo(a)anthracene	
Benzo(a)pyrene		✓	Benzo(b)fluoranthene	
Beryllium		<b>✓</b>	bis(2-Ethylhexyl) phthalate	
Cadmium	✓	<b>✓</b>	Chromium	<b>✓ ✓</b>
Chrysene		<b>✓</b>	Cis-1,2-Dichloroethene	<b>~</b>
Dibenzo(a,h)anthracene		<b>✓</b>	Dichloroethylene, N.O.S.	
Dichloromethane		<b>✓</b>	Fluoranthene	
Indeno(1,2,3-cd)pyrene		<b>✓</b>	Lead	
Mercury	✓	<b>✓</b>	Phenanthrene	
Pyrene		<b>✓</b>	Selenium	
Silver		<b>✓</b>	Tetrachloroethene	
Thallium		<b>✓</b>	Trichloroethene	
Vinyl chloride	✓			

SITE NAME: Parramore Fertilizer LOCATION: Highland Avenue

Tifton, Tift County, GA 31794

Latitude 31 ° 26 ' 25 " N Longitude 83 ° 30 ' 45 " W

ACREAGE PARCEL NUMBER

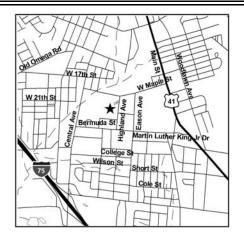
**DATE LISTED** 6/29/1994

LAST KNOWN PROPERTY OWNER:

T046 001

Herman Parramore, Jr. 200 Doraul Street Franklin, NC 28734

9.65



#### STATUS OF CLEANUP ACTIVITIES:

Investigations are being conducted to determine how much cleanup is necessary for source materials, soil, and groundwater.

CLEANUP PRIORITY: The Director has designated this site as a Class II

#### GA EPD DIRECTOR'S DETERMINATION REGARDING CORRECTIVE ACTION:

Pending

# REGULATED SUBSTANCES RELEASED, AND THREATS TO HUMAN HEALTH AND ENVIRONMENT POSED BY THE RELEASE:

This site has a known release of Lead in soil at levels exceeding the reportable quantity. This site has unlimited access. The nearest resident individual is less than 300 feet from the area affected by the release.

Substance Name	GW Soil	Substance Name	GW Soi
1,2,4-Trichlorobenzene		1,2-Dichlorobenzene	
2,4-Dichlorophenol		2,4-Dichlorophenoxyacetic acid, salts and esters	
Acenaphthylene		Aldrin	
alpha-Benzenehexachloride		Anthracene	
Arsenic		Benzo(a)anthracene	
Benzo(b)fluoranthene		Benzo(k)fluoranthene	
Benzoic acid		Beryllium	
oeta-Benzenehexachloride		bis(2-Ethylhexyl) phthalate	
Butyl benzyl phthalate		Cadmium	<b>V</b>
Chlordane		Chromium	
Cis-1,2-Dichloroethene		DDD	
DDE		DDT	
delta-Benzenehexachloride		Dichloroethylene, N.O.S.	
Dieldrin		Endosulfan (mixed isomers)	
Endosulfan sulfate		Endrin	
Endrin aldehyde		Fluoranthene	
Heptachlor		Isodrin	
Kepone		Lead	
Lindane		m-Dichlorobenzene	
Mercury		Methoxychlor	
Naphthalene		Nickel	
N-Nitrosodiphenylamine		p-Dichlorobenzene	
Phenanthrene		Pyrene	
Selenium		Thallium	

# GEORGIA ENVIRONMENTAL PROTECTION DIVISION HAZARDOUS SITE INVENTORY

Site Number 10143

Toxaphene	Trichloroethene	<b>✓</b>
Vinyl chloride		

SITE NAME: LCP Chemicals - NPL Site LOCATION: 4125 & 4375 Ross Road

Brunswick, Glynn County, GA 31520

Latitude 31 ° 11 ' 01 " N Longitude 81 ° 30 ' 39 " W

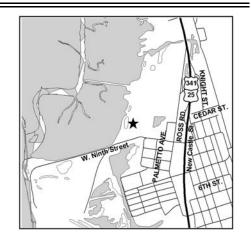
ACREAGE PARCEL NUMBER

DATE LISTED

17.59 03-08936 750.9 03-04612 6/29/1994 6/29/1994

#### LAST KNOWN PROPERTY OWNER:

Honeywell International 101 Columbia Road, P.O. Box 1139 Morristown, NJ 07962



#### STATUS OF CLEANUP ACTIVITIES:

Cleanup activities are being conducted for source materials, soil, and groundwater.

CLEANUP PRIORITY: The Director has designated this site as a Class I

#### GA EPD DIRECTOR'S DETERMINATION REGARDING CORRECTIVE ACTION:

The Director has determined that this site requires corrective action.

# REGULATED SUBSTANCES RELEASED, AND THREATS TO HUMAN HEALTH AND ENVIRONMENT POSED BY THE RELEASE:

This site has a known release of Mercury in groundwater at levels exceeding the reportable quantity. No human exposure via drinking water is suspected from this release. The nearest drinking water well is between 0.5 and 1 miles from the area affected by the release.

This site has a known release of PCBs in soil at levels exceeding the reportable quantity. This site has limited access. The nearest resident individual is between 1001 and 3000 feet from the area affected by the release. Releases of Mercury and PCBs at this site have caused bioaccumulation in fish and shellfish that has resulted in the need to recommend that human consumption be limited. A cleanup and investigation have been initiated at this site, pursuant to a CERCLA 106 removal order issued by USEPA. The site is listed on the National Priority List.

Substance Name	GW Soil	Substance Name	GW Soil
Barium		Chloroform	
Chromium		Dieldrin	
Ethylbenzene		Hexachlorobenzene	
Hexachloroethane		Lead	
Mercury	<b>✓</b>	Naphthalene	
PCBs		Pentachlorophenol	
Silver		Tetrachloroethene	
Toluene		Trichloroethene	
Xylenes			

SITE NAME: Olin Corporation

2402 Doug Barnard Pkwy LOCATION:

Augusta, Richmond County, GA 30906

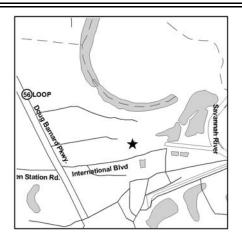
Latitude 33 ° 20 ' 41 " N Longitude 81 ° 57 ' 00 " W

**ACREAGE** PARCEL NUMBER 270.98

400-0-017-00-0 6/29/1994

#### LAST KNOWN PROPERTY OWNER:

Olin Corporation 490 Stuart Road Cleveland, TN 37312



#### STATUS OF CLEANUP ACTIVITIES:

Cleanup activities are being conducted for source materials, soil, and groundwater.

CLEANUP PRIORITY: The Director has designated this site as a Class IV

#### GA EPD DIRECTOR'S DETERMINATION REGARDING CORRECTIVE ACTION:

The Director has determined that this site requires corrective action.

#### REGULATED SUBSTANCES RELEASED, AND THREATS TO HUMAN HEALTH AND ENVIRONMENT POSED BY THE RELEASE:

This site has a known release of Mercury in groundwater at levels exceeding the reportable quantity. No human exposure via drinking water is suspected from this release. The nearest drinking water well is between 1 and 2 miles from the area affected by the release.

**DATE LISTED** 

Substance Name	GW Soil Substance Name	GW Soil
Mercury	<b>✓ ✓</b>	

OM 0 - 11

SITE NAME: Air Force Plant 6
LOCATION: 86 South Cobb Drive

Marietta, Cobb County, GA 30063

Latitude 33 ° 54 ' 23 " N Longitude 84 ° 30 ' 48 " W

ACREAGE PARCEL NUMBER

DATE LISTED

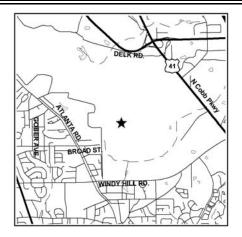
440 NONE 6/29/1994

#### LAST KNOWN PROPERTY OWNER:

USAF; WNVR Bldg 8; Attn: Tim L. Clendenin

1801 10th Street, Suite 2

Wright Patterson AFB, OH 45433-7626



#### STATUS OF CLEANUP ACTIVITIES:

Cleanup activities are being conducted for source materials, soil, and groundwater.

CLEANUP PRIORITY: The Director has designated this site as a Class IV

#### GA EPD DIRECTOR'S DETERMINATION REGARDING CORRECTIVE ACTION:

The Director has determined that this site requires corrective action.

# REGULATED SUBSTANCES RELEASED, AND THREATS TO HUMAN HEALTH AND ENVIRONMENT POSED BY THE RELEASE:

This site has a known release of Lead in groundwater at levels exceeding the reportable quantity. No human exposure via drinking water is suspected from this release. The nearest drinking water well is between 0.5 and 1 miles from the area affected by the release.

Substance Name	GW	Soil	Substance Name	GW Soil
1,1,1-Trichloroethane	<b>✓</b>		1,1-Dichloroethane	<b>✓</b>
1,2-Dichloroethane	✓		alpha-Benzenehexachloride	
Arsenic	✓	<b>✓</b>	Barium	<b>✓</b>
Benzene	✓		Beryllium	
bis(2-Ethylhexyl) phthalate	<b>✓</b>	<b>✓</b>	Cadmium	<b>✓</b>
Chlorobenzene	✓		Chloroform	
Chromium	<b>✓</b>	<b>✓</b>	Cis-1,2-Dichloroethene	
Copper	✓		Dibutyl phthalate	
Dichlorobenzene, N.O.S.	✓		Dichlorobromomethane	
Dichloromethane	<b>✓</b>		Dieldrin	
Ethylbenzene	<b>✓</b>		Lead	<b>✓</b>
Mercury	<b>✓</b>		Methoxychlor	
Methyl ethyl ketone		<b>✓</b>	Naphthalene	
Nickel	✓	<b>✓</b>	p-Dichlorobenzene	
p-Dioxane	<b>✓</b>		Selenium	
Silvex	✓		Tetrachloroethene	
Toluene	✓		Trichloroethene	
Vinyl chloride	✓		Xylenes	

SITE NAME: Ashland Chemical Company 4550-B Northeast Expressway

18 318 03 004

Doraville, Dekalb County, GA 30340

Latitude 33 ° 54 ' 18 " N Longitude 84 ° 14 ' 34 " W

ACREAGE PARCEL NUMBER

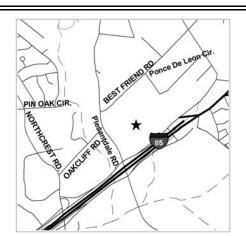
12.36

DATE LISTED

6/29/1994



Nexeo Solutions LLC 5200 Blazer Parkway DS-4 Dublin, OH 43017



#### STATUS OF CLEANUP ACTIVITIES:

Cleanup activities are being conducted for source materials, soil, and groundwater.

CLEANUP PRIORITY: The Director has designated this site as a Class IV

#### GA EPD DIRECTOR'S DETERMINATION REGARDING CORRECTIVE ACTION:

The Director has determined that this site requires corrective action.

# REGULATED SUBSTANCES RELEASED, AND THREATS TO HUMAN HEALTH AND ENVIRONMENT POSED BY THE RELEASE:

This site has a known release of Tetrachloroethene in soil at levels exceeding the reportable quantity. This site has limited access. The nearest resident individual is between 301 and 1000 feet from the area affected by the release.

Substance Name	GW	Soil	Substance Name	GW Soil
1,1,1-Trichloroethane	<b>✓</b>	<b>✓</b>	1,1,2-Trichloroethane	
1,1-Dichloroethane	<b>✓</b>	<b>✓</b>	1,1-Dichloroethene	<b>✓</b>
1,2-Dichlorobenzene	<b>✓</b>	✓	1,2-Dichloroethane	<b>✓</b>
Acetone		<b>✓</b>	Benzene	<b>✓</b>
Benzyl chloride		<b>✓</b>	Bromoform	
Carbon disulfide		<b>✓</b>	Chlorobenzene	
Chloroform		<b>✓</b>	Chromium	<b>✓</b>
Cis-1,2-Dichloroethene	<b>~</b>		Dichloromethane	<b>✓</b>
Ethylbenzene	<b>~</b>	<b>✓</b>	Lead	
m-Dichlorobenzene		<b>✓</b>	Methyl ethyl ketone	
Methyl isobutyl ketone		<b>✓</b>	Methylene bromide	
p-Dichlorobenzene		<b>✓</b>	Tetrachloroethene	<b>✓</b>
Toluene	<b>✓</b>	<b>✓</b>	trans-1,2-Dichloroethene	<b>✓ ✓</b>
Trichloroethene	<b>✓</b>		Trichlorofluoromethane	
Vinyl chloride	<b>~</b>	<b>✓</b>	Xylenes	<b>✓ ✓</b>

**SITE NAME:** Signal Energy Holdings (Former Young Refining)

LOCATION: 7982 Huey Road

Douglasville, Douglas County, GA 30134

Latitude 33 ° 45 ' 47 " N Longitude 84 ° 43 ' 52 " W

ACREAGE	PARCEL NUMBER	DATE LISTED
2	07431820009	6/29/1994
8.92	07431820006	6/29/1994
9	07431820007	6/29/1994
17.25	0825182B015	6/29/1994
4.85	0825182B002	6/29/1994



#### LAST KNOWN PROPERTY OWNER:

Signal Energy Holdings Corp

P.O. Box 796

Douglasville, GA 30133

Young Refining Corp.

7982 Huey Rd

Douglasville, GA 30134

#### STATUS OF CLEANUP ACTIVITIES:

Cleanup activities are being conducted for source materials, soil, and groundwater.

CLEANUP PRIORITY: The Director has designated this site as a Class IV

#### GA EPD DIRECTOR'S DETERMINATION REGARDING CORRECTIVE ACTION:

The Director has determined that this site requires corrective action.

# REGULATED SUBSTANCES RELEASED, AND THREATS TO HUMAN HEALTH AND ENVIRONMENT POSED BY THE RELEASE:

This site has a known release of Benzene in groundwater at levels exceeding the reportable quantity. No human exposure via drinking water is suspected from this release. The nearest drinking water well is less than 0.5 miles from the area affected by the release.

This site has a known release of Lead in soil at levels exceeding the reportable quantity. This site has limited access. The nearest resident individual is between 301 and 1000 feet from the area affected by the release.

Substance Name	GW Soil	Substance Name	GW Soil
1,1,1-Trichloroethane	<b>✓</b>	1,1-Dichloroethane	<b>~</b>
1,1-Dichloroethene		1,1-Dichloropropane	
1,2-Dichlorobenzene	<b>✓</b>	1,2-Dichloroethane	
1,2-Dichloropropane	<b>✓</b>	2,4-Dimethylphenol	
Acetone		Acetonitrile	
Barium		Benzene	
Benzo(a)pyrene		Chlorobenzene	
Chromium		Chrysene	
Cis-1,2-Dichloroethene		Cumene	
Dichloromethane		Dichloropropene, NOS	
Dioxin		Ethylbenzene	
Isophorone		Lead	
m-Dichlorobenzene		Methyl ethyl ketone	
Methyl isobutyl ketone		Naphthalene	
p-Dichlorobenzene		Tetrachloroethene	

# GEORGIA ENVIRONMENTAL PROTECTION DIVISION HAZARDOUS SITE INVENTORY

Site Number 10151

Toluene	<b>V</b>	Trichloroethene	<b>✓</b>
Xylenes	<b>✓</b> □	Zinc	
			<u>.</u>

SITE NAME: Peach Metal Industries

**LOCATION:** Boy Scout Road at Juniper Creek Road

Byron, Peach County, GA 31008

Latitude 32 ° 40 ' 28 " N Longitude 83 ° 45 ' 54 " W

ACREAGE PARCEL NUMBER

9

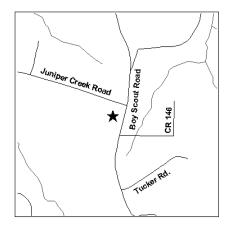
DATE LISTED

6/29/1994

LAST KNOWN PROPERTY OWNER:

055A 008

Southern Equipment LLC PO Box 26549 Macon, GA 31221



#### STATUS OF CLEANUP ACTIVITIES:

Hazardous Site Response Act cleanup levels have been met for source materials and soil. Cleanup activities are being conducted for groundwater.

CLEANUP PRIORITY: The Director has designated this site as a Class I

#### GA EPD DIRECTOR'S DETERMINATION REGARDING CORRECTIVE ACTION:

The Director has determined that this site requires corrective action.

## REGULATED SUBSTANCES RELEASED, AND THREATS TO HUMAN HEALTH AND ENVIRONMENT POSED BY THE RELEASE:

This site has a known release of Cadmium in groundwater at levels exceeding the reportable quantity. No human exposure via drinking water is suspected from this release. The nearest drinking water well is less than 0.5 miles from the area affected by the release.

This site has a known release of Cadmium in soil at levels exceeding the reportable quantity. This site has unlimited access. The nearest resident individual is less than 300 feet from the area affected by the release.

GW Soil	Substance Name	GW Soil
<b>✓</b>	Cadmium	<b>V</b>
<b>✓</b>	Copper	
	Lead	
<b>✓</b>	Nickel	
<b>✓</b>	Zinc	
	✓ □ ✓ □ ✓ □ ✓ □ ✓ □ ✓ □ ✓ □ ✓ □ ✓ □ ✓ □	Cadmium Copper Lead Nickel

SITE NAME: Atlanta Gas Light Company - Athens MGP Site

LOCATION: 775 E. Broad Street

Athens, Clarke County, GA 30601

Latitude 33 ° 57 ' 40 " N Longitude 83 ° 22 ' 19 " W

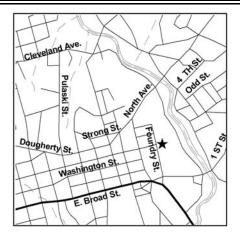
ACREAGE PARCEL NUMBER

DATE LISTED

6.6 171B2A008 6/29/1994

#### LAST KNOWN PROPERTY OWNER:

Unified Government of Athens Clarke County 301 College Ave Athens, GA 30601



#### STATUS OF CLEANUP ACTIVITIES:

Hazardous Site Response Act cleanup levels have been met for source materials and soil. Cleanup activities are being conducted for groundwater.

CLEANUP PRIORITY: The Director has designated this site as a Class V

#### GA EPD DIRECTOR'S DETERMINATION REGARDING CORRECTIVE ACTION:

The Director has determined that this site requires corrective action.

## REGULATED SUBSTANCES RELEASED, AND THREATS TO HUMAN HEALTH AND ENVIRONMENT POSED BY THE RELEASE:

This site has a known release of Nickel in groundwater at levels exceeding the reportable quantity. No human exposure via drinking water is suspected from this release. The nearest drinking water well is between 2 and 3 miles from the area affected by the release.

This site has a known release of Benzo(a)pyrene in soil at levels exceeding the reportable quantity. This site has unlimited access. The nearest resident individual is between 301 and 1000 feet from the area affected by the release.

Substance Name	GW Soil	Substance Name	GW Soil
2,4-Dimethylphenol	<b>V</b>	2,4-Dinitrotoluene	
2,6-Dinitrotoluene		Acenaphthylene	<b>V</b>
Acetone	<b>✓</b>	Anthracene	
Arsenic		Barium	
Benzene	<b>✓</b>	Benzo(a)anthracene	
Benzo(a)pyrene		Benzo(b)fluoranthene	
Benzo(ghi)perylene		Benzo(k)fluoranthene	
Beryllium		bis(2-Ethylhexyl) phthalate	
Chloroform	<b>✓</b> □	Chromium	<b>~</b>
Chrysene		Copper	<b>~</b>
Dibenzo(a,h)anthracene		Dichloromethane	<b>✓ ✓</b>
Ethylbenzene	<b>✓</b>	Fluoranthene	<b>~</b>
Fluorene	<b>✓</b>	Indeno(1,2,3-cd)pyrene	
Lead	<b>✓</b>	Naphthalene	<b>V</b>
Nickel	<b>✓</b>	Nitrobenzene	<b>~</b>
o-Cresol	<b>✓</b>	p-Cresol	<b>~</b>
Phenanthrene	<b>✓</b>	Phenol	
Pyrene		Selenium	<b>~</b>
Styrene		Toluene	
Xylenes	<b>✓</b>	Zinc	<b>~</b>

SITE NAME: Douglas & Lomason Company

**LOCATION:** 317 Temple Avenue

Newnan, Coweta County, GA 30263

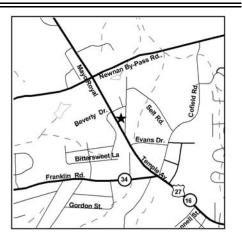
Latitude  $33^{\circ}23'30"N$  Longitude  $84^{\circ}49'22"W$ 

ACREAGE PARCEL NUMBER 0.74 062 5060 015 DATE LISTED 6/29/1994 6/29/1994 6/29/1994

0.5 062 5060 017 3.5 062 5060 018

#### LAST KNOWN PROPERTY OWNER:

Douglas & Lomason Company, c/o Magna Seating Systems 39600 Lewis Drive Novi, Michigan 48377



#### STATUS OF CLEANUP ACTIVITIES:

Cleanup activities are being conducted for source materials, soil, and groundwater.

CLEANUP PRIORITY: The Director has designated this site as a Class V

#### GA EPD DIRECTOR'S DETERMINATION REGARDING CORRECTIVE ACTION:

The Director has determined that this site requires corrective action.

# REGULATED SUBSTANCES RELEASED, AND THREATS TO HUMAN HEALTH AND ENVIRONMENT POSED BY THE RELEASE:

This site has a known release of 1,1-Dichloroethene in groundwater at levels exceeding the reportable quantity. This release has resulted in known human exposure greater than or equal to the MCL for 1,1-Dichloroethene.

Substance Name	GW Soil	Substance Name	GW Soil
1,1,1-Trichloroethane	<b>V</b>	1,1,2-Trichloroethane	
1,1-Dichloroethane	<b>✓</b>	1,1-Dichloroethene	
1,2-Dichloroethane		Benzene	
Carbon tetrachloride		Chloroform	
Cis-1,2-Dichloroethene		Dichloromethane	
p-Dioxane		Tetrachloroethene	
trans-1,2-Dichloroethene	<b>✓</b>	Trichloroethene	<b>~</b>
Vinyl chloride			

SITE NAME: Federal Law Enforcement Training Center

**LOCATION:** 398 Marana Circle

Glynco, Glynn County, GA 31524

Latitude 31 ° 13 ' 52 " N Longitude 81 ° 29 ' 15 " W

ACREAGE PARCEL NUMBER

1000

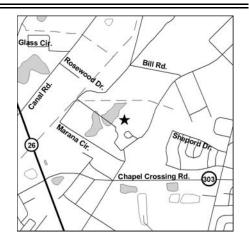
DATE LISTED

6/29/1994

#### LAST KNOWN PROPERTY OWNER:

03-09766

Federal Law Enforcement Training Center Procurement Div, Bldg 93; 1311 Chapel Crossing Road Glynco, GA 31524



#### STATUS OF CLEANUP ACTIVITIES:

Investigations are being conducted to determine how much cleanup is necessary for soil and groundwater. Cleanup activities are being conducted for source materials.

CLEANUP PRIORITY: The Director has designated this site as a Class II

#### GA EPD DIRECTOR'S DETERMINATION REGARDING CORRECTIVE ACTION:

Pending

# REGULATED SUBSTANCES RELEASED, AND THREATS TO HUMAN HEALTH AND ENVIRONMENT POSED BY THE RELEASE:

This site has a release of Lead that exceeds a reportable quantity because it has the potential to contaminate groundwater. The nearest drinking water well is less than 0.5 miles from the area affected by the release.

This site has a known release of Lead in soil at levels exceeding the reportable quantity. This site has limited access. The nearest resident individual is between 1001 and 3000 feet from the area affected by the release.

Substance Name		ince Name	GW Soil
Lead	<b>✓ ✓</b>		

**SITE NAME:** Manor Timber Company

**LOCATION:** Black Ankle Road

Argyle, Clinch County, GA 31623

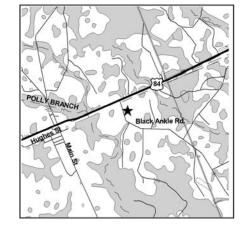
Latitude  $31^{\circ} 04' 37" N$  Longitude  $82^{\circ} 37' 59" W$ 

ACREAGE PARCEL NUMBER DATE LISTED

 0.95
 113 005
 6/29/1994

 2
 113 004
 6/29/1994

 17.36
 113 003
 6/29/1994



#### LAST KNOWN PROPERTY OWNER:

Manor Timber Co 102 Black Ankle Road Manor, GA 31550

#### STATUS OF CLEANUP ACTIVITIES:

Cleanup activities are being conducted for source materials, soil, and groundwater.

CLEANUP PRIORITY: The Director has designated this site as a Class IV

#### GA EPD DIRECTOR'S DETERMINATION REGARDING CORRECTIVE ACTION:

The Director has determined that this site requires corrective action.

# REGULATED SUBSTANCES RELEASED, AND THREATS TO HUMAN HEALTH AND ENVIRONMENT POSED BY THE RELEASE:

This site has a known release of Pentachlorophenol in groundwater at levels exceeding the reportable quantity. No human exposure via drinking water is suspected from this release. The nearest drinking water well is between 0.5 and 1 miles from the area affected by the release.

Substance Name	GW Soil	Substance Name	GW Soil
2,3,4,6-Tetrachlorophenol		2,4,6-Trichlorophenol	<b>V</b>
2,4-Dimethylphenol		2,4-Dinitrophenol	
2-Chlorophenol		Acenaphthene	
Acetone		Anthracene	
Arsenic		Benzene	
Benzo(a)anthracene		Benzo(a)pyrene	
Chrysene		Cresols	
Dieldrin		Ethylbenzene	
Fluoranthene		Fluorene	
Methyl ethyl ketone		Methyl isobutyl ketone	
Naphthalene		Pentachlorophenol	
Phenanthrene		Phenol	
Toluene		Xylenes	

# GEORGIA ENVIRONMENTAL PROTECTION DIVISION HAZARDOUS SITE INVENTORY

Site Number

10158

SITE NAME: Johnson Controls

**LOCATION:** 4605 Fulton Industrial Blvd

14F-0057-LL-002-4

Atlanta, Fulton County, GA 30336

Latitude 33 ° 45 ' 43 " N Longitude 84 ° 32 ' 19 " W

ACREAGE PARCEL NUMBER

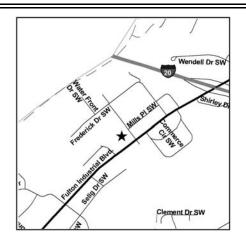
12

DATE LISTED

6/29/1994

#### LAST KNOWN PROPERTY OWNER:

Penske Truck Leasing, L.P. P.O. Box 563 Reading, PA 19603



#### STATUS OF CLEANUP ACTIVITIES:

Cleanup activities are being conducted for source materials, soil, and groundwater.

CLEANUP PRIORITY: The Director has designated this site as a Class IV

#### GA EPD DIRECTOR'S DETERMINATION REGARDING CORRECTIVE ACTION:

The Director has determined that this site requires corrective action.

# REGULATED SUBSTANCES RELEASED, AND THREATS TO HUMAN HEALTH AND ENVIRONMENT POSED BY THE RELEASE:

This site has a known release of Lead in soil at levels exceeding the reportable quantity. This site has unlimited access. The nearest resident individual is between 301 and 1000 feet from the area affected by the release.

Substance Name	GW Soil	Substance Name	GW Soil
Lead			

SITE NAME: Ashland Chemical Company

LOCATION: 400 Telfair Road

Savannah, Chatham County, GA 31401

Latitude 32 ° 04 ' 53 " N Longitude 81 ° 08 ' 14 " W

ACREAGE PARCEL NUMBER

2.32

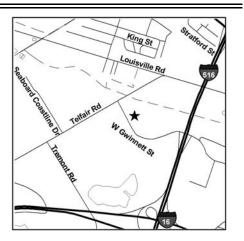
4.6

2-0630-02-002 6/29/1994 2-0630-02-001 6/29/1994

**DATE LISTED** 



400 Telfair, Inc. 101 North Lathrop Avenue Savannah, GA 31402



### STATUS OF CLEANUP ACTIVITIES:

Cleanup activities are being conducted for source materials, soil, and groundwater.

CLEANUP PRIORITY: The Director has designated this site as a Class IV

# GA EPD DIRECTOR'S DETERMINATION REGARDING CORRECTIVE ACTION:

The Director has determined that this site requires corrective action.

# REGULATED SUBSTANCES RELEASED, AND THREATS TO HUMAN HEALTH AND ENVIRONMENT POSED BY THE RELEASE:

This site has a known release of Vinyl chloride in groundwater at levels exceeding the reportable quantity. No human exposure via drinking water is suspected from this release. The nearest drinking water well is between 0.5 and 1 miles from the area affected by the release.

Substance Name	GW Soil	Substance Name	GW Soil
1,1,1-Trichloroethane	<b>✓</b>	1,1-Dichloroethane	
1,1-Dichloroethene	<b>✓</b>	Benzene	
Chloroethane	<b>~</b>	Cis-1,2-Dichloroethene	
Ethylbenzene	<b>✓</b>	Methyl isobutyl ketone	
Naphthalene	<b>~</b>	Tetrachloroethene	
Toluene	<b>✓</b>	trans-1,2-Dichloroethene	
Trichloroethene	<b>✓ ✓</b>	Vinyl chloride	
Xylenes	<b>✓</b>		

SITE NAME: Conyers Battery Exchange LOCATION: 1796 Old Covington Hwy

Conyers, Rockdale County, GA 30207

Latitude 33 ° 40 ' 25 " N

Longitude 84 ° 02 ' 46 " W

ACREAGE PARCEL NUMBER

1.6

DATE LISTED

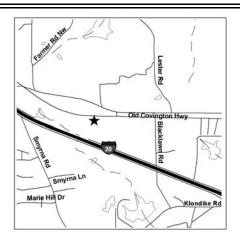
6/29/1994

LAST KNOWN PROPERTY OWNER:

0230020015

State of Georgia c/o State Properties Commission 47 Trinity Avenue, Suite 602 Atlanta, GA 30334 Lenora Darby

1061 Parsonage Road Madison, GA 30650



### STATUS OF CLEANUP ACTIVITIES:

Hazardous Site Response Act cleanup levels have been met for source materials and soil. Investigations are being conducted to determine how much cleanup is necessary for groundwater.

CLEANUP PRIORITY: The Director has designated this site as a Class II

GA EPD DIRECTOR'S DETERMINATION REGARDING CORRECTIVE ACTION:

Pending

REGULATED SUBSTANCES RELEASED, AND THREATS TO HUMAN HEALTH AND ENVIRONMENT POSED BY THE RELEASE:

This site has a known release of Lead in soil at levels exceeding the reportable quantity. This site has limited access. The nearest resident individual is between 301 and 1000 feet from the area affected by the release.

Substance Name	GW Soil	Substance Name	GW Soil
Antimony		Cadmium	
Lead	<b>✓ ✓</b>		
	·	· · · · · · · · · · · · · · · · · · ·	<u> </u>

**SITE NAME:** Macon Naval Ordnance Landfill (Former)

**LOCATION:** John W. Garland Drive

Macon, Bibb County, GA 31206

Latitude 32 ° 46 ' 09 " N Longitude 83 ° 38 ' 49 " W

ACREAGE PARCEL NUMBER

DATE LISTED

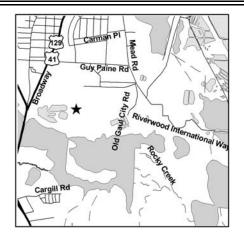
6/29/1994

### LAST KNOWN PROPERTY OWNER:

P1100086213

Macon Water Authority P.O. Box 108 Macon, GA 31202-0108

40



# STATUS OF CLEANUP ACTIVITIES:

Investigations are being conducted to determine how much cleanup is necessary for source materials and groundwater.

CLEANUP PRIORITY: The Director has designated this site as a Class II

# GA EPD DIRECTOR'S DETERMINATION REGARDING CORRECTIVE ACTION:

Pending

# REGULATED SUBSTANCES RELEASED, AND THREATS TO HUMAN HEALTH AND ENVIRONMENT POSED BY THE RELEASE:

This site has a known release of Vinyl chloride in groundwater at levels exceeding the reportable quantity. No human exposure via drinking water is suspected from this release. The nearest drinking water well is between 0.5 and 1 miles from the area affected by the release.

Substance Name	GW Soil	Substance Name	GW Soil
1,3-Dinitrobenzene	<b>✓</b>	2,4-Dinitrotoluene	
Arsenic	<b>✓</b>	Barium	<b>✓ ✓</b>
Cyanides (soluble salts and complexes) n.o.s.	<b>✓</b> □	Lead	
PCBs		Trichloroethene	
Vinyl chloride			

SITE NAME: A&D Barrel & Drum Company

647 Donald Lee Hollowell Parkway LOCATION:

Atlanta, Fulton County, GA 30318

Latitude 33 o 46 ' 25 " N Longitude 84 ° 24 ' 30 " W

PARCEL NUMBER **ACREAGE** 

**DATE LISTED** 

6/29/1994

LAST KNOWN PROPERTY OWNER:

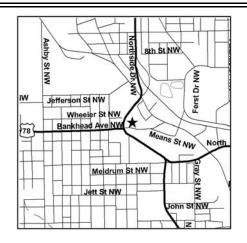
Public Storage

1.8

701 Western Ave., attn: Christopher Tucker,

14-0112-0009-016-3

Real Estate Counsel Glendale, CA 91201



# STATUS OF CLEANUP ACTIVITIES:

Hazardous Site Response Act cleanup levels have been met for source materials and soil. Investigations are being conducted to determine how much cleanup is necessary for groundwater.

CLEANUP PRIORITY: The Director has designated this site as a Class I

### GA EPD DIRECTOR'S DETERMINATION REGARDING CORRECTIVE ACTION:

The Director has determined that this site requires corrective action.

# REGULATED SUBSTANCES RELEASED, AND THREATS TO HUMAN HEALTH AND ENVIRONMENT POSED BY THE RELEASE:

This site has a known release of Lead in soil at levels exceeding the reportable quantity. This site has limited access. The nearest resident individual is less than 300 feet from the area affected by the release.

GW Soil	Substance Name	GW Soil
	Barium	
<b>✓</b>	Benzo(a)anthracene	
	Benzo(b)fluoranthene	
	Cadmium	
	Chlorobenzene	
	Cis-1,2-Dichloroethene	
	DDD	
	DDT	
	Ethylbenzene	
	Indeno(1,2,3-cd)pyrene	
<b>✓</b>	Mercury	
<b>✓</b>	Nickel	
	Tetrachloroethene	
<b>✓</b>	Trichloroethene	
		Barium  Barium  Benzo(a)anthracene  Benzo(b)fluoranthene  Cadmium  Chlorobenzene  Cis-1,2-Dichloroethene  DDD  DDT  DDT  Ethylbenzene  Indeno(1,2,3-cd)pyrene  Mercury  Nickel  Tetrachloroethene  Trichloroethene

SITE NAME: A.I.D. Company, Division of Roller Bearing Company of

250 Laurel Heights Drive LOCATION:

Clayton, Rabun County, GA 30525

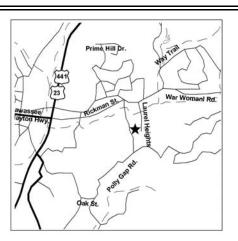
Latitude 34 ° 52 ' 38 " N Longitude 83 ° 23 ' 12 " W

**ACREAGE** PARCEL NUMBER

**DATE LISTED** 051C 069A 6/29/1994 5.91 18.29 051C 069 6/29/1994

# LAST KNOWN PROPERTY OWNER:

Roller Bearing Company of America 102 Willenbrock Rd. Oxford, CT 06478



### STATUS OF CLEANUP ACTIVITIES:

Cleanup activities are being conducted for source materials, soil, and groundwater.

CLEANUP PRIORITY: The Director has designated this site as a Class IV

#### GA EPD DIRECTOR'S DETERMINATION REGARDING CORRECTIVE ACTION:

The Director has determined that this site requires corrective action.

# REGULATED SUBSTANCES RELEASED, AND THREATS TO HUMAN HEALTH AND ENVIRONMENT POSED BY THE RELEASE:

This site has a known release of Tetrachloroethene in groundwater at levels exceeding the reportable quantity. No human exposure via drinking water is suspected from this release. The nearest drinking water well is between 0.5 and 1 miles from the area affected by the release.

Substance Name	GW Soil	Substance Name	GW Soil
Cis-1,2-Dichloroethene	<b>✓</b>	Tetrachloroethene	<b>V</b>
Trichloroethene	<b>✓</b>	Vinyl chloride	

SITE NAME: Deptford Tract Landfill LOCATION: 1 Kerr-McGee Road

Savannah, Chatham County, GA 31404

Latitude 32 ° 04 ' 53 " N Longitude 81 ° 01 ' 46 " W

ACREAGE PARCEL NUMBER

1459.74

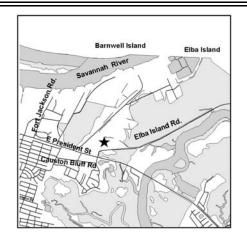
DATE LISTED

6/29/1994

LAST KNOWN PROPERTY OWNER:

Savannah Environmental Response Trust 1 Kerr - McGee Road, P.O. Box 368 Savannah, GA 31402

1-0122-01-001



# STATUS OF CLEANUP ACTIVITIES:

Cleanup activities are being conducted for source materials, soil, and groundwater.

CLEANUP PRIORITY: The Director has designated this site as a Class V

# GA EPD DIRECTOR'S DETERMINATION REGARDING CORRECTIVE ACTION:

The Director has determined that this site requires corrective action.

# REGULATED SUBSTANCES RELEASED, AND THREATS TO HUMAN HEALTH AND ENVIRONMENT POSED BY THE RELEASE:

This site has a suspected release of Lead in groundwater at levels exceeding the reportable quantity. No human exposure via drinking water is suspected from this release. The nearest drinking water well is between 1 and 2 miles from the area affected by the release.

This site has a known release of Benzo(b)fluoranthene in soil at levels exceeding the reportable quantity. This site has limited access. The nearest resident individual is between 1001 and 3000 feet from the area affected by the release.

Substance Name	GW Soil	Substance Name	GW Soil
1,1,1-Trichloroethane		Acenaphthene	
Acenaphthylene		Acetone	
Anthracene		Antimony	
Barium		Benzene	
Benzo(a)anthracene		Benzo(a)pyrene	
Benzo(b)fluoranthene		Benzo(ghi)perylene	
Benzo(k)fluoranthene		bis(2-Ethylhexyl) phthalate	
Cadmium		Carbon disulfide	
Chromium		Chrysene	
Cyanides (soluble salts and complexes) n.o.s.		Dibenzo(a,h)anthracene	
Dichloromethane		Di-n-octyl phthalate	
Ethylbenzene		Fluoranthene	
Fluorene		Indeno(1,2,3-cd)pyrene	
Lead	<b>✓</b> ✓	Mercury	
Methyl ethyl ketone		Naphthalene	
Nickel		Phenanthrene	
Pyrene		Selenium	
Silver		Styrene	
Tetrachloroethene		Toluene	
Trichloroethene		Xylenes	
Zinc			

**SITE NAME:** Robins Air Force Base - NPL Site

00120A 001000

**LOCATION:** Highway 247

7570.6

Robins AFB, Houston County, GA 31098

Latitude 32 ° 37 ' 15 " N Longitude 83 ° 34 ' 54 " W

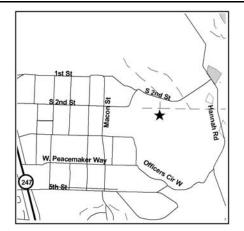
ACREAGE PARCEL NUMBER

DATE LISTED

6/29/1994

LAST KNOWN PROPERTY OWNER:

U. S. Air Force - 78th CEG / CEV 775 Mail Street, Bldg 1555 Robins AFB, GA 31908-2201



# STATUS OF CLEANUP ACTIVITIES:

Cleanup activities are being conducted for source materials, soil, and groundwater.

CLEANUP PRIORITY: The Director has designated this site as a Class IV

# GA EPD DIRECTOR'S DETERMINATION REGARDING CORRECTIVE ACTION:

The Director has determined that this site requires corrective action.

# REGULATED SUBSTANCES RELEASED, AND THREATS TO HUMAN HEALTH AND ENVIRONMENT POSED BY THE RELEASE:

This site has a known release of Trichloroethene in groundwater at levels exceeding the reportable quantity. This release has resulted in suspected human exposure.

This site has a known release of Lead in soil at levels exceeding the reportable quantity. This site has limited access. The nearest resident individual is less than 300 feet from the area affected by the release.

Substance Name	GW Soil	Substance Name	GW Soil
1,1,1-Trichloroethane	<b>V V</b>	1,1-Dichloroethane	<b>✓</b>
1,1-Dichloroethene	<b>✓</b>	1,2-Dichlorobenzene	<b>✓</b>
1,2-Dichloroethane	<b>✓</b>	1,2-Dichloropropane	<b>✓</b>
1,3-Dichloropropane	<b>✓</b>	2,2'-oxybis(1-chloropropane)	<b>✓</b>
2,4,5-Trichlorophenol		2,4,6-Trichlorophenol	
2,4-Dichlorophenol		2,4-Dimethylphenol	<b>✓</b> □
2,4-Dinitrophenol		2-Chlorophenol	<b>✓</b> □
4-Chloro-3-methylphenol	<b>✓</b>	Acenaphthene	
Acenaphthylene		Acetone	<b>✓</b>
Aldrin	<b>✓</b>	Anthracene	
Antimony	<b>✓</b>	Arsenic	
Barium	<b>✓</b>	Benzene	<b>✓</b>
Benzo(a)anthracene		Benzo(a)pyrene	
Benzo(b)fluoranthene		Benzo(ghi)perylene	
Benzo(k)fluoranthene		Benzoic acid	<b>✓</b>
Beryllium	<b>✓</b> ✓	bis(2-Ethylhexyl) phthalate	<b>✓</b>
Butyl benzyl phthalate	<b>✓</b>	Cadmium	
Carbon disulfide	<b>✓</b> ✓	Carbon tetrachloride	
Chlorobenzene	<b>✓</b>	Chloroethane	<b>✓</b> □
Chloroform	<b>✓</b>	Chromium	<b>✓</b>
Chrysene		Copper	<b>✓</b>
DDD	<b>✓</b>	DDE	
delta-Benzenehexachloride		Dibutyl phthalate	<b>✓</b> □

# GEORGIA ENVIRONMENTAL PROTECTION DIVISION HAZARDOUS SITE INVENTORY

Site Number 10180

Dichloromethane	<b>V V</b>	Dieldrin	<b>V V</b>
Diethyl phthalate		Di-n-octyl phthalate	
Ethylbenzene		Fluoranthene	
Fluorene		Heptachlor epoxide	
Hydrazobenzene		Indeno(1,2,3-cd)pyrene	
Lead		Lindane	
m-Dichlorobenzene		Mercury	
Methyl bromide		Methyl chloride	
Methyl ethyl ketone		Methyl isobutyl ketone	
Naphthalene	<b>✓</b>	Nickel	
N-Nitrosodiphenylamine	<b>✓</b>	o-Cresol	
o-Nitrophenol	<b>~</b>	p-Cresol	
p-Dichlorobenzene	<b>✓ ✓</b>	Pentachlorophenol	
Phenanthrene		Phenol	
p-Nitrophenol		Pyrene	
Selenium	<b>✓</b>	Silver	
Sodium (elemental)	<b>~</b>	Styrene	<b>~</b>
Tetrachloroethene	<b>✓</b>	Thallium	<b>✓ ✓</b>
Toluene		Trichloroethene	
Trichlorofluoromethane		Vinyl acetate	
Vinyl chloride	$\checkmark$	Xylenes	
Zinc			

SITE NAME: Atlas Chemical Company

Junction 11th Street & Hale Street LOCATION:

Waynesboro, Burke County, GA 30830

Latitude  $33^{\circ}05'46"N$ Longitude 82 ° 01 ' 23 " W

PARCEL NUMBER **ACREAGE** 

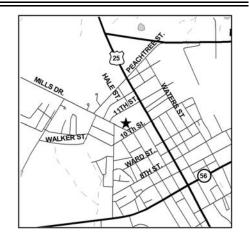
12.5

**DATE LISTED** 

7/1/1994

W01 098 LAST KNOWN PROPERTY OWNER:

> Central of Georgia Railroad Co. 99 Spring Street, Room 513 Atlanta, GA 30303



# STATUS OF CLEANUP ACTIVITIES:

Cleanup activities are being conducted for source materials, soil, and groundwater.

CLEANUP PRIORITY: The Director has designated this site as a Class II

### GA EPD DIRECTOR'S DETERMINATION REGARDING CORRECTIVE ACTION:

Pending

# REGULATED SUBSTANCES RELEASED, AND THREATS TO HUMAN HEALTH AND ENVIRONMENT POSED BY THE RELEASE:

This site has a known release of DDT in soil at levels exceeding the reportable quantity. This site has unlimited access. The nearest resident individual is less than 300 feet from the area affected by the release.

Substance Name	GW Soil	Substance Name	GW Soil
1,2,3-Trichloropropane	<b>✓</b>	1,2-Dichloroethane	
1,2-Dichloropropane		Aldrin	
alpha-Benzenehexachloride	<b>✓</b>	beta-Benzenehexachloride	
Carbon tetrachloride		Chlordane	
Chloroform	$\checkmark$	DDD	
DDE		DDT	
delta-Benzenehexachloride	<b>✓</b>	Dieldrin	
Endosulfan (alpha)	<b>✓</b>	Endosulfan sulfate	
Endrin	<b>✓</b>	Endrin aldehyde	
Heptachlor	<b>✓</b>	Lindane	
Methyl parathion		Naphthalene	
Toxaphene			

SITE NAME: **Barlow Creosote** 

Route 2 (Antioch Church Road) LOCATION:

Argyle, Clinch County, GA 31634

Latitude 31 ° 03 ' 28 " N Longitude 82 ° 38 ' 33 " W

PARCEL NUMBER **ACREAGE** 

**DATE LISTED** 

6/29/1994

114 005 LAST KNOWN PROPERTY OWNER:

> Catherine Barlow Stalvey Wilson 3868 Wrightsboro Road, Lot 65

Jeanette Barlow Landrum

Augusta, GA 30909

P. O. Box 164

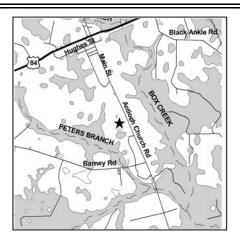
8.5

Homerville, GA 31634

Bonnie Barlow Douglas Lanier

P. O. Box 412

Homerville, GA 31634



### STATUS OF CLEANUP ACTIVITIES:

Hazardous Site Response Act cleanup levels have been met for source materials and soil. Investigations are being conducted to determine how much cleanup is necessary for groundwater.

CLEANUP PRIORITY: The Director has designated this site as a Class I

### GA EPD DIRECTOR'S DETERMINATION REGARDING CORRECTIVE ACTION:

The Director has determined that this site requires corrective action.

# REGULATED SUBSTANCES RELEASED, AND THREATS TO HUMAN HEALTH AND ENVIRONMENT POSED BY THE RELEASE:

This site has a known release of Benzo(b)fluoranthene in groundwater at levels exceeding the reportable quantity. No human exposure via drinking water is suspected from this release. The nearest drinking water well is between 0.5 and 1 miles from the area affected by the release.

This site has a known release of Benzo(b)fluoranthene in soil at levels exceeding the reportable quantity. This site has unlimited access. The nearest resident individual is between 1001 and 3000 feet from the area affected by the release.

GW Soil	Substance Name	GW Soil
<b>✓</b>	Acenaphthene	<b>V V</b>
	Anthracene	
	Benzene	
	Benzo(a)pyrene	
<b>✓ ✓</b>	Benzo(ghi)perylene	
	bis(2-Ethylhexyl) phthalate	
<b>✓ ✓</b>	Dichloromethane	
	Fluoranthene	
	Lead	
	Naphthalene	<b>✓ ✓</b>
<b>✓</b>	Phenanthrene	<b>V</b>
		Acenaphthene Anthracene Benzene Benzo(a)pyrene Benzo(ghi)perylene bis(2-Ethylhexyl) phthalate Dichloromethane Fluoranthene Lead Naphthalene Phenanthrene

SITE NAME: Berrien Products

**LOCATION:** East Marion Ave. (Hwy 76) (East of N. Mathis St.)

Nashville, Berrien County, GA 31639

Latitude 31 ° 12 ' 24 " N Longitude 83 ° 14 ' 30 " W

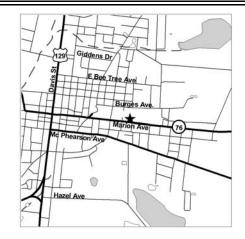
ACREAGE PARCEL NUMBER

DATE LISTED

40.25 N15 167 000 6/29/1994

# LAST KNOWN PROPERTY OWNER:

Perry Miller c/o Miller Hardware 710 East Marion Avenue Nashville, GA 31639



# STATUS OF CLEANUP ACTIVITIES:

Hazardous Site Response Act cleanup levels have been met for source materials and soil. Cleanup activities are being conducted for groundwater.

CLEANUP PRIORITY: The Director has designated this site as a Class I

# GA EPD DIRECTOR'S DETERMINATION REGARDING CORRECTIVE ACTION:

The Director has determined that this site requires corrective action.

# REGULATED SUBSTANCES RELEASED, AND THREATS TO HUMAN HEALTH AND ENVIRONMENT POSED BY THE RELEASE:

This site has a known release of Lindane in groundwater at levels exceeding the reportable quantity. No human exposure via drinking water is suspected from this release. The nearest drinking water well is less than 0.5 miles from the area affected by the release.

This site has a known release of DDT in soil at levels exceeding the reportable quantity. This site has unlimited access. The nearest resident individual is less than 300 feet from the area affected by the release.

Substance Name	GW Soil	Substance Name	GW Soil
2,4-Dichlorophenoxyacetic acid, salts and esters	<b>✓</b>	Aldrin	
Benzenehexachloride		beta-Benzenehexachloride	
Chlordane		DDD	
DDE		DDT	
Dieldrin		Endosulfan (alpha)	
Endosulfan-II		Endrin	
Heptachlor		Heptachlor epoxide	
Lindane	<b>~</b>	Nitrophenols	
Toxaphene			

**SITE NAME:** Estech General Chemicals

LOCATION: 1551 Marietta Road at Inman Railyard

Atlanta, Fulton County, GA 30318

Latitude 33 ° 47 ' 27 " N Longitude 84 ° 26 ' 07 " W

ACREAGE PARCEL NUMBER

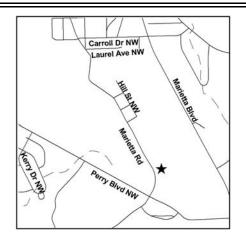
DATE LISTED

18.36 17-01910-LL0244

6/29/1994

### LAST KNOWN PROPERTY OWNER:

BFEL Indemnitor, Inc. 222 W. Merchandise Mart Plaza, Suite 1300 Chicago, IL 60654



# STATUS OF CLEANUP ACTIVITIES:

Cleanup activities are being conducted for source materials, soil, and groundwater.

CLEANUP PRIORITY: The Director has designated this site as a Class II

# GA EPD DIRECTOR'S DETERMINATION REGARDING CORRECTIVE ACTION:

Pending

# REGULATED SUBSTANCES RELEASED, AND THREATS TO HUMAN HEALTH AND ENVIRONMENT POSED BY THE RELEASE:

This site has a suspected release of Arsenic in groundwater at levels exceeding the reportable quantity. No human exposure via drinking water is suspected from this release. The nearest drinking water well is between 0.5 and 1 miles from the area affected by the release.

This site has a known release of Dieldrin in soil at levels exceeding the reportable quantity. This site has unlimited access. The nearest resident individual is between 1001 and 3000 feet from the area affected by the release.

Substance Name	GW Soil	Substance Name	GW Soil
Aldrin	<b>✓</b> ✓	alpha-Benzenehexachloride	
Arsenic	<b>✓</b> ✓	Arsenic	
beta-Benzenehexachloride		Chlordane	
Copper		DDD	
DDE		DDT	
delta-Benzenehexachloride		Dieldrin	
Heptachlor	<b>✓</b> ✓	Lead	
Lindane	<b>✓</b>	Toxaphene	
Zinc			
<b>\</b>			

SITE NAME: Gordon Service Company

LOCATION: Hwy 18; 1,300 ft S of Hwy 18 & 57 intersection

Gordon, Wilkinson County, GA 31031

Latitude 32 ° 51 ' 14 " N Longitude 83 ° 21 ' 08 " W

ACREAGE PARCEL NUMBER

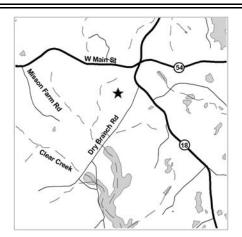
DATE LISTED

5 024 - 009

6/29/1994

### LAST KNOWN PROPERTY OWNER:

Estate of Eleanor H. Ward c/o Carl D. Ward 400 Spalding Road Montezuma, GA 31063



# STATUS OF CLEANUP ACTIVITIES:

Cleanup activities are being conducted for source materials and groundwater.

CLEANUP PRIORITY: The Director has designated this site as a Class I

### GA EPD DIRECTOR'S DETERMINATION REGARDING CORRECTIVE ACTION:

The Director has determined that this site requires corrective action.

# REGULATED SUBSTANCES RELEASED, AND THREATS TO HUMAN HEALTH AND ENVIRONMENT POSED BY THE RELEASE:

This site has a known release of Lead in groundwater at levels exceeding the reportable quantity. No human exposure via drinking water is suspected from this release. The nearest drinking water well is less than 0.5 miles from the area affected by the release.

This site has a known release of Lead in soil at levels exceeding the reportable quantity. This site has unlimited access. The nearest resident individual is between 1001 and 3000 feet from the area affected by the release.

Substance Name	GW :	Soil	Substance Name	GW	Soil
Arsenic	✓	✓	Asbestos		<b>✓</b>
Carbaryl		✓	Chromium	<b>✓</b>	<b>✓</b>
Diazinon		✓	Lead	<b>✓</b>	<b>✓</b>
Mercury	<b>✓</b>	✓	Nickel	<b>✓</b>	<b>✓</b>
Potassium hydroxide		✓	Sodium hydroxide		<b>✓</b>
Sulfuric acid		✓	Zinc		<b>✓</b>
	-		·	-	

SITE NAME: **Hoover Treated Wood Products** 

154 Wire Road LOCATION:

28.5

Thomson, McDuffie County, GA 30824

Latitude  $33^{\circ}27'12"N$ Longitude 82 ° 32 ' 16 " W

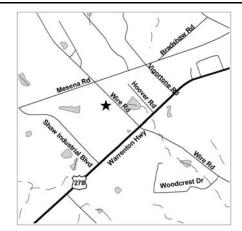
**ACREAGE** PARCEL NUMBER 00200048

**DATE LISTED** 

6/29/1994

LAST KNOWN PROPERTY OWNER:

**Hoover Treated Wood Products** P.O. Box 1740 Thomson, GA 30824



# STATUS OF CLEANUP ACTIVITIES:

Cleanup activities are being conducted for source materials and soil. Investigations are being conducted to determine how much cleanup is necessary for groundwater.

CLEANUP PRIORITY: The Director has designated this site as a Class II

# GA EPD DIRECTOR'S DETERMINATION REGARDING CORRECTIVE ACTION:

Pending

### REGULATED SUBSTANCES RELEASED, AND THREATS TO HUMAN HEALTH AND ENVIRONMENT POSED BY THE RELEASE:

This site has a known release of Arsenic in groundwater at levels exceeding the reportable quantity. No human exposure via drinking water is suspected from this release. The nearest drinking water well is less than 0.5 miles from the area affected by the release.

This site has a known release of Arsenic in soil at levels exceeding the reportable quantity. This site has limited access. The nearest resident individual is less than 300 feet from the area affected by the release.

Substance Name	GW Soil	Substance Name	GW Soil
Arsenic	<b>✓</b> ✓	Chromium	
Copper		Cyanides (soluble salts and complexes) n.o.s.	
Phenanthrene		Pyrene	

SITE NAME: Martin Fireproofing Georgia, Inc. LOCATION: 1318 Washington Highway

Elberton, Elbert County, GA 30635

Latitude 34 ° 05 ' 06 " N Longitude 82 ° 50 ' 37 " W

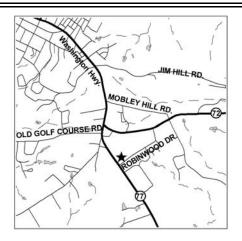
ACREAGE PARCEL NUMBER

DATE LISTED

7.75 042I-006A 6/29/1994 10.01 042I-006 6/29/1994

### LAST KNOWN PROPERTY OWNER:

Martin Fireproofing Georgia, Inc. c/o John Martin 75 Lake Ledge Drive Williamsville, NY 14221



### STATUS OF CLEANUP ACTIVITIES:

Cleanup activities are being conducted for source materials, soil, and groundwater.

CLEANUP PRIORITY: The Director has designated this site as a Class I

# GA EPD DIRECTOR'S DETERMINATION REGARDING CORRECTIVE ACTION:

The Director has determined that this site requires corrective action.

# REGULATED SUBSTANCES RELEASED, AND THREATS TO HUMAN HEALTH AND ENVIRONMENT POSED BY THE RELEASE:

This site has a known release of Hexachlorodibenzo-p-dioxins in soil at levels exceeding the reportable quantity. This site has unlimited access. The nearest resident individual is between 301 and 1000 feet from the area affected by the release.

Substance Name	GW Soil	Substance Name	GW Soil
bis(2-Ethylhexyl) phthalate		Dioxin	
Hexachlorodibenzofurans		Hexachlorodibenzo-p-dioxins	
Pentachlorodibenzofurans		Pentachlorodibenzo-p-dioxins	
Pentachlorophenol			

SITE NAME: McCranie Brothers Wood Preserving

**LOCATION**: US Hwy 82

Willacoochee, Atkinson County, GA 31650

Latitude 31° 20 ' 13 " N Longitude 83° 02 ' 31 " W

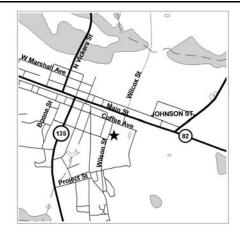
ACREAGE PARCEL NUMBER

DATE LISTED

38.31 W009 023 6/29/1994

### LAST KNOWN PROPERTY OWNER:

McCranie Brothers Wood Preserving, Inc. c/o George F. McCranie IV 301 East Jackson Street Douglas, GA 31533



### STATUS OF CLEANUP ACTIVITIES:

Cleanup activities are being conducted for source materials and soil. Investigations are being conducted to determine how much cleanup is necessary for groundwater.

CLEANUP PRIORITY: The Director has designated this site as a Class I

### GA EPD DIRECTOR'S DETERMINATION REGARDING CORRECTIVE ACTION:

The Director has determined that this site requires corrective action.

# REGULATED SUBSTANCES RELEASED, AND THREATS TO HUMAN HEALTH AND ENVIRONMENT POSED BY THE RELEASE:

This site has a known release of Arsenic in groundwater at levels exceeding the reportable quantity. No human exposure via drinking water is suspected from this release. The nearest drinking water well is between 0.5 and 1 miles from the area affected by the release.

This site has a known release of Arsenic in soil at levels exceeding the reportable quantity. This site has limited access. The nearest resident individual is between 301 and 1000 feet from the area affected by the release.

Substance Name	GW	Soil	Substance Name	GW Soil
2,4-Dimethylphenol	<b>✓</b>	<b>✓</b>	Acenaphthylene	
Anthracene	✓	✓	Arsenic	<b>V</b>
Benzidine		✓	Benzo(a)anthracene	
Benzo(a)pyrene	✓		Benzo(b)fluoranthene	
Benzo(ghi)perylene		✓	Benzo(k)fluoranthene	
bis(2-Ethylhexyl) phthalate	✓		Butyl benzyl phthalate	
Chromium	✓	✓	Chrysene	
Copper	✓	<b>✓</b>	Creosote	
Fluoranthene	✓	<b>✓</b>	Fluorene	
Hexachlorobenzene		<b>✓</b>	Indeno(1,2,3-cd)pyrene	
Naphthalene	✓	✓	o-Cresol	
p-Cresol	✓	✓	Pentachlorophenol	
Phenanthrene	<b>✓</b>	<b>✓</b>	Phenol	
p-Nitrophenol	✓	<b>✓</b>	Pyrene	

**SITE NAME:** Metalplate Galvanizing Corp

**LOCATION:** 505 Selig Drive SW

Atlanta, Fulton County, GA 30336

Latitude 33 ° 44 ' 43 " N Longitude 84 ° 32 ' 44 " W

ACREAGE PARCEL NUMBER

14F-0082-LL034-6

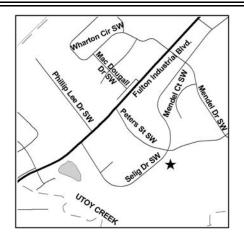
DATE LISTED

6/29/1994

### LAST KNOWN PROPERTY OWNER:

8.22

Metalplate Galvanizing, L.P. 505 Selig Drive SW Atlanta, GA 30336



# STATUS OF CLEANUP ACTIVITIES:

Hazardous Site Response Act cleanup levels have been met for source materials and soil. Cleanup activities are being conducted for groundwater.

CLEANUP PRIORITY: The Director has designated this site as a Class V

# GA EPD DIRECTOR'S DETERMINATION REGARDING CORRECTIVE ACTION:

The Director has determined that this site requires corrective action.

# REGULATED SUBSTANCES RELEASED, AND THREATS TO HUMAN HEALTH AND ENVIRONMENT POSED BY THE RELEASE:

This site has a known release of Lead in soil at levels exceeding the reportable quantity. This site has unlimited access. The nearest resident individual is between 1001 and 3000 feet from the area affected by the release.

Substance Name	GW Soil Substance	Name GW Soil
Lead	✓ ✓ Zinc	<b>v</b> •

**SITE NAME:** Moultrie Wood Preserving Company

LOCATION: 1st Avenue NE

2

Moultrie, Colquitt County, GA 30260

Latitude 31 ° 10 ' 53 " N Longitude 83 ° 46 ' 19 " W

ACREAGE PARCEL NUMBER

DATE LISTED

M 044 038 6/29/1994

### LAST KNOWN PROPERTY OWNER:

Moultrie Wood Preserving c/o Charles A. Cowan 11 East Main Street, Suite 201 Cartersville, GA 30120



### STATUS OF CLEANUP ACTIVITIES:

Hazardous Site Response Act cleanup levels have been met for source materials and soil. Cleanup activities are being conducted for groundwater.

CLEANUP PRIORITY: The Director has designated this site as a Class II

# GA EPD DIRECTOR'S DETERMINATION REGARDING CORRECTIVE ACTION:

Pending

# REGULATED SUBSTANCES RELEASED, AND THREATS TO HUMAN HEALTH AND ENVIRONMENT POSED BY THE RELEASE:

This site has a known release of Pentachlorophenol in groundwater at levels exceeding the reportable quantity. No human exposure via drinking water is suspected from this release. The nearest drinking water well is between 0.5 and 1 miles from the area affected by the release.

This site has a known release of Arsenic in soil at levels exceeding the reportable quantity. This site has unlimited access. The nearest resident individual is less than 300 feet from the area affected by the release.

GW Soil	Substance Name	GW Soil
<b>✓</b>	Acenaphthene	<b>~</b>
<b>✓</b>	Anthracene	<b>✓ ✓</b>
	Benzene	
	Benzo(b)fluoranthene	
	Benzo[j]fluoranthene	
	Fluoranthene	
<b>✓</b>	m-Cresol	
	o-Cresol	<b>~</b>
<b>✓</b>	Pentachlorophenol	<b>✓</b>
<b>✓</b>	Phenol	
	Toluene	
		Acenaphthene Anthracene Benzene Benzo(b)fluoranthene Benzo[j]fluoranthene Fluoranthene Fluoranthene Fluoranthene GOV Fluoranthene

**SITE NAME:** Murrow Brothers Delinting Waste

**LOCATION:** 3361 Macon Highway

Farmington, Oconee County, GA 30638

Latitude 33 ° 46 ' 47 " N Longitude 83 ° 25 ' 30 " W

ACREAGE PARCEL NUMBER

12.1

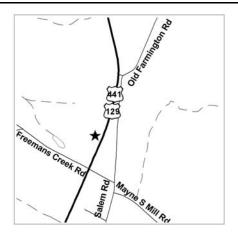
DATE LISTED

6/29/1994

LAST KNOWN PROPERTY OWNER:

A 08 018

Henry T. & Joe D. Murrow P.O. Box 783 Farmington, GA 30638



# STATUS OF CLEANUP ACTIVITIES:

Investigations are being conducted to determine how much cleanup is necessary for source materials, soil, and groundwater.

CLEANUP PRIORITY: The Director has designated this site as a Class II

# GA EPD DIRECTOR'S DETERMINATION REGARDING CORRECTIVE ACTION:

Pending

# REGULATED SUBSTANCES RELEASED, AND THREATS TO HUMAN HEALTH AND ENVIRONMENT POSED BY THE RELEASE:

This site has a known release of Carbon tetrachloride in groundwater at levels exceeding the reportable quantity. No human exposure via drinking water is suspected from this release. The nearest drinking water well is less than 0.5 miles from the area affected by the release.

This site has a known release of Lead in soil at levels exceeding the reportable quantity. This site has limited access. The nearest resident individual is between 301 and 1000 feet from the area affected by the release.

Substance Name	GW Soil	Substance Name	GW Soil
1,2-Dichloroethane	<b>✓</b>	Carbon disulfide	
Carbon tetrachloride	<b>✓</b>	DDD	
DDT		delta-Benzenehexachloride	<b>✓ ✓</b>
Dieldrin		Endosulfan sulfate	
Lead		Methyl parathion	

SITE NAME: 139 Brampton Road LOCATION: 139 Brampton Road

Garden City, Chatham County, GA 31408

Latitude 32 ° 06 ' 27 " N Longitude 81 ° 08 ' 41 " W

ACREAGE PARCEL NUMBER

DATE LISTED

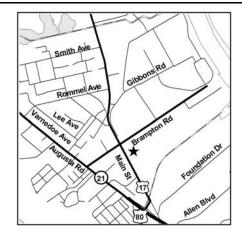
6/29/1994

LAST KNOWN PROPERTY OWNER:

1-0720-01-002

Heisey Trust Company P.O. Box 22967 Savannah, GA 31403

12.47



# STATUS OF CLEANUP ACTIVITIES:

Cleanup activities are being conducted for source materials, soil, and groundwater.

CLEANUP PRIORITY: The Director has designated this site as a Class V

### GA EPD DIRECTOR'S DETERMINATION REGARDING CORRECTIVE ACTION:

The Director has determined that this site requires corrective action.

# REGULATED SUBSTANCES RELEASED, AND THREATS TO HUMAN HEALTH AND ENVIRONMENT POSED BY THE RELEASE:

This site has a known release of Tetrachloroethene in groundwater at levels exceeding the reportable quantity. No human exposure via drinking water is suspected from this release. The nearest drinking water well is less than 0.5 miles from the area affected by the release.

This site has a known release of Lead in soil at levels exceeding the reportable quantity. This site has limited access. The nearest resident individual is between 301 and 1000 feet from the area affected by the release.

Substance Name	GW Soil	Substance Name	GW Soil
1,1,1-Trichloroethane		1,1-Dichloroethane	<b>✓</b> □
1,1-Dichloroethene	<b>V</b>	1,2-Dichlorobenzene	<b>✓</b> □
1,2-Dichloroethane	<b>✓</b>	Antimony	
Barium		Benzene	
Beryllium		bis(2-Ethylhexyl) phthalate	
Cadmium	<b>~</b>	Carbon tetrachloride	<b>✓</b>
Chlorobenzene		Chromium	<b>✓ ✓</b>
Dichloromethane		Ethylbenzene	<b>✓</b> □
Lead	<b>V</b>	Mercury	<b>✓ ✓</b>
Nickel		Phenol	<b>~</b>
Selenium	<b>V</b>	Tetrachloroethene	
Toluene		trans-1,2-Dichloroethene	
Trichloroethene	<b>✓</b>	Vinyl chloride	
Zinc	✓		

SITE NAME: Transcontinental Gas Pipe Line Corp - Comp. Station 130

LOCATION: 117 Winns Lake Road

Comer, Madison County, GA 30629

Latitude 34 ° 09 ' 08 " N Longitude 83 ° 08 ' 35 " W

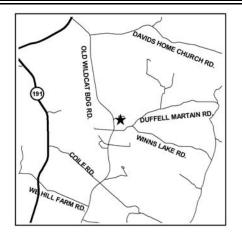
ACREAGE PARCEL NUMBER

DATE LISTED

32 0080 068 6/29/1994

# LAST KNOWN PROPERTY OWNER:

Williams Gas Pipeline - Transco 2800 Post Oak Blvd (77056), P. O. Box 1396 Houston, TX 77251-1396



# STATUS OF CLEANUP ACTIVITIES:

Cleanup activities are being conducted for source materials, soil, and groundwater.

CLEANUP PRIORITY: The Director has designated this site as a Class II

# GA EPD DIRECTOR'S DETERMINATION REGARDING CORRECTIVE ACTION:

Pending

# REGULATED SUBSTANCES RELEASED, AND THREATS TO HUMAN HEALTH AND ENVIRONMENT POSED BY THE RELEASE:

This site has a release of PCBs that exceeds a reportable quantity because it has the potential to contaminate groundwater. No human exposure via drinking water is suspected from this release. The nearest drinking water well is less than 0.5 miles from the area affected by the release.

This site has a known release of PCBs in soil at levels exceeding the reportable quantity. This site has limited access. The nearest resident individual is between 301 and 1000 feet from the area affected by the release.

Substance Name	GW Soil	Substance Name	GW Soil
Arsenic		Lead	
Mercury		PCBs	

SITE NAME: Union Camp Corp - DBA Thomas Treating

**LOCATION:** Foot of Nelson (Easy) Street

Folkston, Charlton County, GA 31537

Latitude 30 ° 49 ' 24 " N Longitude 82 ° 00 ' 26 " W

ACREAGE PARCEL NUMBER

DATE LISTED

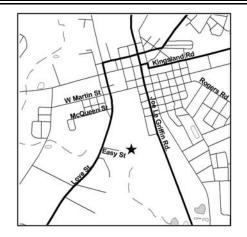
36.8 F022-004 6/29/1994

### LAST KNOWN PROPERTY OWNER:

Margo State Line, Inc.

PO Box 68

Folkston, GA 31537



# STATUS OF CLEANUP ACTIVITIES:

Hazardous Site Response Act cleanup levels have been met for source materials and soil. Cleanup activities are being conducted for groundwater.

CLEANUP PRIORITY: The Director has designated this site as a Class V

# GA EPD DIRECTOR'S DETERMINATION REGARDING CORRECTIVE ACTION:

The Director has determined that this site requires corrective action.

# REGULATED SUBSTANCES RELEASED, AND THREATS TO HUMAN HEALTH AND ENVIRONMENT POSED BY THE RELEASE:

This site has a known release of Arsenic in groundwater at levels exceeding the reportable quantity. No human exposure via drinking water is suspected from this release. The nearest drinking water well is less than 0.5 miles from the area affected by the release.

This site has a known release of Arsenic in soil at levels exceeding the reportable quantity. This site has limited access. The nearest resident individual is between 301 and 1000 feet from the area affected by the release.

Substance Name	GW Soil	Substance Name	GW Soil
Arsenic	<b>~</b>	Chromium	<b>V V</b>
Copper		Pentachlorophenol	<b>✓</b> □

SITE NAME: W. F. Harris & Sons Wood Preserving

**LOCATION:** 1261 Willingham Springs Road

Thomaston, Upson County, GA 30286

Latitude 32 ° 57 ' 36 " N Longitude 84 ° 24 ' 39 " W

ACREAGE PARCEL NUMBER

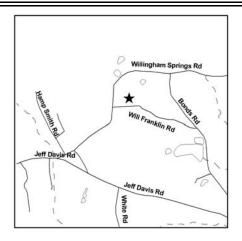
DATE LISTED

5 020 027

6/29/1994

### LAST KNOWN PROPERTY OWNER:

Ray Ellerbee 2509 Coatbridge Drive Austin, TX 78745



### STATUS OF CLEANUP ACTIVITIES:

Cleanup activities are being conducted for source materials and soil. Hazardous Site Response Act cleanup levels have been met for groundwater.

CLEANUP PRIORITY: The Director has designated this site as a Class I

# GA EPD DIRECTOR'S DETERMINATION REGARDING CORRECTIVE ACTION:

The Director has determined that this site requires corrective action.

# REGULATED SUBSTANCES RELEASED, AND THREATS TO HUMAN HEALTH AND ENVIRONMENT POSED BY THE RELEASE:

This site has a release of Arsenic that exceeds a reportable quantity because it has the potential to contaminate groundwater. The nearest drinking water well is less than 0.5 miles from the area affected by the release.

This site has a known release of Arsenic in soil at levels exceeding the reportable quantity. This site has unlimited access. The nearest resident individual is between 301 and 1000 feet from the area affected by the release.

Substance Name	GW	Soil	Substance Name	GW Soil
Arsenic		<b>✓</b>		

SITE NAME: Akzo Coatings (Former)
LOCATION: 1202 East Parker Street

Baxley, Appling County, GA 31513

Latitude  $31^{\circ}46'14"N$  Longitude  $82^{\circ}19'45"W$ 

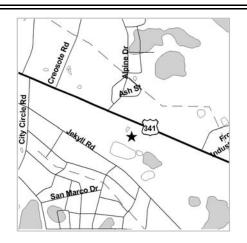
ACREAGE PARCEL NUMBER

**DATE LISTED** 6/29/1994 6/29/1994

21.81 S003-015 27.35 S003-001

### LAST KNOWN PROPERTY OWNER:

Lawter Inc. 200 N Lasalle St., Suite 2600 Chicago, IL 60601



# STATUS OF CLEANUP ACTIVITIES:

Cleanup activities are being conducted for source materials, soil, and groundwater.

CLEANUP PRIORITY: The Director has designated this site as a Class II

# GA EPD DIRECTOR'S DETERMINATION REGARDING CORRECTIVE ACTION:

Pending

# REGULATED SUBSTANCES RELEASED, AND THREATS TO HUMAN HEALTH AND ENVIRONMENT POSED BY THE RELEASE:

This site has a known release of Arsenic in groundwater at levels exceeding the reportable quantity. No human exposure via drinking water is suspected from this release. The nearest drinking water well is between 0.5 and 1 miles from the area affected by the release.

Substance Name	GW Soil	Substance Name	GW Soil
1,2-Dichloroethane	<b>✓</b>	Acetone	
Arsenic	<b>✓</b>	Benzene	
Chlorobenzene	<b>✓</b>	Chromium	
Ethylbenzene	<b>✓</b>	Lead	
Mercury	<b>✓</b>	Methyl chloride	
Toluene	<b>✓</b>	Vinyl chloride	
Xylenes	<b>✓</b>	Zinc	✓ □

SITE NAME: Gold Kist Chemical Blending Plant

120 Cape Road LOCATION:

Cordele, Crisp County, GA 31015

Latitude 31 ° 57 ' 12 " N Longitude 83 ° 42 ' 58 " W

**ACREAGE** PARCEL NUMBER

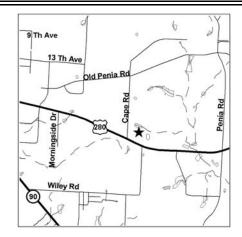
6.89

**DATE LISTED** 

6/29/1994

# 040 031 LAST KNOWN PROPERTY OWNER:

**Drexel Chemical Company** P.O. Box 13327 Memphis, TN 38113-0327



# STATUS OF CLEANUP ACTIVITIES:

Cleanup activities are being conducted for source materials, soil, and groundwater.

CLEANUP PRIORITY: The Director has designated this site as a Class V

### GA EPD DIRECTOR'S DETERMINATION REGARDING CORRECTIVE ACTION:

The Director has determined that this site requires corrective action.

# REGULATED SUBSTANCES RELEASED, AND THREATS TO HUMAN HEALTH AND ENVIRONMENT POSED BY THE RELEASE:

This site has a known release of Chlordane in soil at levels exceeding the reportable quantity. This site has unlimited access. The nearest resident individual is between 301 and 1000 feet from the area affected by the release.

Substance Name	GW 3011	Substance Name	GW Soil
1,1,2,2-Tetrachloroethane	<b>V</b>	Arsenic	
Chlordane	<b>✓</b>	DDD	
DDE		DDT	
Dichloromethane		Ethylbenzene	
Ethylene dibromide	<b>✓</b>	Methyl ethyl ketone	
Styrene	<b>✓</b>	Toxaphene	
Xylenes	<b>✓</b>		

SITE NAME: S&M Scrap Metal Company

**LOCATION:** Highway 82 East and Highway 319

Tifton, Tift County, GA 31794

Latitude 31 ° 26 ' 46 " N Longitude 83 ° 29 ' 21 " W

ACREAGE PARCEL NUMBER

DATE LISTED

6/29/1994



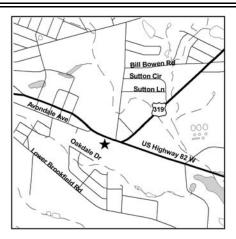
0060 002

J.V. Swearingen c/o Art Victor Walters

P.O. Box 3654

6.7

Douglas, GA 31534



# STATUS OF CLEANUP ACTIVITIES:

Cleanup activities are being conducted for source materials and soil. Investigations are being conducted to determine how much cleanup is necessary for groundwater.

CLEANUP PRIORITY: The Director has designated this site as a Class I

# GA EPD DIRECTOR'S DETERMINATION REGARDING CORRECTIVE ACTION:

The Director has determined that this site requires corrective action.

# REGULATED SUBSTANCES RELEASED, AND THREATS TO HUMAN HEALTH AND ENVIRONMENT POSED BY THE RELEASE:

This site has a release of Chlordane that exceeds a reportable quantity because it has the potential to contaminate groundwater. The nearest drinking water well is less than 0.5 miles from the area affected by the release.

This site has a known release of Chlordane in soil at levels exceeding the reportable quantity. This site has limited access. The nearest resident individual is less than 300 feet from the area affected by the release.

Substance Name	GW Soil	Substance Name	GW Soil
Acenaphthene		Acetone	
alpha-Benzenehexachloride		Anthracene	
Antimony		Aroclor 1248	
Arsenic		Barium	
Benzene		Benzo(a)anthracene	
Benzo(a)pyrene		Benzo(b)fluoranthene	
Benzo(ghi)perylene		Benzo(k)fluoranthene	
Beryllium		Cadmium	
Chlordane	<b>✓</b>	Chromium	
Chrysene		Cis-1,2-Dichloroethene	
Copper		Cumene	
DDD		DDE	
DDT		delta-Benzenehexachloride	
Dibenzo(a,h)anthracene		Dicamba	
Dieldrin		Endosulfan (mixed isomers)	
Endrin		Ethylbenzene	
Fluoranthene		Fluorene	
Hexachlorobenzene		Indeno(1,2,3-cd)pyrene	
Isophorone		Lead	
Mercury		Methyl bromide	
Methyl ethyl ketone		Nickel	
PCBs		Pentachlorophenol	

# GEORGIA ENVIRONMENTAL PROTECTION DIVISION HAZARDOUS SITE INVENTORY

Zinc

Phenanthrene **~** Pyrene **V ✓ ✓** Silver Selenium Tetrachloroethene **~** Thallium **~** Toluene **~** Toxaphene **~** Trichlorofluoromethane Vinyl acetate **V** Vinyl chloride Xylenes

**✓** 

10233

Site Number

SITE NAME: Union Camp Corp - Allen Blvd Landfill Allen Blvd next to SEPCO Substation LOCATION:

Savannah, Chatham County, GA 31401

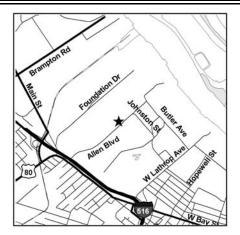
Latitude 32 ° 06 ' 07 " N Longitude 81 ° 07 ' 52 " W

**ACREAGE** PARCEL NUMBER

**DATE LISTED** 6/29/1994 1-0623-01-004 29.51

### LAST KNOWN PROPERTY OWNER:

International Paper Company P.O. Box 2118 Memphis, TN 38101



# STATUS OF CLEANUP ACTIVITIES:

Cleanup activities are being conducted for source materials and groundwater.

CLEANUP PRIORITY: The Director has designated this site as a Class IV

### GA EPD DIRECTOR'S DETERMINATION REGARDING CORRECTIVE ACTION:

The Director has determined that this site requires corrective action.

# REGULATED SUBSTANCES RELEASED, AND THREATS TO HUMAN HEALTH AND ENVIRONMENT POSED BY THE RELEASE:

This site has a known release of Lead in groundwater at levels exceeding the reportable quantity. No human exposure via drinking water is suspected from this release. The nearest drinking water well is between 1 and 2 miles from the area affected by the release.

Substance Name	GW Soil	Substance Name	GW Soil
Arsenic		Barium	
Cadmium		Chromium	
Lead	<b>✓ ✓</b>	Mercury	
Nickel	<b>✓ ✓</b>		
	<u> </u>	<u> </u>	

SITE NAME: Terry Creek Dredge Spoil Area

Terry & Dupree Creeks-east of US 17 & Torras Cause LOCATION:

Brunswick, Glynn County, GA 31523

Latitude 31 ° 10 ' 01 " N Longitude 81 ° 28 ' 04 " W

**ACREAGE** PARCEL NUMBER

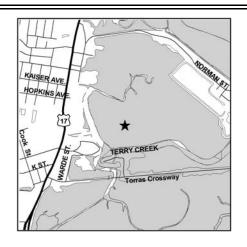
105

66

**DATE LISTED** Parcel 01-00144 6/29/1994 Parcel 01-00147 6/29/1994

### LAST KNOWN PROPERTY OWNER:

Hercules P.O. Box 1517 Brunswick, GA 31521-1517 Wells JW Lumber Company 1612 Wentworth Drive Montgomery, AL 36106



# STATUS OF CLEANUP ACTIVITIES:

Cleanup activities are being conducted for source materials, soil, and groundwater.

CLEANUP PRIORITY: The Director has designated this site as a Class II

# GA EPD DIRECTOR'S DETERMINATION REGARDING CORRECTIVE ACTION:

Pending

# REGULATED SUBSTANCES RELEASED, AND THREATS TO HUMAN HEALTH AND ENVIRONMENT POSED BY THE RELEASE:

This site has a known release of Toxaphene in soil at levels exceeding the reportable quantity. This site has unlimited access. The nearest resident individual is between 301 and 1000 feet from the area affected by the release.

Substance Name	GW Soil Substance Name	GW Soil
Toxaphene	✓ ✓	

SITE NAME: Oil Processing Corp (Former)

**Industrial Street** LOCATION:

Wrens, Jefferson County, GA 30833

Latitude 33 o 11 ' 21 " N Longitude 82 ° 23 ' 39 " W

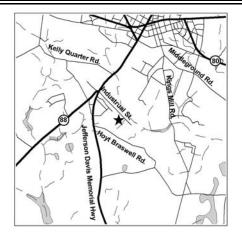
PARCEL NUMBER **ACREAGE** 

**DATE LISTED** 

8.31 0085 008 6/29/1994

### LAST KNOWN PROPERTY OWNER:

THCG Wrens, LLC c/o Hartz Mountain Industries 400 Plaza Drive, P.O. Box 1515 Secaucus, NJ 07094-3688



EPD received notification of a release to the following property(s), and determined on the indicated date that the property should be sublisted as part of this site.

**PARCEL NAME** ACREAGE PARCEL NUMBER DATE LISTED

Former Georgia Clay Mining

42.85 0085 021

6/22/2012

STATUS OF CLEANUP ACTIVITIES:

Cleanup activities are being conducted for source materials, soil, and groundwater.

CLEANUP PRIORITY: The Director has designated this site as a Class I

# GA EPD DIRECTOR'S DETERMINATION REGARDING CORRECTIVE ACTION:

The Director has determined that this site requires corrective action.

# REGULATED SUBSTANCES RELEASED, AND THREATS TO HUMAN HEALTH AND ENVIRONMENT POSED BY THE RELEASE:

This site has a known release of Vinyl chloride in groundwater at levels exceeding the reportable quantity. No human exposure via drinking water is suspected from this release. The nearest drinking water well is less than 0.5 miles from the area affected by the release.

Substance Name	GW Soil	Substance Name	GW Soil
1,2-Dichloroethane	<b>~</b>	Barium	
Benzene	<b>~</b>	Chromium	
Diethyl phthalate		Dimethyl phthalate	
Lead		Naphthalene	
PCBs		Phenol	
Tetrachloroethene	<b>✓</b>	Trichloroethene	
Vinyl chloride			

SITE NAME: Morgan Post Treating Impoundment LOCATION: North of 887 Waycross Highway

Homerville, Clinch County, GA 31634

Latitude 31 ° 02 ' 35 " N Longitude 82 ° 44 ' 04 " W

ACREAGE PARCEL NUMBER

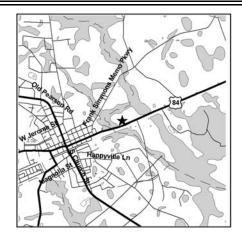
DATE LISTED

2 081 011A

6/29/1994

### LAST KNOWN PROPERTY OWNER:

John Albert Morgan 941 Waycross Highway Homerville, GA 31634



# STATUS OF CLEANUP ACTIVITIES:

Investigations are being conducted to determine how much cleanup is necessary for soil and groundwater. Cleanup activities are being conducted for source materials.

CLEANUP PRIORITY: The Director has designated this site as a Class II

# GA EPD DIRECTOR'S DETERMINATION REGARDING CORRECTIVE ACTION:

Pending

# REGULATED SUBSTANCES RELEASED, AND THREATS TO HUMAN HEALTH AND ENVIRONMENT POSED BY THE RELEASE:

This site has a release of Benzo(a)anthracene that exceeds a reportable quantity because it has the potential to contaminate groundwater. The nearest drinking water well is less than 0.5 miles from the area affected by the release.

This site has a known release of Benzo(a)anthracene in soil at levels exceeding the reportable quantity. This site has unlimited access. The nearest resident individual is between 301 and 1000 feet from the area affected by the release.

Substance Name	GW Soil	Substance Name	GW Soil
Arsenic		Benzo(a)anthracene	<b>✓ ✓</b>
Chromium		Copper	
Creosote			

SITE NAME: Lyndal Chemical (aka Chemical Processing of Georgia)

LOCATION: 1338 Coronet Drive

Dalton, Whitfield County, GA 30720

Latitude 34 ° 47 ' 44 " N Longitude 84 ° 57 ' 56 " W

ACREAGE PARCEL NUMBER

DATE LISTED 6/29/1994 6/29/1994

1.95 12-162-10-000 8.3 12-162-09-004

# LAST KNOWN PROPERTY OWNER:

Solvay USA, Inc., c/o Paul Nemanic P.O. Box CN7500, 8 Cedar Brook Drive Cranbury, NJ 08512-7500



#### STATUS OF CLEANUP ACTIVITIES:

Hazardous Site Response Act cleanup levels have been met for source materials, soil, and groundwater through institutional and engineering controls to eliminate or reduce present and future threats to human health and the environment.

CLEANUP PRIORITY: The Director has designated this site as a Class III

# GA EPD DIRECTOR'S DETERMINATION REGARDING CORRECTIVE ACTION:

The Director has determined that this site requires corrective action.

# REGULATED SUBSTANCES RELEASED, AND THREATS TO HUMAN HEALTH AND ENVIRONMENT POSED BY THE RELEASE:

This site has a known release of Vinyl chloride in groundwater at levels exceeding the reportable quantity. No human exposure via drinking water is suspected from this release. The nearest drinking water well is between 1 and 2 miles from the area affected by the release.

This site has a known release of Aroclor 1260 in soil at levels exceeding the reportable quantity. This site has limited access. The nearest resident individual is less than 300 feet from the area affected by the release.

Substance Name	GW Soil	Substance Name	GW Soil
1,2,4-Trichlorobenzene	<b>✓</b>	Acetone	
Aroclor 1260		Benzene	<b>✓ ✓</b>
bis(2-Ethylhexyl) phthalate		Chlorobenzene	
Cis-1,2-Dichloroethene	<b>✓</b>	Ethylbenzene	
Naphthalene		p-Dichlorobenzene	<b>✓</b> □
Tetrachloroethene		Toluene	<b>~</b>
trans-1,2-Dichloroethene		Trichloroethene	<b>✓</b>
Vinyl acetate		Vinyl chloride	
Xylenes	<b>✓</b>		

SITE NAME: Chemresol

2.81

LOCATION: 145 East Crispen Blvd

Brunswick, Glynn County, GA 31525

Latitude 31 ° 13 ' 38 " N Longitude 81 ° 31 ' 26 " W

ACREAGE PARCEL NUMBER

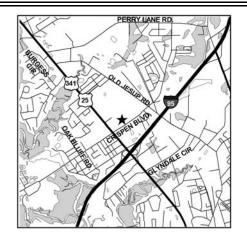
DATE LISTED

6/29/1994

### LAST KNOWN PROPERTY OWNER:

03-06320

David G. Stradman (current) 145 Crispen Blvd Brunswick, GA 31525



# STATUS OF CLEANUP ACTIVITIES:

Hazardous Site Response Act cleanup levels have been met for source materials and soil. Cleanup activities are being conducted for groundwater.

CLEANUP PRIORITY: The Director has designated this site as a Class II

# GA EPD DIRECTOR'S DETERMINATION REGARDING CORRECTIVE ACTION:

Pending

# REGULATED SUBSTANCES RELEASED, AND THREATS TO HUMAN HEALTH AND ENVIRONMENT POSED BY THE RELEASE:

This site has a known release of Zinc in groundwater at levels exceeding the reportable quantity. No human exposure via drinking water is suspected from this release. The nearest drinking water well is less than 0.5 miles from the area affected by the release.

This site has a known release of Dioxin in soil at levels exceeding the reportable quantity. This site has unlimited access. The nearest resident individual is between 301 and 1000 feet from the area affected by the release.

Substance Name	GW Soil	Substance Name	GW Soil
Dioxin		Zinc	

SITE NAME: Farmers Favorite Fertilizer

LOCATION: 315 4th Avenue (P.O. Box 1907)

Moultrie, Colquitt County, GA 31776

Latitude 31 ° 11 ' 04 " N Longitude 83 ° 46 ' 58 " W

ACREAGE PARCEL NUMBER

DATE LISTED

9.9 M034 001 2.48 M033 033 6/29/1994 6/29/1994



PCS Joint Venture, Ltd c/o PotashCorp 1101 Skokie Boulevard Suite 400 Northbrook, IL 60062



#### STATUS OF CLEANUP ACTIVITIES:

Cleanup activities are being conducted for source materials, soil, and groundwater.

CLEANUP PRIORITY: The Director has designated this site as a Class V

# GA EPD DIRECTOR'S DETERMINATION REGARDING CORRECTIVE ACTION:

The Director has determined that this site requires corrective action.

# REGULATED SUBSTANCES RELEASED, AND THREATS TO HUMAN HEALTH AND ENVIRONMENT POSED BY THE RELEASE:

This site has a known release of Lead in groundwater at levels exceeding the reportable quantity. No human exposure via drinking water is suspected from this release. The nearest drinking water well is less than 0.5 miles from the area affected by the release.

This site has a suspected release of Chromium in soil at levels exceeding the reportable quantity. This site has unlimited access. The nearest resident individual is between 301 and 1000 feet from the area affected by the release.

Substance Name	GW Soil	Substance Name	GW Soil
Antimony	<b>✓</b>	Arsenic	<b>V V</b>
Barium	<b>✓</b>	Benzo(a)anthracene	
Benzo(a)pyrene		Benzo(b)fluoranthene	
Beryllium	<b>✓</b>	Cadmium	<b>✓</b> ✓
Chromium	<b>✓</b>	Chrysene	
Copper	$\checkmark$	DDT	
Lead	<b>✓ ✓</b>	Mercury	<b>✓</b> ✓
Nickel	<b>✓</b>	Selenium	
Silver	<b>✓ ✓</b>	Thallium	
Toxaphene		Vanadium {reference only, not regulated substance}	
Zinc	<b>✓</b>		

SITE NAME: Griffith Oil Company Poplar Springs Road LOCATION:

Jefferson, Jackson County, GA 30549

Latitude 34 ° 03 ' 40 " N Longitude 83 ° 32 ' 50 " W

PARCEL NUMBER **ACREAGE** 

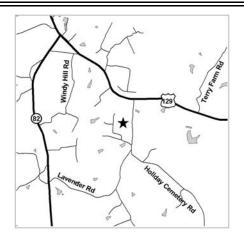
**DATE LISTED** 

6/29/1994

# 055 09F LAST KNOWN PROPERTY OWNER:

Troy Griffith 3527-135 Casper Dr. Gainesville, GA 30506

3.87



# STATUS OF CLEANUP ACTIVITIES:

Cleanup activities are being conducted for soil and groundwater. Hazardous Site Response Act cleanup levels have been met for source materials.

CLEANUP PRIORITY: The Director has designated this site as a Class I

# GA EPD DIRECTOR'S DETERMINATION REGARDING CORRECTIVE ACTION:

The Director has determined that this site requires corrective action.

# REGULATED SUBSTANCES RELEASED, AND THREATS TO HUMAN HEALTH AND ENVIRONMENT POSED BY THE RELEASE:

This site has a known release of Tetrachloroethene in groundwater at levels exceeding the reportable quantity. This release has resulted in known human exposure greater than or equal to the MCL for Tetrachloroethene.

This site has a known release of Benzene in soil at levels exceeding the reportable quantity. This site has unlimited access. The nearest resident individual is between 301 and 1000 feet from the area affected by the release.

Substance Name	GW Soil	Substance Name	GW Soil
1,1,1-Trichloroethane	<b>V</b>	1,1-Dichloroethene	<b>~</b>
Benzene	<b>✓</b> ✓	Cis-1,2-Dichloroethene	
Dichloromethane		Ethylbenzene	
Ethylbenzene		Methyl ethyl ketone	
Naphthalene		Tetrachloroethene	
Toluene		Trichloroethene	
Vinyl chloride	<b>✓</b> □		
<u> </u>			

SITE NAME: Automatic Sprinkler Corporation of America (Former)

162 East Meadowlake Pkwy LOCATION:

Swainsboro, Emanuel County, GA 30401

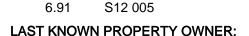
Latitude  $32^{\circ}34'54"N$ Longitude 82 ° 18 ' 47 " W

PARCEL NUMBER **ACREAGE** 

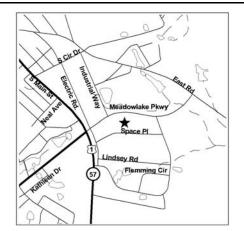
6.91

**DATE LISTED** 

2/16/1999



**Emanuel County Development Authority** 124 North Main St. Swainsboro, GA 30401



EPD received notification of a release to the following property(s), and determined on the indicated date that the property should be sublisted as part of this site.

**PARCEL NAME** ACREAGE PARCEL NUMBER DATE LISTED STI Properties, Inc. 5.3 S12 004 2/16/1999

STATUS OF CLEANUP ACTIVITIES:

Cleanup activities are being conducted for source materials, soil, and groundwater.

CLEANUP PRIORITY: The Director has designated this site as a Class V

# GA EPD DIRECTOR'S DETERMINATION REGARDING CORRECTIVE ACTION:

The Director has determined that this site requires corrective action.

# REGULATED SUBSTANCES RELEASED, AND THREATS TO HUMAN HEALTH AND ENVIRONMENT POSED BY THE RELEASE:

This site has a known release of Lead in groundwater at levels exceeding the reportable quantity. No human exposure via drinking water is suspected from this release. The nearest drinking water well is less than 0.5 miles from the area affected by the release.

This site has a known release of Lead in soil at levels exceeding the reportable quantity. This site has unlimited access. The nearest resident individual is less than 300 feet from the area affected by the release.

REGULATED GODOTANOEG.			
Substance Name	GW Soil	Substance Name	GW Soil
1,1,1-Trichloroethane	<b>✓</b>	1,1,2-Trichloro-1,2,2-trifluoroethane	<b>V</b>
1,1,2-Trichloroethane	<b>✓</b>	1,1-Dichloroethane	
1,1-Dichloroethene	<b>✓</b>	Acetone	
Benzene	<b>✓</b>	bis(2-Ethylhexyl) phthalate	
Cadmium	<b>✓</b>	Chloroethane	
Chloroform	<b>✓</b>	Chromium	<b>✓</b>
Cis-1,2-Dichloroethene	<b>✓</b>	Copper	<b>✓</b>
Ethylbenzene	<b>✓</b>	Lead	
Mercury		Tetrachloroethene	<b>✓</b>
Toluene	<b>✓</b>	trans-1,2-Dichloroethene	
Trichloroethene	<b>✓</b>	Vinyl chloride	
Xylenes	<b>✓</b>	Zinc	<b>✓</b>

SITE NAME: University of Georgia - Milledge Avenue Site

2450 S Milledge Avenue LOCATION:

Athens, Clarke County, GA 30606

Latitude  $33^{\circ}54'21"N$ Longitude 83 ° 23 ' 07 " W

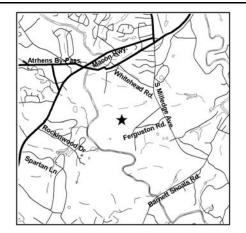
**ACREAGE** PARCEL NUMBER **DATE LISTED** 

6/29/1994

183 010 LAST KNOWN PROPERTY OWNER:

> **Board of Regents** N Lumpkin Street Athens, GA 30605

2094.97



## STATUS OF CLEANUP ACTIVITIES:

Cleanup activities are being conducted for source materials and groundwater.

CLEANUP PRIORITY: The Director has designated this site as a Class IV

#### GA EPD DIRECTOR'S DETERMINATION REGARDING CORRECTIVE ACTION:

The Director has determined that this site requires corrective action.

## REGULATED SUBSTANCES RELEASED, AND THREATS TO HUMAN HEALTH AND ENVIRONMENT POSED BY THE RELEASE:

This site has a known release of Lead in groundwater at levels exceeding the reportable quantity. No human exposure via drinking water is suspected from this release. The nearest drinking water well is between 0.5 and 1 miles from the area affected by the release.

Substance Name	GW Soil	Substance Name	GW Soil
1,1,2,2-Tetrachloroethane	<b>✓</b>	1,2,3-Trichloropropane	<b>~</b>
1,2-Dichloroethane	<b>✓</b>	1,2-Dichloropropane	
Acetone	<b>✓</b>	Barium	
Benzene	<b>✓</b>	Carbon tetrachloride	
Chlorobenzene	<b>✓</b>	Chloroform	
Cis-1,2-Dichloroethene	<b>✓</b>	Dibromochloropropane	
Dichloromethane	<b>✓</b>	Ethylbenzene	
Lead	<b>✓</b>	Mercury	
Methyl ethyl ketone		Methyl isobutyl ketone	
Naphthalene		p-Dichlorobenzene	
Tetrachloroethene	<b>✓</b>	Toluene	
trans-1,2-Dichloroethene	<b>✓</b>	Trichloroethene	
Vinyl chloride	<b>✓</b>	Xylenes	<b>~</b>
Zinc			

SITE NAME: Hall County - Allen Creek Sanitary Landfill

Map H-23, Parcel 84

LOCATION: 2665 Allen Creek Road

Gainesville, Hall County, GA 30507

Latitude 34 ° 15 ' 12 " N Longitude 83 ° 46 ' 32 " W

ACREAGE PARCEL NUMBER

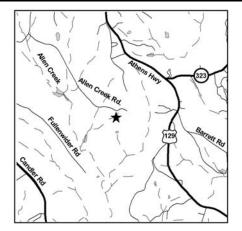
DATE LISTED

6/29/1994

LAST KNOWN PROPERTY OWNER:

Hall County
P.O. Drawer 1435
Gainesville, GA 30503

150



## STATUS OF CLEANUP ACTIVITIES:

Cleanup activities are being conducted for source materials and groundwater.

CLEANUP PRIORITY: The Director has designated this site as a Class IV

#### GA EPD DIRECTOR'S DETERMINATION REGARDING CORRECTIVE ACTION:

The Director has determined that this site requires corrective action.

## REGULATED SUBSTANCES RELEASED, AND THREATS TO HUMAN HEALTH AND ENVIRONMENT POSED BY THE RELEASE:

This site has a known release of Vinyl chloride in groundwater at levels exceeding the reportable quantity. No human exposure via drinking water is suspected from this release. The nearest drinking water well is less than 0.5 miles from the area affected by the release.

Substance Name	GW Soil	Substance Name	GW Soil
1,1,1-Trichloroethane	<b>✓</b>	1,1-Dichloroethane	
1,1-Dichloroethene		1,2-Dichloroethane	
1,2-Dichloropropane	<b>✓</b>	2,4-Dichlorophenoxyacetic acid, salts and esters	
Acetone		Arsenic	
Barium		Benzene	
Beryllium		Cadmium	$\checkmark$
Chlorobenzene		Chloroethane	
Chromium		Cis-1,2-Dichloroethene	
Cobalt {reference only, not regulated substance}		Dichlorodifluoromethane	
Dichloromethane		Ethylbenzene	
Lead		Nickel	
p-Dichlorobenzene		Tetrachloroethene	
Toluene		Trichloroethene	
Trichlorofluoromethane		Vinyl chloride	
Xylenes			

SITE NAME: Cheatham Road Landfill (Phase 2 Cobb County)

2500 Pitner Road LOCATION:

Acworth, Cobb County, GA 30101-4481

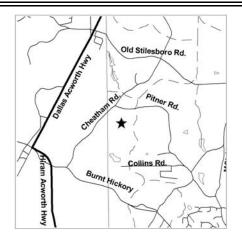
Latitude 34 ° 00 ' 50 " N Longitude 84 ° 44 ' 12 " W

PARCEL NUMBER **DATE LISTED ACREAGE** 10.5522 20015300270 6/29/1994 20019000010 73.4 51.6 20015300020

6/29/1994 6/29/1994

## LAST KNOWN PROPERTY OWNER:

Cobb County Board of Commisioners 100 Cherokee Street, Suite 300 Marietta, GA 30090-9680



#### STATUS OF CLEANUP ACTIVITIES:

Cleanup activities are being conducted for source materials and groundwater.

CLEANUP PRIORITY: The Director has designated this site as a Class IV

#### GA EPD DIRECTOR'S DETERMINATION REGARDING CORRECTIVE ACTION:

The Director has determined that this site requires corrective action.

#### REGULATED SUBSTANCES RELEASED, AND THREATS TO HUMAN HEALTH AND ENVIRONMENT POSED BY THE RELEASE:

This site has a known release of Vinyl chloride in groundwater at levels exceeding the reportable quantity. No human exposure via drinking water is suspected from this release. The nearest drinking water well is between 1 and 2 miles from the area affected by the release.

Substance Name	GW Soil	Substance Name	GW Soil
Barium	<b>~</b>	Benzene	<b>~</b>
Cadmium		Chlorobenzene	
Chloroform	<b>~</b>	Chromium	
Cis-1,2-Dichloroethene		Lead	
Nickel	<b>~</b>	p-Dichlorobenzene	
Tetrachloroethene	<b>~</b>	Trichloroethene	
Vinyl chloride		Xylenes	

SITE NAME: Miller Bottom Road Landfill

**LOCATION:** Miller Bottom Road

Conyers, Rockdale County, GA 30207

Latitude 33 ° 44 ' 32 " N Longitude 83 ° 55 ' 33 " W

ACREAGE PARCEL NUMBER

117

DATE LISTED

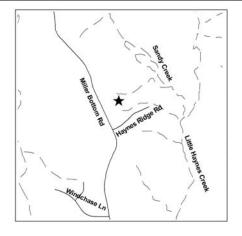
6/29/1994

#### LAST KNOWN PROPERTY OWNER:

083001004A

Conyers/Rockdale County P.O. Box 289

Conyers, GA 30207-0289



## STATUS OF CLEANUP ACTIVITIES:

Cleanup activities are being conducted for source materials and groundwater.

CLEANUP PRIORITY: The Director has designated this site as a Class IV

#### GA EPD DIRECTOR'S DETERMINATION REGARDING CORRECTIVE ACTION:

The Director has determined that this site requires corrective action.

## REGULATED SUBSTANCES RELEASED, AND THREATS TO HUMAN HEALTH AND ENVIRONMENT POSED BY THE RELEASE:

This site has a known release of Tetrachloroethene in groundwater at levels exceeding the reportable quantity. No human exposure via drinking water is suspected from this release. The nearest drinking water well is less than 0.5 miles from the area affected by the release.

Substance Name	GW Soil	Substance Name	GW Soil
1,1,1-Trichloroethane	<b>~</b>	1,1-Dichloroethane	
1,1-Dichloroethene	<b>~</b>	1,2-Dichloroethane	
Acetone	<b>~</b>	Benzene	
Chloroethane	<b>~</b>	Chromium	
Cis-1,2-Dichloroethene	<b>~</b>	Dichlorodifluoromethane	
Dichloromethane	<b>~</b>	Tetrachloroethene	
Trichloroethene	<b>~</b>	Trichlorofluoromethane	
Vinyl chloride	<b>~</b>	Zinc	

SITE NAME: Speedway SR 324 Landfill LOCATION: 967 Carl Bethlehem Road

Winder, Barrow County, GA 30680

Latitude 33 ° 58 ' 08 " N Longitude 83 ° 46 ' 24 " W

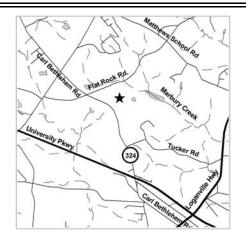
ACREAGE PARCEL NUMBER

DATE LISTED 6/29/1994 6/29/1994

2.23 XX051 059A 95.14 XX051 059

### LAST KNOWN PROPERTY OWNER:

Republic Services of Georgia Lmited Partnership 18500 North Allied Way Phoenix, AZ 85054



#### STATUS OF CLEANUP ACTIVITIES:

Cleanup activities are being conducted for source materials and groundwater.

CLEANUP PRIORITY: The Director has designated this site as a Class IV

## GA EPD DIRECTOR'S DETERMINATION REGARDING CORRECTIVE ACTION:

The Director has determined that this site requires corrective action.

## REGULATED SUBSTANCES RELEASED, AND THREATS TO HUMAN HEALTH AND ENVIRONMENT POSED BY THE RELEASE:

This site has a known release of Arsenic in groundwater at levels exceeding the reportable quantity. No human exposure via drinking water is suspected from this release. The nearest drinking water well is less than 0.5 miles from the area affected by the release.

Substance Name	GW Soil	Substance Name	GW Soil
1,1-Dichloroethane		Arsenic	
Benzene		Cis-1,2-Dichloroethene	
Dichloromethane		Mercury	
Tetrachloroethene		Trichlorofluoromethane	
Xylenes	<b>~</b>		

SITE NAME: Clinch County - Smith Road Landfill Phase 1 (SL)

Smith Road LOCATION:

20

Homerville, Clinch County, GA 31634

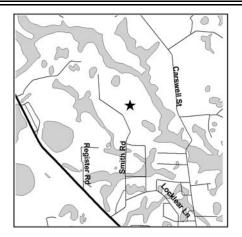
Latitude 31 ° 04 ' 13 " N Longitude 82 ° 45 ' 35 " W

**ACREAGE** PARCEL NUMBER **DATE LISTED** 

6/29/1994

062 016 LAST KNOWN PROPERTY OWNER:

> Clinch County 100 Court Square Homerville, GA 31634



## STATUS OF CLEANUP ACTIVITIES:

Cleanup activities are being conducted for source materials and groundwater.

CLEANUP PRIORITY: The Director has designated this site as a Class IV

#### GA EPD DIRECTOR'S DETERMINATION REGARDING CORRECTIVE ACTION:

The Director has determined that this site requires corrective action.

## REGULATED SUBSTANCES RELEASED, AND THREATS TO HUMAN HEALTH AND ENVIRONMENT POSED BY THE RELEASE:

This site has a known release of Chromium in groundwater at levels exceeding the reportable quantity. No human exposure via drinking water is suspected from this release. The nearest drinking water well is less than 0.5 miles from the area affected by the release.

Substance Name	GW Soil	Substance Name	GW Soil
1,1,1-Trichloroethane		1,1-Dichloroethane	<b>~</b>
1,1-Dichloroethene		Arsenic	<b>✓</b> □
Benzene		Cadmium	
Carbon disulfide		Chlorobenzene	
Chloroethane		Chromium	
Dichloromethane		Ethylbenzene	
Lead		Naphthalene	
Toluene		Vinyl chloride	
Xylenes			

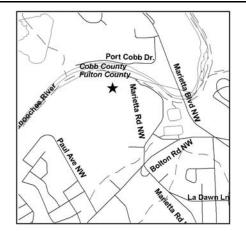
SITE NAME: Southern States Landfill

LOCATION: Bolton Road between Marietta Blvd and South Cobb D

Atlanta, Fulton County, GA 30339

Latitude 33 ° 49 ' 33 " N Longitude 84 ° 27 ' 55 " W

ACREAGE	PARCEL NUMBER	DATE LISTED
4.17	17 0254 LL0065	6/29/1994
35	17 0243 LL0192	6/29/1994
2.6	17 0243 LL0168	6/29/1994
19.06	17 0243 LL0184	6/29/1994



#### LAST KNOWN PROPERTY OWNER:

USA Waste - Waste Management, Inc.

3001 South Pioneer Drive

Smyrna, GA 30082

Georgia Waste System Inc.

P.O. Box 1450

Chicago, Illinois 60690

Chambers of Georgia Inc.

P.O. Box 1450

Chicago, Illinois 60690

#### STATUS OF CLEANUP ACTIVITIES:

Cleanup activities are being conducted for source materials and groundwater.

CLEANUP PRIORITY: The Director has designated this site as a Class IV

### GA EPD DIRECTOR'S DETERMINATION REGARDING CORRECTIVE ACTION:

The Director has determined that this site requires corrective action.

## REGULATED SUBSTANCES RELEASED, AND THREATS TO HUMAN HEALTH AND ENVIRONMENT POSED BY THE RELEASE:

This site has a known release of Cadmium in groundwater at levels exceeding the reportable quantity. No human exposure via drinking water is suspected from this release. The nearest drinking water well is less than 0.5 miles from the area affected by the release.

Substance Name	GW Soil	Substance Name	GW Soil
1,1-Dichloroethane	<b>✓</b>	Acetone	
Arsenic	<b>✓</b>	Cadmium	
Chlorobenzene	<b>✓</b>	Copper	<b>~</b>
Cresols	<b>✓</b>	Ethylbenzene	
Lead	<b>✓</b>	Methyl ethyl ketone	
Nickel	<b>✓</b>	Phenol	
Tetrachloroethene	<b>✓</b>	Thallium	
Toluene	<b>✓</b>	Trichloroethene	
Vanadium {reference only, not regulated substance}	<b>✓</b>	Vinyl chloride	

SITE NAME: Athens-Clarke County - Dunlap Rd (SL) MSWL

**LOCATION:** Hwy 78 East, Dunlap Road

Athens, Clarke County, GA 30601

Latitude 33 ° 55 ' 29 " N Longitude 83 ° 15 ' 48 " W

ACREAGE PARCEL NUMBER

289.29

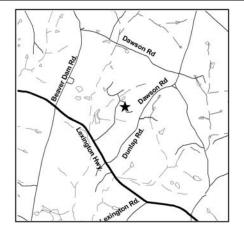
DATE LISTED

6/29/1994

LAST KNOWN PROPERTY OWNER:

302 011F

Athens-Clarke County Unified Government P.O. Box 1868 Athens, GA 30603-1868



## STATUS OF CLEANUP ACTIVITIES:

Cleanup activities are being conducted for source materials and groundwater.

CLEANUP PRIORITY: The Director has designated this site as a Class IV

#### GA EPD DIRECTOR'S DETERMINATION REGARDING CORRECTIVE ACTION:

The Director has determined that this site requires corrective action.

## REGULATED SUBSTANCES RELEASED, AND THREATS TO HUMAN HEALTH AND ENVIRONMENT POSED BY THE RELEASE:

This site has a known release of Vinyl chloride in groundwater at levels exceeding the reportable quantity. This release has resulted in known human exposure greater than or equal to the MCL for Vinyl chloride.

Substance Name	GW Soil	Substance Name	GW Soil
1,1,1-Trichloroethane	<b>✓</b>	1,1,2,2-Tetrachloroethane	<b>✓</b>
1,1-Dichloroethane		1,1-Dichloroethene	<b>✓</b>
1,2-Dichlorobenzene		Acetone	<b>✓</b> □
Benzene	<b>✓</b>	Beryllium	<b>✓</b> □
Chlorobenzene		Chloroethane	
Chromium	<b>✓</b>	Cis-1,2-Dichloroethene	<b>✓</b> □
Copper	<b>✓</b>	Dichloromethane	
Ethylbenzene		Lead	
Mercury	<b>✓</b>	Nickel	<b>✓</b> □
p-Dichlorobenzene	<b>✓</b>	Tetrachloroethene	<b>✓</b> □
Toluene	<b>✓</b>	trans-1,2-Dichloroethene	
Trichloroethene	<b>✓</b>	Trichlorofluoromethane	
Vinyl chloride	<b>✓</b>	Xylenes	<b>✓</b> □
Zinc	<b>✓</b>		

SITE NAME: Butts County - Brownlee Road Landfill

**LOCATION:** Brownlee Road

Jackson, Butts County, GA 30233

Latitude 33 ° 16 ' 27 " N Longitude 83 ° 58 ' 09 " W

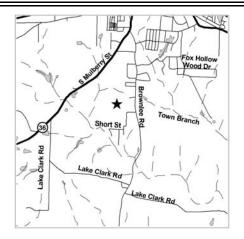
ACREAGE PARCEL NUMBER

DATE LISTED 6/29/1994 6/29/1994

4.71 00330-030-A00 95.19 00330-033-000

### LAST KNOWN PROPERTY OWNER:

Butts County Board of Commissioners 25 Third Street, Suite 4 Jackson, GA 30233



#### STATUS OF CLEANUP ACTIVITIES:

Cleanup activities are being conducted for source materials and groundwater.

CLEANUP PRIORITY: The Director has designated this site as a Class IV

#### GA EPD DIRECTOR'S DETERMINATION REGARDING CORRECTIVE ACTION:

The Director has determined that this site requires corrective action.

## REGULATED SUBSTANCES RELEASED, AND THREATS TO HUMAN HEALTH AND ENVIRONMENT POSED BY THE RELEASE:

This site has a known release of Chromium in groundwater at levels exceeding the reportable quantity. No human exposure via drinking water is suspected from this release. The nearest drinking water well is less than 0.5 miles from the area affected by the release.

GW Soil	Substance Name	GW Soil
<b>✓</b>	Barium	<b>✓</b>
<b>✓</b>	Beryllium	
<b>✓</b>	Chromium	
<b>✓</b>	Cobalt {reference only, not regulated substance}	
<b>✓</b>	Ethylbenzene	
<b>✓</b>	Nickel	
<b>✓</b>	Selenium	
<b>✓</b>	Trichloroethene	
<b>✓</b>	Xylenes	
<b>✓</b>		
		Barium  Beryllium  Chromium  Cobalt {reference only, not regulated substance}  Ethylbenzene  Nickel  Selenium  Trichloroethene  Xylenes

**SITE NAME:** Rabun Apparel (formerly Rabun Mills)

LOCATION: 398 Kellys Creek Road

Rabun Gap, Rabun County, GA 30568

Latitude 34 ° 57 ' 16 " N Longitude 83 ° 22 ' 45 " W

ACREAGE PARCEL NUMBER

8.38

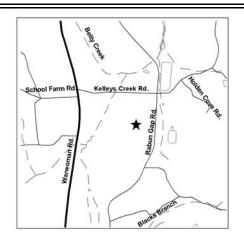
**DATE LISTED**6/29/1994
6/29/1994

96.1 048 028

LAST KNOWN PROPERTY OWNER:

048 027A

DEVELOPMENT AUTHORITY OF RABUN COUNTY 232 HIGHWAY 441 NORTH Clayton, GA 30525



Multitrade Rabun Gap, LLC, c/o Donald Scholl 4488 Onondaga Blvd Syracuse, NY 13219

#### STATUS OF CLEANUP ACTIVITIES:

Hazardous Site Response Act cleanup levels have been met for source materials and soil. Cleanup activities are being conducted for groundwater.

CLEANUP PRIORITY: The Director has designated this site as a Class I

#### GA EPD DIRECTOR'S DETERMINATION REGARDING CORRECTIVE ACTION:

The Director has determined that this site requires corrective action.

## REGULATED SUBSTANCES RELEASED, AND THREATS TO HUMAN HEALTH AND ENVIRONMENT POSED BY THE RELEASE:

This site has a known release of Chloroform in groundwater at levels exceeding the reportable quantity. No human exposure via drinking water is suspected from this release. The nearest drinking water well is less than 0.5 miles from the area affected by the release.

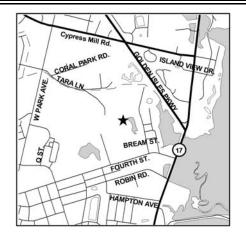
GW Soil	Substance Name	GW Soil
<b>~</b>	1,1-Dichloroethane	
	Barium	
	Carbon tetrachloride	
<b>✓</b>	Ethylbenzene	
	Phenol	
	Xylenes	
		1,1-Dichloroethane    Interpretation of the property of the pr

SITE NAME: 4th Street Landfill (Brunswick Airport)
4th St & Community Action Drive

Brunswick, Glynn County, GA 31520

Latitude 31 ° 11 ' 09 " N	Longitude 81 ° 28 ' 38 " W
---------------------------	----------------------------

ACREAGE	PARCEL NUMBER	DATE LISTED
2.11	03-08835	6/29/1994
2.38	01-07125	6/29/1994
3.36	03-08836	6/29/1994
4.87	01-07047	6/29/1994
5	01-06897	6/29/1994
43.62	01-06902	6/29/1994
49.5	01-06242	6/29/1994



#### LAST KNOWN PROPERTY OWNER:

Glynn County Board of Commissioners

701 "G" Street, 2nd Floor; Historic Glynn County

Courthouse

Brunswick, GA 31520

Glynn County Board of Education

512 "G" Street

Brunswick, GA 31520

City of Brunswick

601 Gloucester St.

Brunswick, GA 31520

#### STATUS OF CLEANUP ACTIVITIES:

Cleanup activities are being conducted for source materials and groundwater.

CLEANUP PRIORITY: The Director has designated this site as a Class I

#### GA EPD DIRECTOR'S DETERMINATION REGARDING CORRECTIVE ACTION:

The Director has determined that this site requires corrective action.

## REGULATED SUBSTANCES RELEASED, AND THREATS TO HUMAN HEALTH AND ENVIRONMENT POSED BY THE RELEASE:

This site has a known release of Lead in groundwater at levels exceeding the reportable quantity. No human exposure via drinking water is suspected from this release. The nearest drinking water well is less than 0.5 miles from the area affected by the release.

This site has a known release of Lead in soil at levels exceeding the reportable quantity. This site has limited access. The nearest resident individual is between 301 and 1000 feet from the area affected by the release.

Substance Name	GW Soil	Substance Name	GW Soil
Acenaphthene		Acenaphthylene	
Anthracene		Barium	
Benzene		Benzo(a)anthracene	
Benzo(a)pyrene		Benzo(b)fluoranthene	
Benzo(ghi)perylene		Benzo(k)fluoranthene	
bis(2-Ethylhexyl) phthalate		Chlorobenzene	
Chromium	<b>✓</b>	Chrysene	
Cumene		Dieldrin	
Endosulfan sulfate		Fluoranthene	

## GEORGIA ENVIRONMENTAL PROTECTION DIVISION HAZARDOUS SITE INVENTORY

Indeno(1,2,3-cd)pyrene **V V** Naphthalene p-Dichlorobenzene **~** Pyrene

Site Number

10282

Fluorene **~ ✓** Lead **PCBs ~** Phenanthrene **~** Tetrachloroethene **~** Toluene Toxaphene **✓** Xylenes

SITE NAME: Ben Hill County - Joshlyn Road MSWL

LOCATION: Joshlyn Rd

Fitzgerald, Ben Hill County, GA 31750

Latitude 31 ° 44 ' 36 " N Longitude 83 ° 12 ' 24 " W

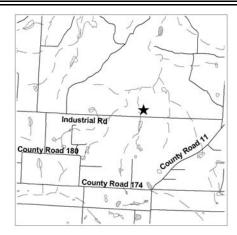
ACREAGE PARCEL NUMBER

DATE LISTED

61 410 29A 6/29/1994

### LAST KNOWN PROPERTY OWNER:

Fitzgerald-Ben Hill Co. Reg. Solid Waste Mgt. Authority City of Fitzgerald, 116 N Johnston Street Fitzgerald, GA 31750



#### STATUS OF CLEANUP ACTIVITIES:

Cleanup activities are being conducted for source materials and groundwater.

CLEANUP PRIORITY: The Director has designated this site as a Class IV

#### GA EPD DIRECTOR'S DETERMINATION REGARDING CORRECTIVE ACTION:

The Director has determined that this site requires corrective action.

## REGULATED SUBSTANCES RELEASED, AND THREATS TO HUMAN HEALTH AND ENVIRONMENT POSED BY THE RELEASE:

This site has a known release of Lead in groundwater at levels exceeding the reportable quantity. No human exposure via drinking water is suspected from this release. The nearest drinking water well is less than 0.5 miles from the area affected by the release.

Substance Name	GW Soil	Substance Name	GW Soil
Barium		Beryllium	
Chromium	<b>✓</b>	Cis-1,2-Dichloroethene	
Cobalt {reference only, not regulated substance}	<b>✓</b>	Copper	
Lead		p-Dichlorobenzene	
Toluene		Vanadium {reference only, not regulated substance}	
Zinc			

**SITE NAME:** Atlanta Fish Warehouse (Former)

**LOCATION:** 602 Means Street

Atlanta, Fulton County, GA 30318

Latitude 33 ° 46 ' 26 " N Longitude 84 ° 24 ' 26 " W

ACREAGE PARCEL NUMBER

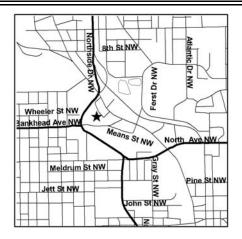
DATE LISTED

0.0909 LL 81 of 14th District, Lot 19-2

6/29/1994

#### LAST KNOWN PROPERTY OWNER:

Bobby C. Crowe 325 14th Street Atlanta, GA 30318



## STATUS OF CLEANUP ACTIVITIES:

Investigations are being conducted to determine how much cleanup is necessary for source materials, soil, and groundwater.

CLEANUP PRIORITY: The Director has designated this site as a Class II

## GA EPD DIRECTOR'S DETERMINATION REGARDING CORRECTIVE ACTION:

Pending

## REGULATED SUBSTANCES RELEASED, AND THREATS TO HUMAN HEALTH AND ENVIRONMENT POSED BY THE RELEASE:

This site has a known release of Lead in soil at levels exceeding the reportable quantity. This site has limited access. The nearest resident individual is between 301 and 1000 feet from the area affected by the release.

Substance Name	GW Soil Substance N	ame GW Soil
Lead	✓ ✓ Mercury	

SITE NAME: Button Gwinnett Landfill LOCATION: Arnold Road off Hwy 29

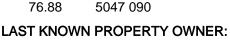
Lawrenceville, Gwinnett County, GA 30245

Latitude  $33^{\circ}55'24"N$  Longitude  $84^{\circ}02'47"W$ 

ACREAGE PARCEL NUMBER

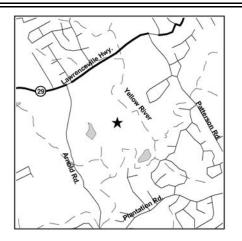
22.26

IBER DATE LISTED 6/29/1994 6/29/1994



5047 118

Waste Management 2859 Paces Ferry Road Suite 1600 Atlanta, GA 30339



#### STATUS OF CLEANUP ACTIVITIES:

Cleanup activities are being conducted for source materials and groundwater.

CLEANUP PRIORITY: The Director has designated this site as a Class IV

#### GA EPD DIRECTOR'S DETERMINATION REGARDING CORRECTIVE ACTION:

The Director has determined that this site requires corrective action.

# REGULATED SUBSTANCES RELEASED, AND THREATS TO HUMAN HEALTH AND ENVIRONMENT POSED BY THE RELEASE:

This site has a known release of Chromium in groundwater at levels exceeding the reportable quantity. No human exposure via drinking water is suspected from this release. The nearest drinking water well is between 0.5 and 1 miles from the area affected by the release.

Substance Name	GW Soil	Substance Name	GW Soil
1,1-Dichloroethane	<b>✓</b>	1,2-Dichlorobenzene	<b>✓</b>
1,2-Dichloropropane	<b>✓</b>	2,4-Dichlorophenoxyacetic acid, salts and esters	
alpha-Benzenehexachloride	<b>✓</b>	Barium	
Benzene		Benzo(a)pyrene	
beta-Benzenehexachloride		bis(2-Ethylhexyl) phthalate	
Chromium		Cis-1,2-Dichloroethene	
Cobalt {reference only, not regulated substance}		Copper	
Cresols	<b>✓</b>	DDT	
Dichlorodifluoromethane	<b>✓</b>	Diethyl phthalate	
Lead		Lindane	
Mercury	<b>✓</b>	Methyl ethyl ketone	
Nickel		p-Dichlorobenzene	
Selenium	<b>✓</b>	Silver	
Tetrachloroethene		trans-1,2-Dichloroethene	
Trichloroethene		Vanadium {reference only, not regulated substance}	
Vinyl chloride	<b>✓</b>	Zinc	

SITE NAME: Columbus Municipal Landfill

**LOCATION:** South Lumpkin Road

Columbus, Muscogee County, GA 31902

Latitude 32 ° 23 ' 38 " N Longitude 84 ° 57 ' 57 " W

ACREAGE PARCEL NUMBER

DATE LISTED 6/29/1994 6/29/1994

8.25 061 001 002 579.66 060 001 001

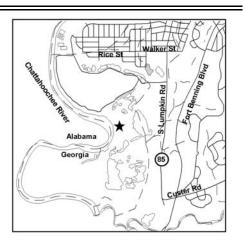
#### LAST KNOWN PROPERTY OWNER:

Columbus Consolidated Gov.; c/o: Mr. Ron

Smith

P.O. Box 1340

Columbus, GA 31902



#### STATUS OF CLEANUP ACTIVITIES:

Cleanup activities are being conducted for source materials and groundwater.

CLEANUP PRIORITY: The Director has designated this site as a Class IV

#### GA EPD DIRECTOR'S DETERMINATION REGARDING CORRECTIVE ACTION:

The Director has determined that this site requires corrective action.

## REGULATED SUBSTANCES RELEASED, AND THREATS TO HUMAN HEALTH AND ENVIRONMENT POSED BY THE RELEASE:

This site has a known release of Lead in groundwater at levels exceeding the reportable quantity. No human exposure via drinking water is suspected from this release. The nearest drinking water well is between 1 and 2 miles from the area affected by the release.

Substance Name	GW Soil	Substance Name	GW Soil
Antimony	<b>✓</b>	Barium	
Lead			
	·	·	<u> </u>

SITE NAME: Cordele-Crisp City-County Landfill

3354 Hwy 41 South LOCATION:

Cordele, Crisp County, GA 31015

Latitude 31 ° 51 ' 55 " N Longitude 83 ° 45 ' 06 " W

**ACREAGE** PARCEL NUMBER

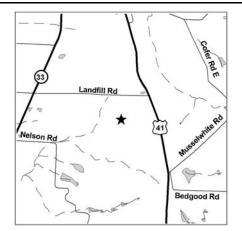
46.8

**DATE LISTED** 

6/29/1994



**Board of Commissioners of Crisp County** 210 South 7th Street Cordele, GA 31015



## STATUS OF CLEANUP ACTIVITIES:

Cleanup activities are being conducted for source materials and groundwater.

CLEANUP PRIORITY: The Director has designated this site as a Class IV

#### GA EPD DIRECTOR'S DETERMINATION REGARDING CORRECTIVE ACTION:

The Director has determined that this site requires corrective action.

## REGULATED SUBSTANCES RELEASED, AND THREATS TO HUMAN HEALTH AND ENVIRONMENT POSED BY THE RELEASE:

This site has a known release of Lead in groundwater at levels exceeding the reportable quantity. No human exposure via drinking water is suspected from this release. The nearest drinking water well is less than 0.5 miles from the area affected by the release.

GW Soil	Substance Name	GW Soil
<b>✓</b>	Barium	
<b>✓</b>	Cadmium	
<b>✓</b>	Chromium	
<b>✓</b>	Nickel	
<b>✓</b>	Zinc	
		Barium Cadmium Chromium Nickel

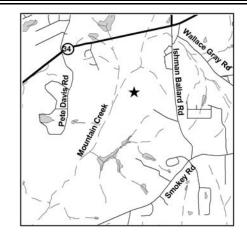
SITE NAME: Coweta County Landfill - Ishman Ballard Rd Phase 1A

**LOCATION:** Ishman Ballard Rd.

Newnan, Coweta County, GA 30263

Latitude 33 ° 22 ' 08 " N Longitude 84 ° 51 ' 24 " W

ACREAGE	PARCEL NUMBER	DATE LISTED
71.71	049 2015 001	6/29/1994
178	049 2016 001	6/29/1994
88.53	049 5001 002	6/29/1994
39.92	049 2015 001A	6/29/1994
191.57	049 5002 001	6/29/1994



#### LAST KNOWN PROPERTY OWNER:

Coweta County Board of Commissioners 22 East Broad Street Newnan, GA 30263

### STATUS OF CLEANUP ACTIVITIES:

Cleanup activities are being conducted for source materials and groundwater.

CLEANUP PRIORITY: The Director has designated this site as a Class IV

### GA EPD DIRECTOR'S DETERMINATION REGARDING CORRECTIVE ACTION:

The Director has determined that this site requires corrective action.

## REGULATED SUBSTANCES RELEASED, AND THREATS TO HUMAN HEALTH AND ENVIRONMENT POSED BY THE RELEASE:

This site has a known release of Vinyl chloride in groundwater at levels exceeding the reportable quantity. No human exposure via drinking water is suspected from this release. The nearest drinking water well is less than 0.5 miles from the area affected by the release.

Substance Name	GW Soil	Substance Name	GW Soil
1,1-Dichloroethane	<b>✓</b>	1,1-Dichloroethene	<b>V</b>
Acetone		Arsenic	
Barium		Benzene	
beta-Benzenehexachloride		Cadmium	
Carbon disulfide	<b>✓</b>	Chlorobenzenes	
Chloroform		Chromium	
Cis-1,2-Dichloroethene	<b>✓</b>	Copper	
Dibromochloropropane		Dichloromethane	
Ethylene dibromide		Lead	
Lindane		Nickel	
p-Dichlorobenzene	<b>✓</b>	Phenol	<b>✓</b> □
Tetrachloroethene		Trichloroethene	
Vinyl chloride		Xylenes	
Zinc	<b>✓</b>		

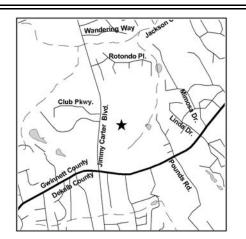
SITE NAME: Crymes Landfill

**LOCATION:** 6321 Lawrenceville Hwy

Tucker, Gwinnett County, GA 30084

Latitude 33 ° 52 ' 19 " N Longitude 84 ° 11 ' 07 " W

ACREAGE	PARCEL NUMBER	DATE LISTED
2.98	6140 032	1/7/1994
16.48	6139 017	1/7/1994
0.92	6140 028	1/7/1994
90.58	6140 008	1/7/1994



#### LAST KNOWN PROPERTY OWNER:

Estate of Frances Crymes, c/o Ms. Mildred

Sullivan

5605 Golf Club Drive

Braselton, GA 30517

Estate of Joseph E. Cheeley, Jr. c/o Joseph E.

Cheeley III

1400 Buford Hwy, Suite E-3

Buford, GA 30518-8726

Estate of Marion Clayton Crymes, c/o

Christopher A. Jones, PC

P.O. Box 1250

Cleveland, Ga 30528

EPD received notification of a release to the following property(s), and determined on the indicated date that the property should be sublisted as part of this site.

PARCEL NAMEACREAGEPARCEL NUMBERDATE LISTEDM&N LLC Property6.856139 0613/18/2005

#### STATUS OF CLEANUP ACTIVITIES:

Cleanup activities are being conducted for source materials and groundwater.

**CLEANUP PRIORITY:** The Director has designated this site as a Class I

#### GA EPD DIRECTOR'S DETERMINATION REGARDING CORRECTIVE ACTION:

The Director has determined that this site requires corrective action.

# REGULATED SUBSTANCES RELEASED, AND THREATS TO HUMAN HEALTH AND ENVIRONMENT POSED BY THE RELEASE:

This site has a known release of Vinyl chloride in groundwater at levels exceeding the reportable quantity. No human exposure via drinking water is suspected from this release. The nearest drinking water well is less than 0.5 miles from the area affected by the release.

This site has a known release of PCBs in soil at levels exceeding the reportable quantity. This site has unlimited access. The nearest resident individual is less than 300 feet from the area affected by the release.

Substance Name	GW Soil	Substance Name	GW Soil
1,1,1-Trichloroethane	<b>✓</b>	1,1-Dichloroethane	
1,2-Dichloroethane		1,2-Dichloropropane	
Acetone	<b>✓ ✓</b>	Benzene	
bis(2-Ethylhexyl) phthalate		Carbon disulfide	
Chlorobenzene	<b>✓ ✓</b>	Chloroethane	

# GEORGIA ENVIRONMENTAL PROTECTION DIVISION HAZARDOUS SITE INVENTORY

Chloroform **✓** Chromium **V ~** Cis-1,2-Dichloroethene Copper Dichloromethane **~** Dichlorobromomethane **✓** Ethylbenzene Lead **~** Methyl ethyl ketone Nickel | |\ |\ |\ **~ PCBs** p-Dichlorobenzene Phenol **✓** Tetrachloroethene **V** Toluene **~** Vinyl chloride **~** Xylenes Zinc **✓** 

10292

Site Number

SITE NAME: Walker Road Landfill (formerly 11th Street Landfill)

LOCATION: 11th Street & Walker Swamp Road

Macon, Bibb County, GA 31201

Latitude 32 ° 47 ' 56 " N Longitude 83 ° 36 ' 38 " W

ACREAGE PARCEL NUMBER

ST890016305

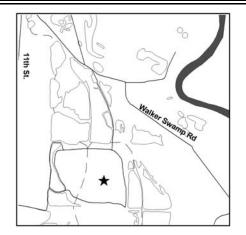
DATE LISTED

6/29/1994

LAST KNOWN PROPERTY OWNER:

City of Macon P.O. Box 247 Macon, GA 31201

170.81



## STATUS OF CLEANUP ACTIVITIES:

Cleanup activities are being conducted for source materials and groundwater.

CLEANUP PRIORITY: The Director has designated this site as a Class IV

#### GA EPD DIRECTOR'S DETERMINATION REGARDING CORRECTIVE ACTION:

The Director has determined that this site requires corrective action.

## REGULATED SUBSTANCES RELEASED, AND THREATS TO HUMAN HEALTH AND ENVIRONMENT POSED BY THE RELEASE:

This site has a known release of Lead in soil at levels exceeding the reportable quantity. This site has unlimited access. The nearest resident individual is between 1001 and 3000 feet from the area affected by the release.

Substance Name	GW Soil	Substance Name	GW Soil
Barium	<b>✓</b>	Cadmium	
Chromium		Lead	
Vinyl chloride		Xylenes	
Zinc			

SITE NAME: Ben Gober Landfill

LOCATION: 411 Mimosa Dr. (off US 29)

Tucker, Gwinnett County, GA 30084

Latitude 33 ° 52 ' 33 " N Longitude 84 ° 10 ' 40 " W

ACREAGE PARCEL NUMBER

6144 517

6/29/1994

6 6144 515 22 6144 001 6/29/1994 6/29/1994

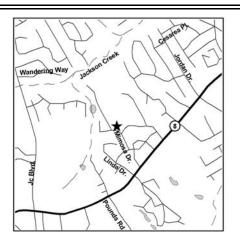
#### LAST KNOWN PROPERTY OWNER:

Estate of Ben Gober c/o Victor Deaton, Sr., Executor

5904 Mimosa Dr.

2

Tucker, GA 30084



#### STATUS OF CLEANUP ACTIVITIES:

Cleanup activities are being conducted for source materials and groundwater.

CLEANUP PRIORITY: The Director has designated this site as a Class II

#### GA EPD DIRECTOR'S DETERMINATION REGARDING CORRECTIVE ACTION:

Pending

## REGULATED SUBSTANCES RELEASED, AND THREATS TO HUMAN HEALTH AND ENVIRONMENT POSED BY THE RELEASE:

This site has a known release of Lead in groundwater at levels exceeding the reportable quantity. No human exposure via drinking water is suspected from this release. The nearest drinking water well is between 0.5 and 1 miles from the area affected by the release.

This site has a known release of Lead in soil at levels exceeding the reportable quantity. This site has unlimited access. The nearest resident individual is between 1001 and 3000 feet from the area affected by the release.

Substance Name	GW Soil	Substance Name	GW Soil
Arsenic		Barium	<b>V</b>
Chromium	<b>✓</b>	Copper	<b>V V</b>
Ethylbenzene		Lead	
Mercury		Nickel	<b>V V</b>
PCBs		Toluene	
Trichloroethene		Xylenes	
Zinc	<b>✓</b>		

SITE NAME: Old City Landfill

**LOCATION:** Intersection of Amanda Thomas Rd. and Barney Rd.

Hazlehurst, Jeff Davis County, GA 31539

Latitude 31 ° 53 ' 48 " N Longitude 82 ° 35 ' 18 " W

ACREAGE PARCEL NUMBER

DATE LISTED

6/29/1994

LAST KNOWN PROPERTY OWNER:

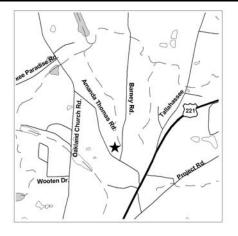
0060 055

Linda B. Brewer c/o Mike Souther

PO Box 978

10

Brunswick, GA 31521



## STATUS OF CLEANUP ACTIVITIES:

Cleanup activities are being conducted for source materials and groundwater.

CLEANUP PRIORITY: The Director has designated this site as a Class V

#### GA EPD DIRECTOR'S DETERMINATION REGARDING CORRECTIVE ACTION:

The Director has determined that this site requires corrective action.

## REGULATED SUBSTANCES RELEASED, AND THREATS TO HUMAN HEALTH AND ENVIRONMENT POSED BY THE RELEASE:

This site has a known release of Lead in groundwater at levels exceeding the reportable quantity. No human exposure via drinking water is suspected from this release. The nearest drinking water well is less than 0.5 miles from the area affected by the release.

This site has a known release of Lead in soil at levels exceeding the reportable quantity. This site has unlimited access. The nearest resident individual is less than 300 feet from the area affected by the release.

Substance Name	GW Soil	Substance Name	GW Soil
Arsenic		Barium	<b>✓ ✓</b>
Cadmium		Chromium	<b>✓ ✓</b>
Copper		Cyanides (soluble salts and complexes) n.o.s.	
DDE		DDT	
Lead	<b>✓</b>	Nickel	<b>✓ ✓</b>
Toluene		Zinc	<b>✓ ✓</b>

SITE NAME: Old Hazlehurst Solid Waste Disposal Site

**LOCATION:** McEachin Landing Road

Hazlehurst, Jeff Davis County, GA 31539

Latitude 31 ° 54 ' 01 " N Longitude 82 ° 35 ' 50 " W

ACREAGE PARCEL NUMBER

90.13

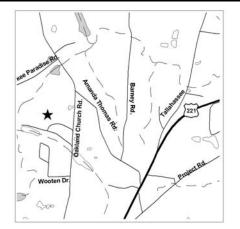
DATE LISTED

6/29/1994

LAST KNOWN PROPERTY OWNER:

0059 075

J. Elliott & John Clayton Carter 27 Woodhaven Dr. Hazlehurst, GA 31539



## STATUS OF CLEANUP ACTIVITIES:

Investigations are being conducted to determine how much cleanup is necessary for source materials and groundwater.

CLEANUP PRIORITY: The Director has designated this site as a Class II

## GA EPD DIRECTOR'S DETERMINATION REGARDING CORRECTIVE ACTION:

Pending

## REGULATED SUBSTANCES RELEASED, AND THREATS TO HUMAN HEALTH AND ENVIRONMENT POSED BY THE RELEASE:

This site has a known release of Chromium in groundwater at levels exceeding the reportable quantity. No human exposure via drinking water is suspected from this release. The nearest drinking water well is less than 0.5 miles from the area affected by the release.

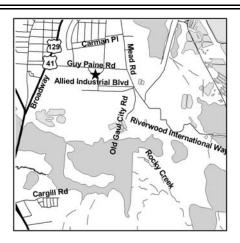
Substance Name	GW Soil	Substance Name	GW Soil
Antimony	<b>✓</b>	Arsenic	<b>✓</b> □
Barium	<b>✓ ✓</b>	Benzene	<b>✓</b> □
Beryllium	<b>✓</b>	Cadmium	<b>✓</b> □
Chlorobenzene	<b>~</b>	Chromium	
Copper		Cumene	
Diethyl phthalate	<b>✓</b> □	Ethylbenzene	<b>✓</b> □
Lead	<b>V</b>	Mercury	
Naphthalene	<b>~</b>	Nickel	
Selenium	<b>~</b>	Silver	
Zinc	<b>V</b>		

SITE NAME: Allied Industrial Park LOCATION: 600 Guy Paine Road

Macon, Bibb County, GA 31206

Latitude 32 ° 46 ' 37 " N	Longitude 83 ° 38 ' 36 " W
---------------------------	----------------------------

		•
ACREAGE	PARCEL NUMBER	DATE LISTED
2.07	Q1030078320	6/29/1994
3	Q1100016103	6/29/1994
2.01	Q1100013102-A	6/29/1994
4.25	Q1100014102-B	6/29/1994
3.77	Q1100015104	6/29/1994
28.78	Q1030064310	6/29/1994
19.35	Q1100017100A	6/29/1994
5.13	Q1030077319	6/29/1994
4.33	P1040163435	6/29/1994
139.45	P1040150411	6/29/1994
8.43	P1040164411-A	6/29/1994
4.86	Q1100020105	6/29/1994
14.12	Q1100021106	6/29/1994
1.5	Q1030073315-B	6/29/1994
3.5	Q1030066311	6/29/1994
1.5	Q1030072315-A	6/29/1994



## LAST KNOWN PROPERTY OWNER:

Macon-Bibb County Industrial Authority 600 Guy Paine Road - Bldg 102 Macon, GA 31206

#### STATUS OF CLEANUP ACTIVITIES:

Cleanup activities are being conducted for source materials, soil, and groundwater.

CLEANUP PRIORITY: The Director has designated this site as a Class II

#### GA EPD DIRECTOR'S DETERMINATION REGARDING CORRECTIVE ACTION:

Pending

## REGULATED SUBSTANCES RELEASED, AND THREATS TO HUMAN HEALTH AND ENVIRONMENT POSED BY THE RELEASE:

This site has a known release of Lead in groundwater at levels exceeding the reportable quantity. No human exposure via drinking water is suspected from this release. The nearest drinking water well is between 0.5 and 1 miles from the area affected by the release.

Substance Name	GW Soil	Substance Name	GW Soil
Barium	<b>V</b>	Chromium	<b>V</b>
Cis-1,2-Dichloroethene	<b>✓</b>	Lead	<b>✓ ✓</b>
Mercury		PCBs	
Tetrachloroethene	<b>✓</b>	Trichloroethene	<b>✓</b> □
Vinyl chloride	<b>✓</b>		

SITE NAME: Polk County Landfill

LOCATION: US Hwy 278 (4.4 miles east of Cedartown)

Cedartown, Polk County, GA 30125

Latitude 34 ° 00 ' 25 " N Longitude 85 ° 09 ' 53 " W

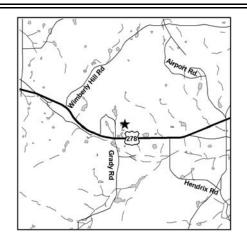
ACREAGE PARCEL NUMBER

DATE LISTED 6/29/1994

12 042-050 6/29/1994 115.93 042-049A 6/29/1994

#### LAST KNOWN PROPERTY OWNER:

Polk County PO Box 268 Cedartown, GA 30125



### STATUS OF CLEANUP ACTIVITIES:

Cleanup activities are being conducted for source materials and groundwater.

CLEANUP PRIORITY: The Director has designated this site as a Class IV

## GA EPD DIRECTOR'S DETERMINATION REGARDING CORRECTIVE ACTION:

The Director has determined that this site requires corrective action.

## REGULATED SUBSTANCES RELEASED, AND THREATS TO HUMAN HEALTH AND ENVIRONMENT POSED BY THE RELEASE:

This site has a known release of Nickel in groundwater at levels exceeding the reportable quantity. No human exposure via drinking water is suspected from this release. The nearest drinking water well is between 1 and 2 miles from the area affected by the release.

Substance Name	GW Soil	Substance Name	GW Soil
1,1-Dichloroethene	<b>~</b>	Cis-1,2-Dichloroethene	<b>V</b>
Nickel	<b>~</b>	Vinyl chloride	<b>✓</b> □

**SITE NAME:** Production Anodizing Corp./D.H. Farms

LOCATION: 1460 Industrial Blvd.

Adel, Cook County, GA 31620

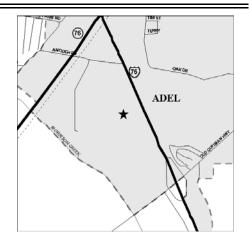
Latitude 31 ° 07 ' 08 " N Longitude 83 ° 26 ' 17 " W

ACREAGE PARCEL NUMBER

11.54 0040B 024 6/29/1994

#### LAST KNOWN PROPERTY OWNER:

Southern Cross Ties, LLC 50 North Lindsey Street Lenox, GA 31617



#### STATUS OF CLEANUP ACTIVITIES:

EPD has not yet directed the responsible parties to begin investigation or cleanup under the Hazardous Site Response Act for source materials, soil, and groundwater.

CLEANUP PRIORITY: The Director has designated this site as a Class I

#### GA EPD DIRECTOR'S DETERMINATION REGARDING CORRECTIVE ACTION:

The Director has determined that this site requires corrective action.

## REGULATED SUBSTANCES RELEASED, AND THREATS TO HUMAN HEALTH AND ENVIRONMENT POSED BY THE RELEASE:

This site has a known release of Chromium in groundwater at levels exceeding the reportable quantity. This release has resulted in suspected human exposure.

**DATE LISTED** 

This site has a known release of Chromium in soil at levels exceeding the reportable quantity. This site has limited access. The nearest resident individual is less than 300 feet from the area affected by the release.

Substance Name	GW Soil	Substance Name	GW Soil
Antimony		Arsenic	
Beryllium	<b>✓</b>	bis(2-Ethylhexyl) phthalate	
Chromium	<b>✓</b>	Copper	
Lead	<b>✓</b>	Mercury	
Nickel	<b>✓</b>	Zinc	

SITE NAME: T Street Dump
LOCATION: West end of T Street

Brunswick, Glynn County, GA 31520

Latitude  $31^{\circ} 09' 56" N$  Longitude  $81^{\circ} 30' 30" W$ 

ACREAGE PARCEL NUMBER

DATE LISTED

6/29/1994

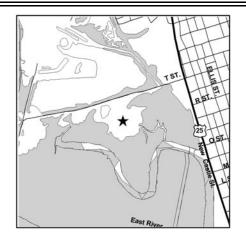
#### LAST KNOWN PROPERTY OWNER:

01-00180

Koch Cellulose P.O. Box 1438

95

Brunswick, GA 31521



## STATUS OF CLEANUP ACTIVITIES:

Cleanup activities are being conducted for source materials, soil, and groundwater.

CLEANUP PRIORITY: The Director has designated this site as a Class V

#### GA EPD DIRECTOR'S DETERMINATION REGARDING CORRECTIVE ACTION:

The Director has determined that this site requires corrective action.

## REGULATED SUBSTANCES RELEASED, AND THREATS TO HUMAN HEALTH AND ENVIRONMENT POSED BY THE RELEASE:

This site has a known release of Lead in groundwater at levels exceeding the reportable quantity. No human exposure via drinking water is suspected from this release. The nearest drinking water well is between 2 and 3 miles from the area affected by the release.

This site has a known release of Lead in soil at levels exceeding the reportable quantity. This site has unlimited access. The nearest resident individual is between 1001 and 3000 feet from the area affected by the release.

Substance Name	GW Soil	Substance Name	GW Soil
Antimony		Aroclor 1254	
Arsenic	<b>✓</b>	bis(2-Ethylhexyl) phthalate	<b>✓ ✓</b>
Cadmium	<b>V</b>	Chromium	<b>✓ ✓</b>
Cyanides (soluble salts and complexes) n.o.s.	<b>V</b>	Dichloromethane	
Ethylbenzene		Lead	<b>✓ ✓</b>
Mercury	<b>✓</b>	m-Xylene	
Nickel	<b>V</b>	p-Xylene	
Selenium	<b>V</b>	Toluene	
Trichlorofluoromethane	<b>✓</b>		

SITE NAME: Waynesboro Old City Dump

**LOCATION:** State Hwy 56 - 1.5 miles northeast of Waynesboro

Waynesboro, Burke County, GA 30830

Latitude 33 ° 06 ' 33 " N Longitude 81 ° 58 ' 09 " W

ACREAGE PARCEL NUMBER

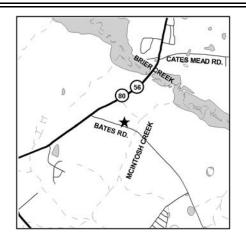
DATE LISTED

3.71 082A-023

6/29/1994

#### LAST KNOWN PROPERTY OWNER:

City of Waynesboro 628 Myrick Street Waynesboro, GA 30830



## STATUS OF CLEANUP ACTIVITIES:

Cleanup activities are being conducted for source materials and groundwater.

CLEANUP PRIORITY: The Director has designated this site as a Class II

#### GA EPD DIRECTOR'S DETERMINATION REGARDING CORRECTIVE ACTION:

Pending

## REGULATED SUBSTANCES RELEASED, AND THREATS TO HUMAN HEALTH AND ENVIRONMENT POSED BY THE RELEASE:

This site has a known release of Heptachlor epoxide in soil at levels exceeding the reportable quantity. This site has unlimited access. The nearest resident individual is between 1001 and 3000 feet from the area affected by the release.

Substance Name	GW Soil	Substance Name	GW Soil
Antimony		beta-Benzenehexachloride	
Chromium	<b>✓</b>	DDD	
DDE		DDT	
Dieldrin		Heptachlor epoxide	

**SITE NAME:** Forstmann & Company, Inc. (TCE spill)

**LOCATION:** 161 Nathaniel Drive

East Dublin, Laurens County, GA 31040

Latitude  $32^{\circ}32'05"N$  Longitude  $82^{\circ}52'47"W$ 

ACREAGE PARCEL NUMBER

242.04

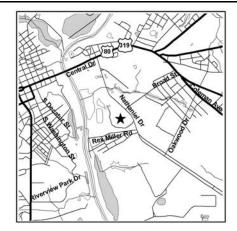
DATE LISTED

6/29/1994

LAST KNOWN PROPERTY OWNER:

E20D 001

T & M International Trading LLC 12709 Beechnut Street, #165 Houston, TX 77072



#### STATUS OF CLEANUP ACTIVITIES:

Hazardous Site Response Act cleanup levels have been met for source materials and soil. Cleanup activities are being conducted for groundwater.

CLEANUP PRIORITY: The Director has designated this site as a Class V

#### GA EPD DIRECTOR'S DETERMINATION REGARDING CORRECTIVE ACTION:

The Director has determined that this site requires corrective action.

# REGULATED SUBSTANCES RELEASED, AND THREATS TO HUMAN HEALTH AND ENVIRONMENT POSED BY THE RELEASE:

This site has a known release of Trichloroethylene in groundwater at levels exceeding the reportable quantity. No human exposure via drinking water is suspected from this release. The nearest drinking water well is less than 0.5 miles from the area affected by the release.

Substance Name	GW Soil	Substance Name	GW Soil
1,1,1-Trichloroethane	<b>✓</b>	1,1-Dichloroethane	<b>V</b>
1,1-Dichloroethene		Tetrachloroethene	
trans-1,2-Dichloroethene		Trichloroethene	<b>~</b>
Vinyl chloride	<b>✓</b>		

SITE NAME: Corners Cleaners/Corners Shopping Center

**LOCATION:** 2745 Sandy Plains Road

Marietta, Cobb County, GA 30060

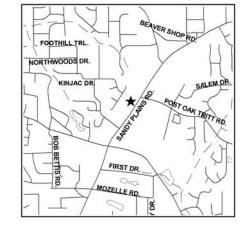
Latitude 34 ° 01 ' 04 " N Longitude 84 ° 29 ' 33 " W

ACREAGE PARCEL NUMBER DATE LISTED

 2.7
 16055700530
 6/29/1994

 6.24
 16055700120
 6/29/1994

 0.42
 16055700200
 6/29/1994



## LAST KNOWN PROPERTY OWNER:

MSC Naples, LLC c/o Glen Howell 925 S. Federal Highway Boca Raton, FL 33432

#### STATUS OF CLEANUP ACTIVITIES:

Hazardous Site Response Act cleanup levels have been met for source materials and soil. Cleanup activities are being conducted for groundwater.

CLEANUP PRIORITY: The Director has designated this site as a Class V

#### GA EPD DIRECTOR'S DETERMINATION REGARDING CORRECTIVE ACTION:

The Director has determined that this site requires corrective action.

## REGULATED SUBSTANCES RELEASED, AND THREATS TO HUMAN HEALTH AND ENVIRONMENT POSED BY THE RELEASE:

This site has a known release of Tetrachloroethene in groundwater at levels exceeding the reportable quantity. No human exposure via drinking water is suspected from this release. The nearest drinking water well is between 0.5 and 1 miles from the area affected by the release.

This site has a known release of Tetrachloroethene in soil at levels exceeding the reportable quantity. This site has unlimited access. The nearest resident individual is less than 300 feet from the area affected by the release.

Substance Name	GW Soil	Substance Name	GW Soil
1,2-Dichlorobenzene		Chloroform	
Cis-1,2-Dichloroethene		Dichlorobromomethane	
Dichlorodifluoromethane		Dichloromethane	
Tetrachloroethene		Trichloroethene	
Vinyl chloride			

**SITE NAME:** Palmetto Tire Fire

**LOCATION:** 0.4 miles N of Tommy Lee Cook Road

Palmetto, Coweta County, GA 30268

Latitude 33 ° 30 ' 36 " N Longitude 84 ° 43 ' 29 " W

ACREAGE PARCEL NUMBER

56.32

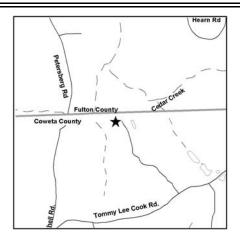
DATE LISTED

6/29/1994



093 8018 001

Lati, LLC 17 Executive Park Drive Atlanta, GA 30329



## STATUS OF CLEANUP ACTIVITIES:

Cleanup activities are being conducted for source materials and groundwater.

CLEANUP PRIORITY: The Director has designated this site as a Class II

#### GA EPD DIRECTOR'S DETERMINATION REGARDING CORRECTIVE ACTION:

Pending

## REGULATED SUBSTANCES RELEASED, AND THREATS TO HUMAN HEALTH AND ENVIRONMENT POSED BY THE RELEASE:

This site has a known release of Lead in soil at levels exceeding the reportable quantity. This site has limited access. The nearest resident individual is between 301 and 1000 feet from the area affected by the release.

Substance Name	GW Soil	Substance Name	GW Soil
Benzene	<b>✓</b>	Lead	

SITE NAME: Mathis Brothers - South Marbletop Road Landfill - NPL Site

**LOCATION:** South Marble Top Road

Lafayette, Walker County, GA 30728

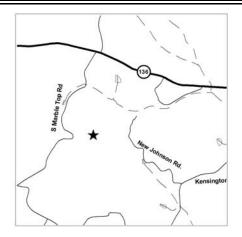
Latitude 34 ° 50 ' 42 " N Longitude 85 ° 21 ' 50 " W

ACREAGE PARCEL NUMBER DATE LISTED

22.072 0265 020 6/29/1994

#### LAST KNOWN PROPERTY OWNER:

Eula Lee and Mose Mathis 3782 Kensington Road Chickamauga, GA 30707



## STATUS OF CLEANUP ACTIVITIES:

Cleanup activities are being conducted for source materials and groundwater.

CLEANUP PRIORITY: The Director has designated this site as a Class IV

#### GA EPD DIRECTOR'S DETERMINATION REGARDING CORRECTIVE ACTION:

The Director has determined that this site requires corrective action.

## REGULATED SUBSTANCES RELEASED, AND THREATS TO HUMAN HEALTH AND ENVIRONMENT POSED BY THE RELEASE:

This site has a known release of Chromium in groundwater at levels exceeding the reportable quantity. No human exposure via drinking water is suspected from this release. The nearest drinking water well is between 1 and 2 miles from the area affected by the release.

Substance Name	GW Soil	Substance Name	GW Soil
1,1,1-Trichloroethane		Acetone	<b>✓ ✓</b>
Arsenic		Benzene	<b>✓ ✓</b>
Benzoic acid		Benzonitrile	
bis(2-Ethylhexyl) phthalate	<b>~</b>	Chromium	<b>✓</b> □
Dicamba		Dichloromethane	
Lindane		Naphthalene	
Toluene			

SITE NAME: Cedartown Industries - NPL Site

**LOCATION:** 404 South Furnace Street

Cedartown, Polk County, GA 30125

Latitude 34 ° 00 ' 32 " N Longitude 85 ° 15 ' 52 " W

ACREAGE PARCEL NUMBER

DATE LISTED

6/29/1994

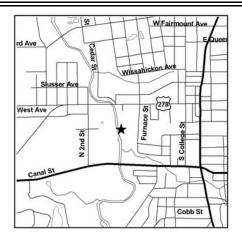
#### LAST KNOWN PROPERTY OWNER:

C12-028

WSP LLC P.O. Box 448

6.8

Cedartown, GA 30125



## STATUS OF CLEANUP ACTIVITIES:

Cleanup activities are being conducted for source materials, soil, and groundwater.

CLEANUP PRIORITY: The Director has designated this site as a Class IV

#### GA EPD DIRECTOR'S DETERMINATION REGARDING CORRECTIVE ACTION:

The Director has determined that this site requires corrective action.

# REGULATED SUBSTANCES RELEASED, AND THREATS TO HUMAN HEALTH AND ENVIRONMENT POSED BY THE RELEASE:

This site has a known release of Lead in groundwater at levels exceeding the reportable quantity. No human exposure via drinking water is suspected from this release. The nearest drinking water well is between 0.5 and 1 miles from the area affected by the release.

This site has a known release of Lead in soil at levels exceeding the reportable quantity. This site has limited access. The nearest resident individual is between 301 and 1000 feet from the area affected by the release.

Substance Name	GW	Soil	Substance Name	GW Soil
Antimony	<b>✓</b>	<b>✓</b>	Arsenic	<b>✓ ✓</b>
Barium	✓	<b>✓</b>	Beryllium	<b>✓ ✓</b>
bis(2-Ethylhexyl) phthalate	✓		Cadmium	<b>✓ ✓</b>
Chromium	✓	<b>✓</b>	Copper	<b>✓</b>
Dichloromethane	✓		Endrin	<b>✓</b> □
Lead	✓	<b>✓</b>	Nickel	<b>✓</b> □
PCBs	✓		Vinyl chloride	<b>✓</b> □
Zinc	✓	<b>✓</b>		

SITE NAME: Apollo Industries, Inc.

**LOCATION:** 1850 South Cobb Industrial Blvd

Smyrna, Cobb County, GA 30082

Latitude 33 ° 50 ' 12 " N Longitude 84 ° 30 ' 03 " W

ACREAGE PARCEL NUMBER

2.14

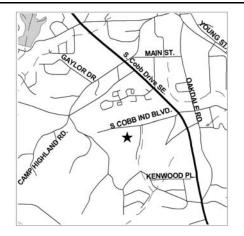
DATE LISTED

8/15/1994

LAST KNOWN PROPERTY OWNER:

17067800040

AMC Cobb Holdings, LLC 1141 Crest Valley Drive Atlanta, GA 30327



## STATUS OF CLEANUP ACTIVITIES:

Cleanup activities are being conducted for source materials, soil, and groundwater.

CLEANUP PRIORITY: The Director has designated this site as a Class V

#### GA EPD DIRECTOR'S DETERMINATION REGARDING CORRECTIVE ACTION:

The Director has determined that this site requires corrective action.

## REGULATED SUBSTANCES RELEASED, AND THREATS TO HUMAN HEALTH AND ENVIRONMENT POSED BY THE RELEASE:

This site has a known release of Vinyl chloride in groundwater at levels exceeding the reportable quantity. No human exposure via drinking water is suspected from this release. The nearest drinking water well is between 1 and 2 miles from the area affected by the release.

Substance Name	GW Soil	Substance Name	GW Soil
1,1,1-Trichloroethane	<b>V</b>	1,1-Dichloroethane	<b>V V</b>
1,1-Dichloroethene		1,2-Dichloroethane	<b>✓</b> □
Acetone	<b>✓</b> ✓	Chloroethane	
Chloroform		Cumene	
Diazinon		Dichloromethane	<b>✓</b>
m-Xylene		o-Xylene	
p-Xylene		Tetrachloroethene	<b>~</b>
Toluene		Trichloroethene	
Vinyl chloride			
<u> </u>			

SITE NAME: Polychem, LTD 2305 Dover Street

Dalton, Whitfield County, GA 30720

Latitude 34 ° 50 ' 37 " N Longitude 84 ° 58 ' 49 " W

ACREAGE PARCEL NUMBER

3

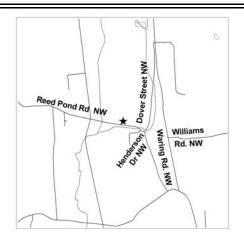
DATE LISTED

10/4/1994



12-032-01-014

Dover Farms Inc. 2208 Cleveland Highway Dalton, Ga 30721



## STATUS OF CLEANUP ACTIVITIES:

Cleanup activities are being conducted for source materials, soil, and groundwater.

CLEANUP PRIORITY: The Director has designated this site as a Class II

#### GA EPD DIRECTOR'S DETERMINATION REGARDING CORRECTIVE ACTION:

Pending

## REGULATED SUBSTANCES RELEASED, AND THREATS TO HUMAN HEALTH AND ENVIRONMENT POSED BY THE RELEASE:

This site has a known release of Tetrachloroethene in groundwater at levels exceeding the reportable quantity. No human exposure via drinking water is suspected from this release. The nearest drinking water well is between 0.5 and 1 miles from the area affected by the release.

Substance Name	GW Soil	Substance Name	GW Soil
1,1,1-Trichloroethane	<b>V</b>	1,1-Dichloroethene	<b>✓</b> □
1,2-Dichloroethane	<b>✓</b>	Tetrachloroethene	
Trichloroethene	<b>✓</b>		

SITE NAME: Wallace Lake Road Dump LOCATION: 3045 Wallace Lake Rd

Douglasville, Douglas County, GA 30135

Latitude 33 ° 43 ' 18 " N Longitude 84 ° 42 ' 20 " W

ACREAGE PARCEL NUMBER

DATE LISTED

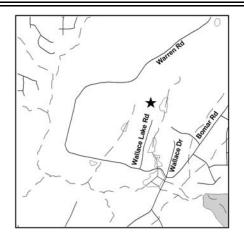
10/17/1994

LAST KNOWN PROPERTY OWNER:

00850150021

Lee Howard Wallace 551 Yellow Creek Road Ballground, GA 30107

4.13



# STATUS OF CLEANUP ACTIVITIES:

Investigations are being conducted to determine how much cleanup is necessary for source materials and groundwater.

CLEANUP PRIORITY: The Director has designated this site as a Class I

# GA EPD DIRECTOR'S DETERMINATION REGARDING CORRECTIVE ACTION:

The Director has determined that this site requires corrective action.

# REGULATED SUBSTANCES RELEASED, AND THREATS TO HUMAN HEALTH AND ENVIRONMENT POSED BY THE RELEASE:

This site has a known release of Lead in soil at levels exceeding the reportable quantity. This site has limited access. The nearest resident individual is less than 300 feet from the area affected by the release.

Substance Name	GW Soil	Substance Name	GW Soil
1,1,1-Trichloroethane		1,2-Dichlorobenzene	
3,3'-Dichlorobenzidine		Barium	
bis(2-Ethylhexyl) phthalate		Butyl benzyl phthalate	
Lead	<b>✓</b>	Mercury	
Naphthalene		PCBs	
Tetrachloroethene		Toluene	
Trichloroethene		Xylenes	
Zinc			

SITE NAME: CPI Plastics, L.L.C. LOCATION: 434 Corinth Road

Newnan, Coweta County, GA 30264

Latitude 33° 20' 35" N Longitude 84° 47' 37" W

ACREAGE PARCEL NUMBER

9.085

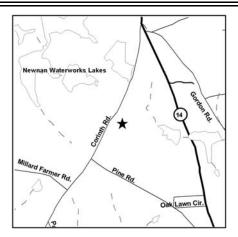
DATE LISTED

10/17/1994

LAST KNOWN PROPERTY OWNER:

0762041003

Zainour Investment, LLC 480 Corinth Rd. Newnan, GA 30263



# STATUS OF CLEANUP ACTIVITIES:

Cleanup activities are being conducted for source materials, soil, and groundwater.

CLEANUP PRIORITY: The Director has designated this site as a Class IV

### GA EPD DIRECTOR'S DETERMINATION REGARDING CORRECTIVE ACTION:

The Director has determined that this site requires corrective action.

# REGULATED SUBSTANCES RELEASED, AND THREATS TO HUMAN HEALTH AND ENVIRONMENT POSED BY THE RELEASE:

This site has a known release of Tetrachloroethene in groundwater at levels exceeding the reportable quantity. No human exposure via drinking water is suspected from this release. The nearest drinking water well is between 0.5 and 1 miles from the area affected by the release.

Substance Name	GW Soil	Substance Name	GW Soil
1,1,1-Trichloroethane	<b>✓ ✓</b>	1,1-Dichloroethane	<b>✓ ✓</b>
1,1-Dichloroethene	<b>✓</b> ✓	Benzene	<b>✓</b> □
Chloroform		Cis-1,2-Dichloroethene	<b>V</b>
Mercury		Tetrachloroethene	<b>✓ ✓</b>
Trichloroethene	<b>✓</b>	Trichlorofluoromethane	
Xylenes			

SITE NAME: Carolina Commercial Heat Treating

LOCATION: 1690 Hwy 138 NE

Conyers, Rockdale County, GA 30208

Latitude 33 ° 39 ' 59 " N Longitude 83 ° 59 ' 32 " W

ACREAGE PARCEL NUMBER

1.73

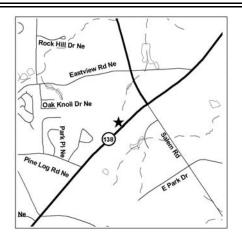
DATE LISTED

7/1/2005



069-0-01-003L

John W. Rex C/O Met Rex 951 W. Eighth St Lansdale, PA 19446



EPD received notification of a release to the following property(s), and determined on the indicated date that the property should be sublisted as part of this site.

PARCEL NAME ACREAGE PARCEL NUMBER DATE LISTED

Maurice Gonzalez Property

1.2 071-0-01-003

8/1/2005

STATUS OF CLEANUP ACTIVITIES:

being conducted for groundwater.

Hazardous Site Response Act cleanup levels have been met for source materials and soil. Cleanup activities are

CLEANUP PRIORITY: The Director has designated this site as a Class V

# GA EPD DIRECTOR'S DETERMINATION REGARDING CORRECTIVE ACTION:

The Director has determined that this site requires corrective action.

# REGULATED SUBSTANCES RELEASED, AND THREATS TO HUMAN HEALTH AND ENVIRONMENT POSED BY THE RELEASE:

This site has a known release of Tetrachloroethene in groundwater at levels exceeding the reportable quantity. No human exposure via drinking water is suspected from this release. The nearest drinking water well is less than 0.5 miles from the area affected by the release.

Substance Name	GW Soil	Substance Name	GW Soil
1,1,1-Trichloroethane	<b>✓</b>	1,1-Dichloroethene	
Cis-1,2-Dichloroethene	<b>✓</b>	p-Dichlorobenzene	
Tetrachloroethene	<b>✓</b>	Trichloroethene	<b>✓ ✓</b>
	·		

**SITE NAME:** North Georgia Agricultural Services, Inc.

**LOCATION:** North Avenue & Madison Street

Comer, Madison County, GA 30629

Latitude 34 ° 03 ' 42 " N Longitude 83 ° 07 ' 14 " W

ACREAGE PARCEL NUMBER

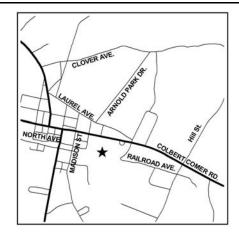
DATE LISTED

CO04-002 10/20/1994

#### LAST KNOWN PROPERTY OWNER:

Brenda L. Livesay 87 Dunn Creek Bend Flat Rock, NC 28731

9.07



# STATUS OF CLEANUP ACTIVITIES:

Cleanup activities are being conducted for source materials, soil, and groundwater.

CLEANUP PRIORITY: The Director has designated this site as a Class I

### GA EPD DIRECTOR'S DETERMINATION REGARDING CORRECTIVE ACTION:

The Director has determined that this site requires corrective action.

# REGULATED SUBSTANCES RELEASED, AND THREATS TO HUMAN HEALTH AND ENVIRONMENT POSED BY THE RELEASE:

This site has a known release of Sulfuric acid in groundwater at levels exceeding the reportable quantity. No human exposure via drinking water is suspected from this release. The nearest drinking water well is less than 0.5 miles from the area affected by the release.

Substance Name	GW Soil Substance Name	GW Soil
Sulfuric acid	<b>V</b>	

SITE NAME: Metropolitan Sandblasting Site

LOCATION: 148 Cherokee Path

Acworth, Paulding County, GA 30101

Latitude 34 ° 02 ' 48 " N Longitude 84 ° 46 ' 29 " W

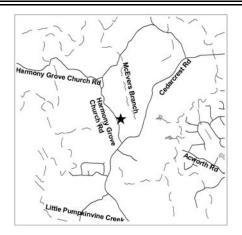
ACREAGE PARCEL NUMBER

DATE LISTED

5.67 031.4.1.007.0000 11/9/1994

#### LAST KNOWN PROPERTY OWNER:

Katherine Terry & F.K. Brooks 38 Wood Triple Lake Road Tifton, GA 31794



# STATUS OF CLEANUP ACTIVITIES:

Hazardous Site Response Act cleanup levels have been met for source materials, soil, and groundwater.

CLEANUP PRIORITY: The Director has designated this site as a Class IV

### GA EPD DIRECTOR'S DETERMINATION REGARDING CORRECTIVE ACTION:

The Director has determined that this site requires corrective action.

# REGULATED SUBSTANCES RELEASED, AND THREATS TO HUMAN HEALTH AND ENVIRONMENT POSED BY THE RELEASE:

This site has a known release of Methyl ethyl ketone in soil at levels exceeding the reportable quantity. This site has unlimited access. The nearest resident individual is less than 300 feet from the area affected by the release.

Substance Name	GW Soil	Substance Name	GW Soil
Methyl ethyl ketone			

SITE NAME: SAFT America, Inc.

**LOCATION:** 711 Gil Harbin Industrial Blvd.

Valdosta, Lowndes County, GA 31601

Latitude 30 ° 48 ' 08 " N Longitude 83 ° 17 ' 16 " W

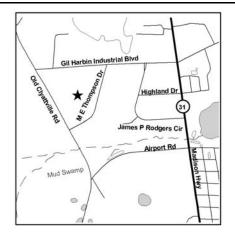
ACREAGE PARCEL NUMBER

DATE LISTED

30.25 0123D 010 11/22/1994

# LAST KNOWN PROPERTY OWNER:

SAFT America, Inc. 711 Gil Harbin Industrial Blvd. Valdosta, GA 31601



# STATUS OF CLEANUP ACTIVITIES:

Cleanup activities are being conducted for source materials, soil, and groundwater.

CLEANUP PRIORITY: The Director has designated this site as a Class IV

### GA EPD DIRECTOR'S DETERMINATION REGARDING CORRECTIVE ACTION:

The Director has determined that this site requires corrective action.

# REGULATED SUBSTANCES RELEASED, AND THREATS TO HUMAN HEALTH AND ENVIRONMENT POSED BY THE RELEASE:

This site has a known release of Cadmium in soil at levels exceeding the reportable quantity. This site has unlimited access. The nearest resident individual is between 1001 and 3000 feet from the area affected by the release.

Substance Name	GW	Soil	Substance Name	GW	Soil
Cadmium	<b>✓</b>	<b>✓</b>	Nickel		<

**SITE NAME:** Bumper Distributors of Atlanta

**LOCATION:** 471 Peters Street NW

Atlanta, Fulton County, GA 30313

Latitude 33 ° 44 ' 36 " N Longitude 84 ° 24 ' 32 " W

ACREAGE PARCEL NUMBER

DATE LISTED

0.994 14010800050346 (T4 1401080005039

11/23/1994

#### LAST KNOWN PROPERTY OWNER:

Spelman College 350 Spelman Lane NW Atlanta, GA 30314



# STATUS OF CLEANUP ACTIVITIES:

Hazardous Site Response Act cleanup levels have been met for source materials and soil. Investigations are being conducted to determine how much cleanup is necessary for groundwater.

CLEANUP PRIORITY: The Director has designated this site as a Class I

## GA EPD DIRECTOR'S DETERMINATION REGARDING CORRECTIVE ACTION:

The Director has determined that this site requires corrective action.

# REGULATED SUBSTANCES RELEASED, AND THREATS TO HUMAN HEALTH AND ENVIRONMENT POSED BY THE RELEASE:

This site has a known release of Chromium in soil at levels exceeding the reportable quantity. This site has unlimited access. The nearest resident individual is less than 300 feet from the area affected by the release.

Substance Name	GW Soil	Substance Name	GW Soil
Arsenic		Barium	
Benzo(a)anthracene		Benzo(a)pyrene	
Benzo(b)fluoranthene		Benzo(ghi)perylene	
Benzo(k)fluoranthene		Cadmium	
Chromium		Chrysene	
Dichloromethane		Indeno(1,2,3-cd)pyrene	
Lead		Nickel	

SITE NAME: ARAMARK Uniform Services LOCATION: 2610 Causton Bluff Road

2-0007-01-002

Savannah, Chatham County, GA 31404

Latitude 32 ° 03 ' 57 " N Longitude 81 ° 02 ' 45 " W

ACREAGE PARCEL NUMBER

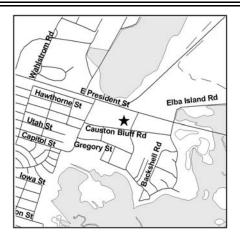
5.09

DATE LISTED

11/29/1994

#### LAST KNOWN PROPERTY OWNER:

ARAMARK Uniform & Career Apparel LLC 115 N. 1st Street Burbank, CA 91502-1856



# STATUS OF CLEANUP ACTIVITIES:

Cleanup activities are being conducted for source materials, soil, and groundwater.

CLEANUP PRIORITY: The Director has designated this site as a Class V

### GA EPD DIRECTOR'S DETERMINATION REGARDING CORRECTIVE ACTION:

The Director has determined that this site requires corrective action.

# REGULATED SUBSTANCES RELEASED, AND THREATS TO HUMAN HEALTH AND ENVIRONMENT POSED BY THE RELEASE:

This site has a known release of Tetrachloroethene in groundwater at levels exceeding the reportable quantity. No human exposure via drinking water is suspected from this release. The nearest drinking water well is between 0.5 and 1 miles from the area affected by the release.

Substance Name	GW Soil	Substance Name	GW Soil
Cis-1,2-Dichloroethene	<b>✓</b>	Tetrachloroethene	<b>✓ ✓</b>
trans-1,2-Dichloroethene	<b>✓</b>	Trichloroethene	

SITE NAME: Atlanta Gas Light Company - Griffin MGP Site

314 West College Street LOCATION:

Griffin, Spalding County, GA 30224

Latitude  $33^{\circ}14'37"N$ Longitude 84 ° 16 ' 06 " W

PARCEL NUMBER **ACREAGE** 

0.51

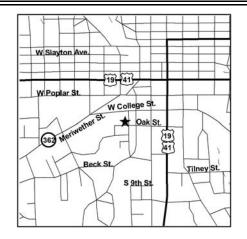
**DATE LISTED** 1/11/1995 1/11/1995

0.33 023 09001

023 09001A

LAST KNOWN PROPERTY OWNER:

Atlanta Gas Light Company P. O. Box 4569 Atlanta, GA 30302



### STATUS OF CLEANUP ACTIVITIES:

Cleanup activities are being conducted for source materials, soil, and groundwater.

CLEANUP PRIORITY: The Director has designated this site as a Class IV

## GA EPD DIRECTOR'S DETERMINATION REGARDING CORRECTIVE ACTION:

The Director has determined that this site requires corrective action.

## REGULATED SUBSTANCES RELEASED, AND THREATS TO HUMAN HEALTH AND ENVIRONMENT POSED BY THE RELEASE:

This site has a known release of Benzo(a)pyrene in soil at levels exceeding the reportable quantity. This site has unlimited access. The nearest resident individual is less than 300 feet from the area affected by the release.

Substance Name	GW S	Soil	Substance Name	GW	Soil
2,4-Dinitrotoluene		<b>✓</b>	2,6-Dinitrotoluene	<b>✓</b>	<b>✓</b>
Acenaphthene	✓	✓	Acenaphthylene	✓	<b>✓</b>
Acetone	✓	✓	Anthracene	✓	<b>✓</b>
Antimony	✓		Arsenic	✓	<b>✓</b>
Barium	✓		Benzene	<b>✓</b>	<b>✓</b>
Benzo(a)anthracene		✓	Benzo(a)pyrene		<b>✓</b>
Benzo(b)fluoranthene		✓	Benzo(ghi)perylene		<b>✓</b>
Benzo(k)fluoranthene		✓	Beryllium	✓	
Bromoform	✓		Carbon disulfide		<b>✓</b>
Chloroform	✓		Chromium	✓	
Chrysene		✓	Copper	✓	
Dibenzo(a,h)anthracene		✓	Dichloromethane		<b>✓</b>
Diethyl phthalate		✓	Ethylbenzene		<b>✓</b>
Fluoranthene		✓	Fluorene		<b>✓</b>
Indeno(1,2,3-cd)pyrene		✓	Lead	✓	<b>✓</b>
Mercury	✓		Naphthalene	✓	<b>✓</b>
Nickel	✓		o-Cresol		<b>✓</b>
p-Chloroaniline	✓	✓	p-Cresol		<b>✓</b>
Phenanthrene	✓	✓	Phenol		<b>✓</b>
Pyrene		✓	Selenium	✓	
Silver	✓	✓	Styrene		<b>✓</b>
Tetrachloroethene	✓		Toluene		<b>✓</b>
Trichloroethene	✓		Xylenes		<b>✓</b>
Zinc	✓				

SITE NAME: Marzone/Chevron - NPL Site OU2 (formerly Golden Seed Site)

Golden Road LOCATION:

1.3

8.81

Tifton, Tift County, GA 31794

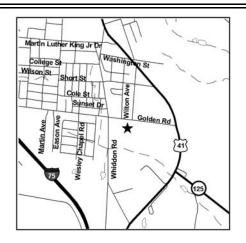
Latitude 31° 25′ 47″ N Longitude 83 ° 30 ' 07 " W

PARCEL NUMBER **ACREAGE** 

**DATE LISTED** T061 021 1/3/1995 T061 026 1/3/1995



Richard Golden 21 Farmers Market Road Tifton, GA 31794 Sylvia Crew Taylor 523 Alabama Rd. Tfiton, GA 31794



## STATUS OF CLEANUP ACTIVITIES:

Cleanup activities are being conducted for source materials, soil, and groundwater.

CLEANUP PRIORITY: The Director has designated this site as a Class IV

#### GA EPD DIRECTOR'S DETERMINATION REGARDING CORRECTIVE ACTION:

The Director has determined that this site requires corrective action.

## REGULATED SUBSTANCES RELEASED, AND THREATS TO HUMAN HEALTH AND ENVIRONMENT POSED BY THE RELEASE:

This site has a release of DDT that exceeds a reportable quantity because it has the potential to contaminate groundwater. The nearest drinking water well is less than 0.5 miles from the area affected by the release.

This site has a known release of DDT in soil at levels exceeding the reportable quantity. This site has unlimited access. The nearest resident individual is less than 300 feet from the area affected by the release.

Substance Name	GW Soil	Substance Name	GW Soil
2,4-dinitro - 6 - sec - butylphenol	<b>✓</b>	alpha-Benzenehexachloride	<b>✓</b>
Beryllium	<b>✓</b>	beta-Benzenehexachloride	
Cadmium	<b>✓</b>	Chlordane	
Copper		DDD	
DDT	<b>✓</b>	Endrin	
Lead		Nickel	
Pentachlorophenol		Selenium	
Toxaphene		Zinc	

SITE NAME: Barnett Shoals Road

Barnett Shoals Road at Gaines School Rd. LOCATION:

Athens, Clarke County, GA 30609

Latitude 33 ° 55 ' 31 " N Longitude 83 ° 20 ' 27 " W

PARCEL NUMBER **ACREAGE** 

**DATE LISTED** 

3/9/1995

# 241 001 LAST KNOWN PROPERTY OWNER:

Development Authority of the Unified Government of Athens-Clarke County c/o David Linner, Esq., 150 East Hancock Avenue

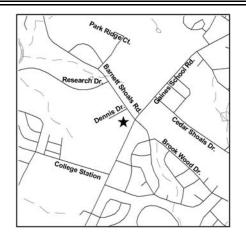
Athens, GA 30603

GBC, LLC

11.486

c/o Calvin T. Griffith, 1150 Wall Street

Watkinsville, GA 30677



EPD received notification of a release to the following property(s), and determined on the indicated date that the property should be sublisted as part of this site.

PARCEL NAME ACREAGE PARCEL NUMBER DATE LISTED 2260 Barnett Shoals Road 1.22 241A3 A016 6/3/1999

### STATUS OF CLEANUP ACTIVITIES:

Cleanup activities are being conducted for source materials, soil, and groundwater.

CLEANUP PRIORITY: The Director has designated this site as a Class I

## GA EPD DIRECTOR'S DETERMINATION REGARDING CORRECTIVE ACTION:

The Director has determined that this site requires corrective action.

## REGULATED SUBSTANCES RELEASED, AND THREATS TO HUMAN HEALTH AND ENVIRONMENT POSED BY THE RELEASE:

This site has a known release of Tetrachloroethene in groundwater at levels exceeding the reportable quantity. This release has resulted in known human exposure greater than or equal to the MCL for Tetrachloroethene.

Substance Name	GW Soil	Substance Name	GW Soil
Cis-1,2-Dichloroethene	<b>✓</b>	Tetrachloroethene	
Trichloroethene			

SITE NAME: **General Time Corporation** 100 Newton Bridge Road LOCATION:

Athens, Clarke County, GA 30607

Latitude 33 ° 58 ' 48 " N Longitude 83 ° 23 ' 38 " W

PARCEL NUMBER **ACREAGE** 

**DATE LISTED** 

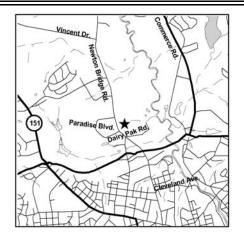
1/30/1995

112 003 LAST KNOWN PROPERTY OWNER:

> Talley Industries Inc. P. O. Box 14662

34.86

Reading, PA 19612-4662



EPD received notification of a release to the following property(s), and determined on the indicated date that the property should be sublisted as part of this site.

PARCEL NAME	ACREAGE	PARCEL NUMBER	DATE LISTED
Lotus International	3 20	114 029	9/30/2004

#### STATUS OF CLEANUP ACTIVITIES:

Cleanup activities are being conducted for source materials, soil, and groundwater.

CLEANUP PRIORITY: The Director has designated this site as a Class V

## GA EPD DIRECTOR'S DETERMINATION REGARDING CORRECTIVE ACTION:

The Director has determined that this site requires corrective action.

# REGULATED SUBSTANCES RELEASED, AND THREATS TO HUMAN HEALTH AND ENVIRONMENT POSED BY THE RELEASE:

This site has a known release of Vinyl chloride in groundwater at levels exceeding the reportable quantity. No human exposure via drinking water is suspected from this release. The nearest drinking water well is between 0.5 and 1 miles from the area affected by the release.

Substance Name	GW Soil	Substance Name	GW Soil
1,1,1-Trichloroethane	<b>✓</b>	1,1,2-Trichloroethane	<b>V</b>
1,2-Dichloroethane	<b>✓</b>	Chloroethane	<b>✓</b> □
Chloroform	<b>✓</b>	Dichloromethane	<b>✓</b> □
trans-1,2-Dichloroethene	<b>✓</b>	Trichloroethene	<b>✓ ✓</b>
Vinyl chloride	<b>✓</b>		

**SITE NAME:** Winder-Barrow Speedway

LOCATION: 330 Dunahoo Road

Winder, Barrow County, GA 30680

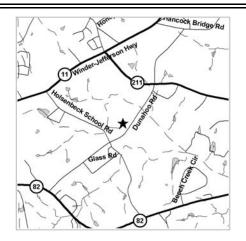
Latitude 34 ° 00 ' 40 " N Longitude 83 ° 40 ' 18 " W

ACREAGE PARCEL NUMBER DATE LISTED

26.2 XX104 053 2/14/1995



Gerrell F. Crowe 304 Dunahoo Road Winder, GA 30680



#### STATUS OF CLEANUP ACTIVITIES:

Hazardous Site Response Act cleanup levels have been met for source materials and soil. Investigations are being conducted to determine how much cleanup is necessary for groundwater.

CLEANUP PRIORITY: The Director has designated this site as a Class II

### GA EPD DIRECTOR'S DETERMINATION REGARDING CORRECTIVE ACTION:

Pending

# REGULATED SUBSTANCES RELEASED, AND THREATS TO HUMAN HEALTH AND ENVIRONMENT POSED BY THE RELEASE:

This site has a release of Lead that exceeds a reportable quantity because it has the potential to contaminate groundwater. The nearest drinking water well is less than 0.5 miles from the area affected by the release.

Substance Name	GW Soil	Substance Name	GW Soil
1,1,1-Trichloroethane		1,1,2,2-Tetrachloroethane	
1,1-Dichloroethane		1,1-Dichloroethene	<b>✓ ✓</b>
1,2-Dichlorobenzene		1,2-Dichloroethane	
2,4-Dimethylphenol	<b>✓</b> □	2-Chlorophenol	
Acetone	<b>~</b>	Benzene	
Benzoic acid	<b>✓</b> □	bis(2-Ethylhexyl) phthalate	
Cadmium	<b>✓</b> □	Carbon tetrachloride	
Chloroform		Chromium	
Cis-1,2-Dichloroethene		Copper	
Dibutyl phthalate		Dichloromethane	
Diethyl phthalate	<b>✓ ✓</b>	Dimethyl phthalate	
Ethylbenzene	<b>✓</b> ✓	Lead	
Methyl ethyl ketone	<b>✓ ✓</b>	Methyl isobutyl ketone	
Naphthalene	<b>✓</b> □	Nickel	
o-Cresol	lacksquare	PCBs	
p-Cresol	<b>✓</b> ✓	Phenol	
Selenium	<b>~</b>	Tetrachloroethene	
Toluene	<b>~</b>	Trichloroethene	
Xylenes	<b>✓</b>		

SITE NAME: Douglas & Lomason Company

LOCATION: 1001 Alabama Street

Carrollton, Carroll County, GA 30117

Latitude 33 ° 35 ' 01 " N Longitude 85 ° 05 ' 39 " W

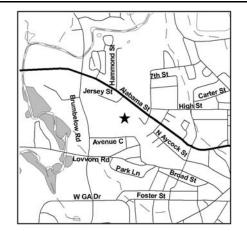
 ACREAGE
 PARCEL NUMBER
 DATE LISTED

 0.76
 C08 0370001
 3/13/1995

 1.02
 C08 0370034
 3/13/1995

 7
 C08 0260006
 3/13/1995

 16.14
 C08 0260016
 3/13/1995



## LAST KNOWN PROPERTY OWNER:

Magna Seating of America Inc., c/o Magna International Inc.

375 Magna Drive

Aurora, Ontario Canada L4G 7L6

Carrollton Payroll Development Authority

200 Northside Drive

Carrollton, GA 30117

#### STATUS OF CLEANUP ACTIVITIES:

Cleanup activities are being conducted for source materials, soil, and groundwater.

**CLEANUP PRIORITY:** The Director has designated this site as a Class V

### GA EPD DIRECTOR'S DETERMINATION REGARDING CORRECTIVE ACTION:

The Director has determined that this site requires corrective action.

# REGULATED SUBSTANCES RELEASED, AND THREATS TO HUMAN HEALTH AND ENVIRONMENT POSED BY THE RELEASE:

This site has a known release of Vinyl chloride in groundwater at levels exceeding the reportable quantity. No human exposure via drinking water is suspected from this release. The nearest drinking water well is less than 0.5 miles from the area affected by the release.

Substance Name	GW Soil	Substance Name	GW Soil
1,1,2-Trichloroethane		1,2-Dichloroethane	
Benzene		Cis-1,2-Dichloroethene	
Ethylbenzene	<b>✓</b>	Lead	
Naphthalene		Tetrachloroethene	
Toluene	<b>✓</b> ✓	trans-1,2-Dichloroethene	<b>✓</b> □
Trichloroethene		Vinyl chloride	
Xylenes	<b>✓</b>		

SITE NAME: Goldberg Brothers LOCATION: 241 Dan Bowles Road

Augusta, Richmond County, GA 30901

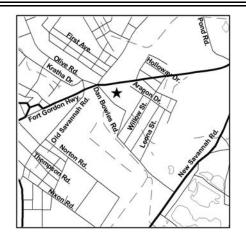
Latitude 33 ° 26 ' 09 " N Longitude 81 ° 59 ' 32 " W

ACREAGE PARCEL NUMBER

1.2 Tax Map 87-2, Parcel 122.1 4/6/1995 10.8 Tax Map 87-2, Parcel 121 4/6/1995



Phillip Goldberg (Estate of) 241 Dan Bowles Road Augusta, GA 30901



#### STATUS OF CLEANUP ACTIVITIES:

Hazardous Site Response Act cleanup levels have been met for source materials. Cleanup activities are being conducted for soil. Investigations are being conducted to determine how much cleanup is necessary for groundwater.

**DATE LISTED** 

CLEANUP PRIORITY: The Director has designated this site as a Class I

## GA EPD DIRECTOR'S DETERMINATION REGARDING CORRECTIVE ACTION:

The Director has determined that this site requires corrective action.

# REGULATED SUBSTANCES RELEASED, AND THREATS TO HUMAN HEALTH AND ENVIRONMENT POSED BY THE RELEASE:

This site has a known release of Lead in groundwater at levels exceeding the reportable quantity. No human exposure via drinking water is suspected from this release. The nearest drinking water well is less than 0.5 miles from the area affected by the release.

This site has a known release of Lead in soil at levels exceeding the reportable quantity. This site has unlimited access. The nearest resident individual is less than 300 feet from the area affected by the release.

Substance Name	GW Soil	Substance Name	GW Soil
Anthracene		Antimony	
Arsenic		Barium	
Benzo(a)anthracene		Benzo(a)pyrene	
Benzo(b)fluoranthene		Benzo(ghi)perylene	
Beryllium		bis(2-Ethylhexyl) phthalate	
Cadmium		Chromium	
Chrysene		Copper	
Dibutyl phthalate		Dimethyl phthalate	
Di-n-octyl phthalate		Fluoranthene	
Lead	<b>✓ ✓</b>	Mercury	<b>✓ ✓</b>
Methyl ethyl ketone		Nickel	
PCBs		Phenanthrene	
Pyrene			

**SITE NAME:** Forstmann & Company, Inc. (1,1-DCA Site)

**LOCATION:** 161 Nathaniel Drive

East Dublin, Laurens County, GA 31021

Latitude 32 ° 32 ' 01 " N Longitude 82 ° 52 ' 53 " W

ACREAGE PARCEL NUMBER

242.04

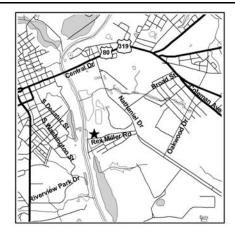
DATE LISTED

4/6/1995

LAST KNOWN PROPERTY OWNER:

T & M International Trading LLC 12709 Beechnut Street, #165 Houston, TX 77072

E20D 001



## STATUS OF CLEANUP ACTIVITIES:

Hazardous Site Response Act cleanup levels have been met for source materials and soil. Cleanup activities are being conducted for groundwater.

CLEANUP PRIORITY: The Director has designated this site as a Class V

# GA EPD DIRECTOR'S DETERMINATION REGARDING CORRECTIVE ACTION:

The Director has determined that this site requires corrective action.

# REGULATED SUBSTANCES RELEASED, AND THREATS TO HUMAN HEALTH AND ENVIRONMENT POSED BY THE RELEASE:

This site has a known release of 1,1-Dichloroethane in groundwater at levels exceeding the reportable quantity. No human exposure via drinking water is suspected from this release. The nearest drinking water well is less than 0.5 miles from the area affected by the release.

Substance Name	GW Soil	Substance Name	GW Soil
1,1-Dichloroethane	<b>✓</b> □		

SITE NAME: Sun Laboratories of Atlanta

701 Wharton Circle LOCATION:

Atlanta, Fulton County, GA 30336

Latitude 33 o 45 ' 27 " N Longitude 84 ° 33 ' 04 " W

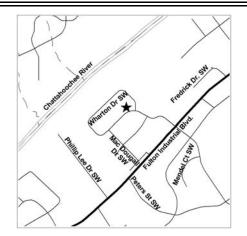
PARCEL NUMBER **ACREAGE** 

4.573

**DATE LISTED** 14F-0084-LL-0336 4/10/1995

LAST KNOWN PROPERTY OWNER:

Nasaro, Inc. 3414 Peachtree Rd., Suite 710 Atlanta, GA 30326



EPD received notification of a release to the following property(s), and determined on the indicated date that the property should be sublisted as part of this site.

PARCEL NAME	ACREAGE	PARCEL NUMBER	DATE LISTED
555 Wharton Circle (formerly HSI 10183)	3.8	14F-0084-LL-0385	3/10/2016
560 Wharton Circle	6.78	14F-0084-LL-048-4	7/26/2007

#### STATUS OF CLEANUP ACTIVITIES:

Cleanup activities are being conducted for source materials and soil. EPD has not yet directed the responsible parties to begin investigation or cleanup under the Hazardous Site Response Act for groundwater.

CLEANUP PRIORITY: The Director has designated this site as a Class II

GA EPD DIRECTOR'S DETERMINATION REGARDING CORRECTIVE ACTION:

Pending

## REGULATED SUBSTANCES RELEASED, AND THREATS TO HUMAN HEALTH AND ENVIRONMENT POSED BY THE RELEASE:

This site has a known release of Vinyl chloride in groundwater at levels exceeding the reportable quantity. No human exposure via drinking water is suspected from this release. The nearest drinking water well is between 1 and 2 miles from the area affected by the release.

This site has a known release of trans-1,2-Dichloroethene in soil at levels exceeding the reportable quantity. This site has unlimited access. The nearest resident individual is less than 300 feet from the area affected by the release.

(LOOL) (1 LD CODO 1) (1 10 LO.			
Substance Name	GW Soil	Substance Name	GW Soil
1,1,1-Trichloroethane	<b>V</b>	1,1-Dichloroethene	<b>V</b>
1,2-Dichloroethane	<b>✓</b>	1,3-Dichloropropene	
Acenaphthene	<b>✓</b>	Aldrin	
alpha-Benzenehexachloride	<b>✓</b>	Benzene	
bis(2-Ethylhexyl) phthalate	<b>✓</b>	Chloroform	
delta-Benzenehexachloride	<b>✓</b>	Dichloromethane	<b>✓</b>
Diethyl phthalate	<b>✓</b>	Ethylbenzene	
Heptachlor epoxide	<b>✓</b>	Lindane	<b>✓</b> □
Nitrobenzene	<b>✓</b>	Phenol	
Tetrachloroethene	<b>✓</b>	Toluene	
trans-1,2-Dichloroethene		Trichloroethene	
Trichlorofluoromethane	<b>✓</b>	Vinyl chloride	
Xylenes			

**SITE NAME:** Southern States Phosphate & Fertilizer Co.

**LOCATION:** 1600 East President St.

Savannah, Chatham County, GA 31404

Latitude 32 ° 04 ' 24 " N Longitude 81 ° 03 ' 45 " W

ACREAGE PARCEL NUMBER

DATE LISTED

61.58 1-0289-01-008

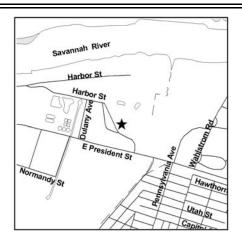
5/23/1998

### LAST KNOWN PROPERTY OWNER:

Southern States Phosphate & Fertilizer Co.

P.O. Box 546

Savannah, GA 31402



EPD received notification of a release to the following property(s), and determined on the indicated date that the property should be sublisted as part of this site.

PARCEL NAME	ACREAGE	PARCEL NUMBER	DATE LISTED
Jordan Sign Property	23	1-0368-01-002	10/15/2003

## STATUS OF CLEANUP ACTIVITIES:

Cleanup activities are being conducted for source materials, soil, and groundwater.

CLEANUP PRIORITY: The Director has designated this site as a Class I

## GA EPD DIRECTOR'S DETERMINATION REGARDING CORRECTIVE ACTION:

The Director has determined that this site requires corrective action.

# REGULATED SUBSTANCES RELEASED, AND THREATS TO HUMAN HEALTH AND ENVIRONMENT POSED BY THE RELEASE:

This site has a known release of Lead in groundwater at levels exceeding the reportable quantity. No human exposure via drinking water is suspected from this release. The nearest drinking water well is less than 0.5 miles from the area affected by the release.

This site has a known release of Lead in soil at levels exceeding the reportable quantity. This site has unlimited access. The nearest resident individual is between 1001 and 3000 feet from the area affected by the release.

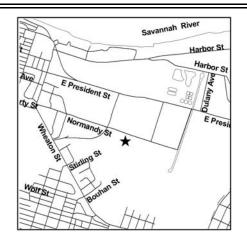
Substance Name	GW Soil	Substance Name	GW Soil
Ammonia		Arsenic	<b>V V</b>
Barium		Cadmium	
Chromium		Copper	
Fluorine		Lead	
Nickel	✓ 🗆	Zinc	<b>✓</b> □

SITE NAME: Truman Parkway, Phase II

**LOCATION:** President Street

Savannah, Chatham County, GA 31404

	Latitude 32 ° 04 ' 10 " N	Longitude 81 ° 04 ' 29 " W
ACREAGE	PARCEL NUMBER	DATE LISTED
7.54	1-0373-01-001	5/8/1995
26.5	1-0368-01-001	5/8/1995
5.14	2-0034-24-004	5/8/1995
15.39	2-0012-01-002	5/8/1995
7.91	2-0013-05-007	5/8/1995
12.49	2-0013-05-006	5/8/1995
14.6	2-0013-05-005	5/8/1995
12.17	2-0013-05-004	5/8/1995
15.66	2-0013-02-001	5/8/1995



### LAST KNOWN PROPERTY OWNER:

**Chatham County** 

P. O. Box 8161

Savannah, GA 31412

Judy Byek, Trustee Gram Corporation c/o WGUN

312 E. Bay St. 7055 SW 70th Ave. Savannah, Ga 31401 Ocala, FL 34476

City of Savannah Cash N' Carry U Pull It, Inc.

P.O. Box 1027 P.O. Box 7267

Savannah, Ga 31402 Garden City, GA 31418

#### STATUS OF CLEANUP ACTIVITIES:

Investigations are being conducted to determine how much cleanup is necessary for source materials and groundwater.

CLEANUP PRIORITY: The Director has designated this site as a Class II

## GA EPD DIRECTOR'S DETERMINATION REGARDING CORRECTIVE ACTION:

Pending

# REGULATED SUBSTANCES RELEASED, AND THREATS TO HUMAN HEALTH AND ENVIRONMENT POSED BY THE RELEASE:

This site has a known release of Lead in groundwater at levels exceeding the reportable quantity. No human exposure via drinking water is suspected from this release. The nearest drinking water well is between 0.5 and 1 miles from the area affected by the release.

This site has a known release of Lead in soil at levels exceeding the reportable quantity. This site has unlimited access. The nearest resident individual is between 301 and 1000 feet from the area affected by the release.

REGOLATED GODGIA TOEG.			
Substance Name	GW Soil	Substance Name	GW Soil
Antimony	<b>✓</b>	Arsenic	
Benzo(a)anthracene		Benzo(a)pyrene	<b>✓</b>
Benzo(b)fluoranthene		Benzo(k)fluoranthene	<b>✓</b>
Beryllium		bis(2-Ethylhexyl) phthalate	<b>✓</b>
Cadmium	<b>✓</b>	Chromium	
Chrysene		Copper	<b>✓</b>

# GEORGIA ENVIRONMENTAL PROTECTION DIVISION HAZARDOUS SITE INVENTORY

DDD		DDE	
DDT	<b>~</b>	Dichloromethane	
Indeno(1,2,3-cd)pyrene	<b>~</b>	Lead	<b>✓</b>
Mercury	<b>~</b>	Nickel	
Selenium	<b>~</b>	Silver	
Thallium	<b>V V</b>	Zinc	

Site Number

10372

SITE NAME: Woodbury Box Company, Inc. LOCATION: 205 Main Street / 3rd Street

Woodbury, Meriwether County, GA 30293

Latitude  $32^{\circ}59'00"N$  Longitude  $84^{\circ}34'52"W$ 

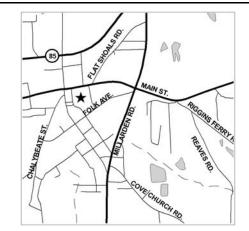
 ACREAGE
 PARCEL NUMBER
 DATE LISTED

 1.06
 WO08 108
 5/8/1995

 0.33
 WO08 106
 5/8/1995

 0.88
 WO08 102
 5/8/1995

 1.91
 WO08 101
 5/8/1995



## LAST KNOWN PROPERTY OWNER:

Woodbury Box Company P. O. Box 191

Thomaston, GA 30286

#### STATUS OF CLEANUP ACTIVITIES:

Cleanup activities are being conducted for source materials, soil, and groundwater.

CLEANUP PRIORITY: The Director has designated this site as a Class IV

### GA EPD DIRECTOR'S DETERMINATION REGARDING CORRECTIVE ACTION:

The Director has determined that this site requires corrective action.

# REGULATED SUBSTANCES RELEASED, AND THREATS TO HUMAN HEALTH AND ENVIRONMENT POSED BY THE RELEASE:

This site has a known release of Nickel in groundwater at levels exceeding the reportable quantity. No human exposure via drinking water is suspected from this release. The nearest drinking water well is between 0.5 and 1 miles from the area affected by the release.

Substance Name	GW Soil	Substance Name	GW Soil
Barium	<b>✓</b>	Chromium	<b>V V</b>
Cobalt {reference only, not regulated substance}	<b>✓</b>	Nickel	<b>✓</b>
Zinc			

SITE NAME: Loef Company, Inc. (The)

590 Old Hull Road LOCATION:

Athens, Clarke County, GA 30601

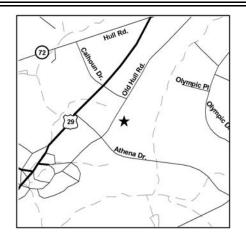
Latitude 33 ° 58 ' 54 " N Longitude 83 ° 20 ' 33 " W

**PARCEL NUMBER ACREAGE** 

**DATE LISTED** 221-002C 1.63 6/5/1995 221-001 6/5/1995 15



OmniSource Athens Division, LLC c/o Omnisource Southeast P.O. Box 578 Lyman, SC 29365



#### STATUS OF CLEANUP ACTIVITIES:

Hazardous Site Response Act cleanup levels have been met for source materials and soil. Cleanup activities are being conducted for groundwater.

CLEANUP PRIORITY: The Director has designated this site as a Class V

## GA EPD DIRECTOR'S DETERMINATION REGARDING CORRECTIVE ACTION:

The Director has determined that this site requires corrective action.

## REGULATED SUBSTANCES RELEASED, AND THREATS TO HUMAN HEALTH AND ENVIRONMENT POSED BY THE RELEASE:

This site has a known release of Trichloroethene in groundwater at levels exceeding the reportable quantity. This release has resulted in suspected human exposure.

This site has a known release of Antimony in soil at levels exceeding the reportable quantity. This site has unlimited access. The nearest resident individual is between 301 and 1000 feet from the area affected by the release.

Substance Name	GW Soil	Substance Name	GW Soil
1,1,1-Trichloroethane	<b>✓</b> ✓	1,1-Dichloroethene	<b>✓</b> □
Antimony		Barium	
Benzene		bis(2-Ethylhexyl) phthalate	
Cadmium	<b>~</b>	Cis-1,2-Dichloroethene	
Copper		Lead	
PCBs		Tetrachloroethene	
Toluene		Trichloroethene	
Vinyl chloride		Xylenes	
Zinc	<b>~</b>		

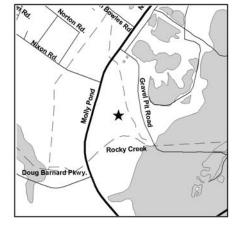
SITE NAME: Gravel Pit Road Ditch Gravel Pit Road

LOCATION:

Augusta, Richmond County, GA 30906

Latitude 33 ° 25 ' 14 " N Longitude 81 ° 59 ' 22 " W

PARCEL NUMBER **DATE LISTED ACREAGE** Map 100, Parcel 11.2 338.5 6/30/1995 Map 100, Parcel 3 12 6/30/1995 8.66 Map 99, Parcel 70 6/30/1995



### LAST KNOWN PROPERTY OWNER:

Richmond County, Dept. of Public Works 1815 Marvin Griffin Road Augusta, GA 30906

### STATUS OF CLEANUP ACTIVITIES:

EPD has not yet directed the responsible parties to begin investigation or cleanup under the Hazardous Site Response Act for soil and groundwater. Investigations are being conducted to determine how much cleanup is necessary for source materials.

CLEANUP PRIORITY: The Director has designated this site as a Class II

#### GA EPD DIRECTOR'S DETERMINATION REGARDING CORRECTIVE ACTION:

Pending

## REGULATED SUBSTANCES RELEASED, AND THREATS TO HUMAN HEALTH AND ENVIRONMENT POSED BY THE RELEASE:

This site has a known release of Lead in groundwater at levels exceeding the reportable quantity. No human exposure via drinking water is suspected from this release. The nearest drinking water well is between 1 and 2 miles from the area affected by the release.

This site has a suspected release of Arsenic in soil at levels exceeding the reportable quantity. This site has unlimited access. The nearest resident individual is less than 300 feet from the area affected by the release.

Substance Name	GW Soil	Substance Name	GW Soil
1-Chloro-4-phenoxybenzene		Acenaphthene	
Anthracene		Arsenic	
Benzo(a)anthracene		Benzo(a)pyrene	
Benzo(b)fluoranthene		Benzo(ghi)perylene	
Benzo(k)fluoranthene		bis(2-Ethylhexyl) phthalate	
Butyl benzyl phthalate		Chromium	
Chrysene		Fluoranthene	
Fluorene		Indeno(1,2,3-cd)pyrene	
Lead	<b>✓</b>	Phenanthrene	
Pyrene			

**SITE NAME:** GNB Technologies, Inc.

**LOCATION:** 3639 Joy Rd.

19.28

Columbus, Muscogee County, GA 31906

Latitude 32 ° 26 ' 00 " N Longitude 84 ° 56 ' 00 " W

ACREAGE PARCEL NUMBER

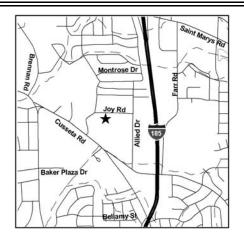
DATE LISTED

7/24/1995

#### LAST KNOWN PROPERTY OWNER:

064 024 001

Exide Technologies 3639 Joy Road Columbus, GA 31906



# STATUS OF CLEANUP ACTIVITIES:

Cleanup activities are being conducted for source materials, soil, and groundwater.

CLEANUP PRIORITY: The Director has designated this site as a Class IV

### GA EPD DIRECTOR'S DETERMINATION REGARDING CORRECTIVE ACTION:

The Director has determined that this site requires corrective action.

# REGULATED SUBSTANCES RELEASED, AND THREATS TO HUMAN HEALTH AND ENVIRONMENT POSED BY THE RELEASE:

This site has a known release of Lead in soil at levels exceeding the reportable quantity. This site has unlimited access. The nearest resident individual is between 301 and 1000 feet from the area affected by the release.

Substance Name	GW Soil	Substance Name	GW Soil
Cadmium	<b>~</b>	Lead	<b>V V</b>
Tetrachloroethene	<b>✓ ✓</b>	Trichloroethene	<b>V V</b>

SITE NAME: J. Strom Thurmond Lake Airstrip #1

**LOCATION:** End of Boating Club Road

Appling, Columbia County, GA 30802

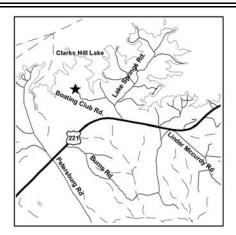
Latitude 33 ° 39 ' 36 " N Longitude 82 ° 14 ' 52 " W

ACREAGE PARCEL NUMBER

DATE LISTED

#### LAST KNOWN PROPERTY OWNER:

U.S. Army Corps of Engineers, Savannah Dist. US Hwy 221 Clarks Hill, SC 29821-9703



# STATUS OF CLEANUP ACTIVITIES:

Cleanup activities are being conducted for source materials and soil. Hazardous Site Response Act cleanup levels have been met for groundwater.

CLEANUP PRIORITY: The Director has designated this site as a Class I

## GA EPD DIRECTOR'S DETERMINATION REGARDING CORRECTIVE ACTION:

The Director has determined that this site requires corrective action.

# REGULATED SUBSTANCES RELEASED, AND THREATS TO HUMAN HEALTH AND ENVIRONMENT POSED BY THE RELEASE:

This site has a known release of 4,4'-DDT in groundwater at levels exceeding the reportable quantity. No human exposure via drinking water is suspected from this release. The nearest drinking water well is between 0.5 and 1 miles from the area affected by the release.

Aldrin  DDD  DDE  DDT  DDT  DDT	Substance Name	GW Soil	Substance Name	GW Soil
DDE	Aldrin		DDD	<b>✓ ✓</b>
	DDE		DDT	<b>✓ ✓</b>
Dieldrin 💆 📗 Endrin aldehyde	Dieldrin	<b>✓</b>	Endrin aldehyde	

SITE NAME: Baldwin County Sanitary Landfill LOCATION: 170 Union Hill Church Road

Milledgeville, Baldwin County, GA 31061

Latitude 32 ° 57 ' 55 " N Longitude 83 ° 19 ' 59 " W

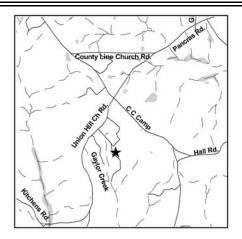
ACREAGE PARCEL NUMBER

DATE LISTED

533.84 011 003 8/4/1995

LAST KNOWN PROPERTY OWNER:

Baldwin County Board of Commissioners 201 West Hancock Street Milledgeville, GA 31061



# STATUS OF CLEANUP ACTIVITIES:

Cleanup activities are being conducted for source materials and groundwater.

CLEANUP PRIORITY: The Director has designated this site as a Class IV

### GA EPD DIRECTOR'S DETERMINATION REGARDING CORRECTIVE ACTION:

The Director has determined that this site requires corrective action.

# REGULATED SUBSTANCES RELEASED, AND THREATS TO HUMAN HEALTH AND ENVIRONMENT POSED BY THE RELEASE:

This site has a known release of Vinyl chloride in groundwater at levels exceeding the reportable quantity. No human exposure via drinking water is suspected from this release. The nearest drinking water well is less than 0.5 miles from the area affected by the release.

Substance Name	GW Soil	Substance Name	GW Soil
Barium		Mercury	<b>V</b>
Vinyl chloride	<b>✓</b> □		

SITE NAME: Laurens County Municipal Solid Waste Landfill

**LOCATION:** County Landfill Road.

Dublin, Laurens County, GA 31021

Latitude  $32^{\circ}33'39"N$  Longitude  $82^{\circ}59'35"W$ 

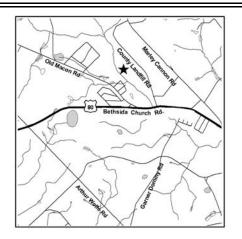
ACREAGE PARCEL NUMBER

**DATE LISTED** 8/4/1995 8/4/1995

1.71 098 019A 121.13 098 020A

### LAST KNOWN PROPERTY OWNER:

Laurens County Solid Waste Management Authority 1101-L Hillcrest Parkway PMB 417 Dublin, GA 31021



#### STATUS OF CLEANUP ACTIVITIES:

Cleanup activities are being conducted for source materials and groundwater.

CLEANUP PRIORITY: The Director has designated this site as a Class IV

## GA EPD DIRECTOR'S DETERMINATION REGARDING CORRECTIVE ACTION:

The Director has determined that this site requires corrective action.

# REGULATED SUBSTANCES RELEASED, AND THREATS TO HUMAN HEALTH AND ENVIRONMENT POSED BY THE RELEASE:

This site has a known release of Lead in groundwater at levels exceeding the reportable quantity. No human exposure via drinking water is suspected from this release. The nearest drinking water well is less than 0.5 miles from the area affected by the release.

Substance Name	GW Soil	Substance Name	GW Soil
Barium	<b>~</b>	Chlorobenzene	<b>V</b>
Cis-1,2-Dichloroethene		Lead	
Naphthalene		p-Dichlorobenzene	
Toluene			

SITE NAME: Hightower Road MSW Landfill - Phase 2

**LOCATION:** 9480 Old Federal Road

Ball Ground, Forsyth County, GA 30107

Latitude 34 ° 19 ' 47 " N Longitude 84 ° 15 ' 23 " W

ACREAGE PARCEL NUMBER

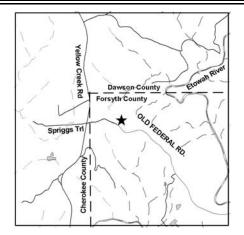
DATE LISTED

8/4/1995

111.38 001-001

LAST KNOWN PROPERTY OWNER:

Forsyth County Board of Commissioners 110 East Main Street, Suite 210 Cumming, GA 30040



# STATUS OF CLEANUP ACTIVITIES:

Cleanup activities are being conducted for source materials and groundwater.

CLEANUP PRIORITY: The Director has designated this site as a Class IV

### GA EPD DIRECTOR'S DETERMINATION REGARDING CORRECTIVE ACTION:

The Director has determined that this site requires corrective action.

# REGULATED SUBSTANCES RELEASED, AND THREATS TO HUMAN HEALTH AND ENVIRONMENT POSED BY THE RELEASE:

This site has a known release of Tetrachloroethene in groundwater at levels exceeding the reportable quantity. No human exposure via drinking water is suspected from this release. The nearest drinking water well is less than 0.5 miles from the area affected by the release.

Substance Name	GW Soil	Substance Name	GW Soil
1,1-Dichloroethane	<b>✓</b>	Arsenic	<b>✓</b> □
Barium		Benzene	<b>✓</b> □
Chloroethane	<b>✓</b>	Cis-1,2-Dichloroethene	<b>✓</b> □
Cobalt {reference only, not regulated substance}		Dichloromethane	
Lead		Mercury	
p-Dichlorobenzene		Tetrachloroethene	<b>✓</b> □
Trichloroethene		Vinyl chloride	

SITE NAME: Madison County Sanitary Landfill 2&3 (SL)

**LOCATION:** Martin Foote Road (Colbert Road)

Danielsville, Madison County, GA 30633

Latitude 34 ° 05 ' 54 " N Longitude 83 ° 12 ' 13 " W

ACREAGE PARCEL NUMBER

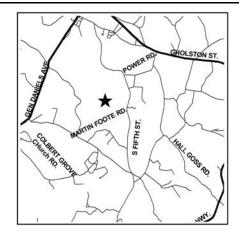
DATE LISTED

54.31 0055 094

8/4/1995

#### LAST KNOWN PROPERTY OWNER:

Madison County Board of Commissioners P. O. Box 147 Danielsville, GA 30633-0147



# STATUS OF CLEANUP ACTIVITIES:

Cleanup activities are being conducted for source materials and groundwater.

CLEANUP PRIORITY: The Director has designated this site as a Class IV

### GA EPD DIRECTOR'S DETERMINATION REGARDING CORRECTIVE ACTION:

The Director has determined that this site requires corrective action.

# REGULATED SUBSTANCES RELEASED, AND THREATS TO HUMAN HEALTH AND ENVIRONMENT POSED BY THE RELEASE:

This site has a known release of Benzene in groundwater at levels exceeding the reportable quantity. This release has resulted in known human exposure greater than or equal to the MCL for Benzene.

Substance Name	GW Soil	Substance Name	GW Soil
1,1-Dichloroethane	<b>~</b>	Antimony	<b>✓</b>
Arsenic	<b>✓</b> □	Barium	
Benzene	<b>✓</b> □	Carbon disulfide	
Chlorobenzene		Chromium	
Cis-1,2-Dichloroethene	<b>✓</b> □	Cobalt {reference only, not regulated substance}	
Copper	<b>✓</b> □	Dichloromethane	
Diethyl phthalate		Ethylbenzene	<b>✓</b> □
Lead	<b>~</b>	Mercury	
Methyl ethyl ketone	<b>~</b>	Methyl isobutyl ketone	
Nickel	<b>~</b>	p-Dichlorobenzene	
Toluene		Vanadium {reference only, not regulated substance}	
Xylenes	<b>~</b>	Zinc	
Xylenes	<b>V</b>	Zinc	<b>V</b>

SITE NAME: Morgan County Municipal Solid Waste Landfill

U. S. Highway 441 North LOCATION:

Madison, Morgan County, GA 30650

Latitude 33 ° 37 ' 55 " N Longitude 83 ° 27 ' 11 " W

**ACREAGE** PARCEL NUMBER

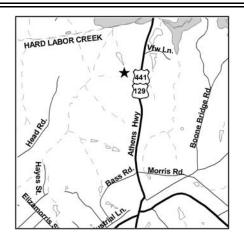
187.86

**DATE LISTED** 

8/4/1995

026 079 LAST KNOWN PROPERTY OWNER:

> Morgan County Board of Commissioners P. O. Box 168 Madison, GA 30650



# STATUS OF CLEANUP ACTIVITIES:

Cleanup activities are being conducted for source materials and groundwater.

CLEANUP PRIORITY: The Director has designated this site as a Class IV

### GA EPD DIRECTOR'S DETERMINATION REGARDING CORRECTIVE ACTION:

The Director has determined that this site requires corrective action.

# REGULATED SUBSTANCES RELEASED. AND THREATS TO HUMAN HEALTH AND ENVIRONMENT POSED BY THE RELEASE:

This site has a known release of Tetrachloroethene in groundwater at levels exceeding the reportable quantity. No human exposure via drinking water is suspected from this release. The nearest drinking water well is less than 0.5 miles from the area affected by the release.

Substance Name	GW Soil	Substance Name	GW Soil
1,1,2-Trichloroethane	<b>✓</b>	1,1-Dichloroethane	
Benzene		Cis-1,2-Dichloroethene	
Dichloromethane		p-Dichlorobenzene	
Tetrachloroethene		Trichloroethene	
Trichlorofluoromethane		Vinyl chloride	
Xylenes			

SITE NAME: Screven County Municipal Solid Waste Landfill Rocky Ford Road west of Waters Station Road LOCATION:

Sylvania, Screven County, GA 30467

Latitude  $32^{\circ}44'40"N$ Longitude 81 ° 41 ' 01 " W

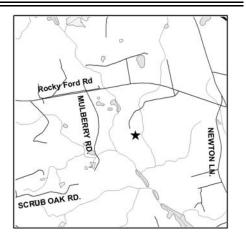
PARCEL NUMBER **ACREAGE** 

**DATE LISTED** 8/4/1995

050 002 265 050 006 129.8 8/4/1995

### LAST KNOWN PROPERTY OWNER:

Screven County Board of Commissioners P. O. Box 158 Sylvania, GA 30467



#### STATUS OF CLEANUP ACTIVITIES:

Cleanup activities are being conducted for source materials and groundwater.

CLEANUP PRIORITY: The Director has designated this site as a Class IV

## GA EPD DIRECTOR'S DETERMINATION REGARDING CORRECTIVE ACTION:

The Director has determined that this site requires corrective action.

## REGULATED SUBSTANCES RELEASED, AND THREATS TO HUMAN HEALTH AND ENVIRONMENT POSED BY THE RELEASE:

This site has a known release of 1,1-Dichloroethene in groundwater at levels exceeding the reportable quantity. No human exposure via drinking water is suspected from this release. The nearest drinking water well is less than 0.5 miles from the area affected by the release.

Substance Name	GW Soil	Substance Name	GW Soil
1,1-Dichloroethane	<b>V</b>	1,1-Dichloroethene	<b>✓</b>
Acetone		Arsenic	
Barium		Benzene	
Beryllium		Carbon disulfide	
Chlorobenzene		Chloroethane	
Cis-1,2-Dichloroethene		Cobalt {reference only, not regulated substance}	
Lead		Nickel	
Selenium		Toluene	
trans-1,2-Dichloroethene		Vanadium {reference only, not regulated substance}	
Vinyl chloride		Zinc	

SITE NAME: Statesboro/Bulloch County Lakeview Rd. Landfill

LOCATION: Lakeview Road

Statesboro, Bulloch County, GA 30459

Latitude 32°28'51"N Longitude 81°47'23"W

ACREAGE PARCEL NUMBER

DATE LISTED

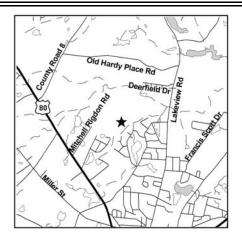
8/4/1995

LAST KNOWN PROPERTY OWNER:

074 000020 000

City of Statesboro P. O. Box 348 Statesboro, GA 30459

84



# STATUS OF CLEANUP ACTIVITIES:

Cleanup activities are being conducted for source materials and groundwater.

CLEANUP PRIORITY: The Director has designated this site as a Class IV

### GA EPD DIRECTOR'S DETERMINATION REGARDING CORRECTIVE ACTION:

The Director has determined that this site requires corrective action.

# REGULATED SUBSTANCES RELEASED, AND THREATS TO HUMAN HEALTH AND ENVIRONMENT POSED BY THE RELEASE:

This site has a known release of Lead in groundwater at levels exceeding the reportable quantity. No human exposure via drinking water is suspected from this release. The nearest drinking water well is less than 0.5 miles from the area affected by the release.

Substance Name	GW Soil	Substance Name	GW Soil
1,1-Dichloroethane	<b>✓</b> □	Acetone	
Antimony		Arsenic	
Barium		Benzene	
bis(2-Ethylhexyl) phthalate		Cadmium	
Chlorobenzene		Chromium	
Cis-1,2-Dichloroethene		Dibutyl phthalate	
Lead		Mercury	
p-Dichlorobenzene		Selenium	
Tetrachloroethene		Trichloroethene	
Trichlorofluoromethane		Vinyl chloride	
Zinc			

SITE NAME: Clayton Co. SR3- Lovejoy Site #2 MSWL

**LOCATION:** 11866 Hastings Bridge Road

Lovejoy, Clayton County, GA 30250

Latitude 33 ° 26 ' 19 " N Longitude 84 ° 18 ' 24 " W

ACREAGE PARCEL NUMBER

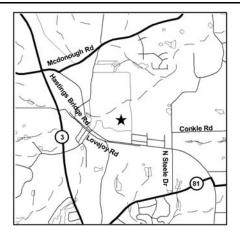
DATE LISTED

95.23 06132 156003

8/4/1995

#### LAST KNOWN PROPERTY OWNER:

Clayton County Board of Commissioners 112 Smith Street Jonesboro, GA 30236



# STATUS OF CLEANUP ACTIVITIES:

Cleanup activities are being conducted for source materials and groundwater.

CLEANUP PRIORITY: The Director has designated this site as a Class IV

### GA EPD DIRECTOR'S DETERMINATION REGARDING CORRECTIVE ACTION:

The Director has determined that this site requires corrective action.

# REGULATED SUBSTANCES RELEASED, AND THREATS TO HUMAN HEALTH AND ENVIRONMENT POSED BY THE RELEASE:

This site has a known release of Vinyl chloride in groundwater at levels exceeding the reportable quantity. No human exposure via drinking water is suspected from this release. The nearest drinking water well is less than 0.5 miles from the area affected by the release.

Substance Name	GW Soil	Substance Name	GW Soil
1,1,2-Trichloroethane		1,1-Dichloroethane	<b>✓</b> □
1,2-Dichloroethane		Acetone	
Antimony		Benzene	
bis(2-Ethylhexyl) phthalate		Chloroethane	
Cis-1,2-Dichloroethene		Dichloromethane	
Ethylbenzene		Naphthalene	
p-Dichlorobenzene		Tetrachloroethene	
Toluene		trans-1,2-Dichloroethene	
Trichloroethene		Vinyl chloride	
Xylenes	<b>✓</b>		

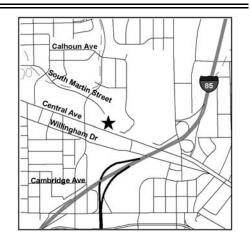
SITE NAME: Tift Site

**LOCATION:** South Martin Street

East Point, Fulton County, GA 30344

Latitude  $33^{\circ}40'$  01 " N Longitude  $84^{\circ}25'$  33 " W

ACREAGE	PARCEL NUMBER	DATE LISTED
13.1	14 0126 LL0407	8/21/1995
1.9	14 0126 LL0373	8/21/1995
2.3	14 0126 LL0381	8/21/1995
3.26	14 0126 LL0142	8/21/1995
0	14 0126 LL0159	8/21/1995
3.1	14 0126 LL0399	8/21/1995



### LAST KNOWN PROPERTY OWNER:

Thomas W. Tift

3401 Norman Berry Dr.

East Point, GA 30344

East Point Housing Authority

3056 Norman Berry Dr.

East Point, GA 30344-2528

Michael Chanin

5105 Randall Lane

Bethesda, MD 20816

## STATUS OF CLEANUP ACTIVITIES:

Cleanup activities are being conducted for source materials, soil, and groundwater.

CLEANUP PRIORITY: The Director has designated this site as a Class I

# GA EPD DIRECTOR'S DETERMINATION REGARDING CORRECTIVE ACTION:

The Director has determined that this site requires corrective action.

# REGULATED SUBSTANCES RELEASED, AND THREATS TO HUMAN HEALTH AND ENVIRONMENT POSED BY THE RELEASE:

This site has a known release of Lead in soil at levels exceeding the reportable quantity. This site has unlimited access. The nearest resident individual is between 301 and 1000 feet from the area affected by the release.

Substance Name	GW Soil	Substance Name	GW Soil
Acetophenone		alpha-Benzenehexachloride	
Antimony		Arsenic	<b>✓ ✓</b>
Barium		Benzo(a)anthracene	
Benzo(a)pyrene		Benzo(b)fluoranthene	
Cadmium		Chrysene	
Copper	<b>✓ ✓</b>	DDE	
DDT		Dieldrin	
Fluoranthene		Indeno(1,2,3-cd)pyrene	
Lead		Mercury	
Nickel		Silver	
Zinc	<b>✓</b>		

SITE NAME: Vogue Cleaners at Columbia Square Shopping Center

**LOCATION:** 4018 Washington Rd.

Martinez, Columbia County, GA 30907

Latitude  $33^{\circ}30'30'N$  Longitude  $82^{\circ}06'10"W$ 

ACREAGE PARCEL NUMBER

DATE LISTED

4.14 J10 079 087

4/3/1996

#### LAST KNOWN PROPERTY OWNER:

Columbia Square Investors LLC c/o S. Klosinski PC.

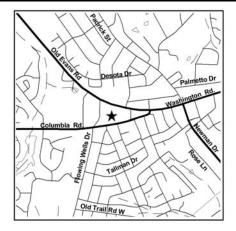
#7 George C. Wilson Ct.

Augusta, GA 30309

Dr. Harinderjit Singh

3685 Wheeler Road, Suite 201

Augusta, GA 30909



### STATUS OF CLEANUP ACTIVITIES:

Cleanup activities are being conducted for source materials, soil, and groundwater.

CLEANUP PRIORITY: The Director has designated this site as a Class V

# GA EPD DIRECTOR'S DETERMINATION REGARDING CORRECTIVE ACTION:

The Director has determined that this site requires corrective action.

# REGULATED SUBSTANCES RELEASED, AND THREATS TO HUMAN HEALTH AND ENVIRONMENT POSED BY THE RELEASE:

This site has a known release of Tetrachloroethene in groundwater at levels exceeding the reportable quantity. No human exposure via drinking water is suspected from this release. The nearest drinking water well is between 0.5 and 1 miles from the area affected by the release.

This site has a known release of Tetrachloroethene in soil at levels exceeding the reportable quantity. This site has unlimited access. The nearest resident individual is less than 300 feet from the area affected by the release.

Substance Name	GW Soil	Substance Name	GW Soil
1,2,4-Trichlorobenzene		Cis-1,2-Dichloroethene	
Naphthalene		Tetrachloroethene	
Toluene		trans-1,2-Dichloroethene	
Trichloroethene	<b>✓</b>	Xylenes	

SITE NAME: Hunter Army Airfield, Fire Training Area

**LOCATION:** Northwest portion of airfield

2-0165-01-001

Savannah, Chatham County, GA 31405

Latitude 32 ° 00 ' 52 " N Longitude 81 ° 08 ' 39 " W

ACREAGE PARCEL NUMBER

70

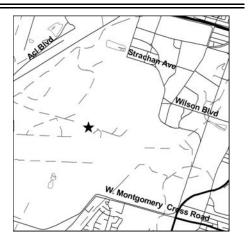
DATE LISTED

8/25/1995

LAST KNOWN PROPERTY OWNER:

Department of the Army c/o Commander, 24th Infantry Division & Ft. Stewart

Fort Stewart, GA 31314



#### STATUS OF CLEANUP ACTIVITIES:

Investigations are being conducted to determine how much cleanup is necessary for source materials, soil, and groundwater.

CLEANUP PRIORITY: The Director has designated this site as a Class II

# GA EPD DIRECTOR'S DETERMINATION REGARDING CORRECTIVE ACTION:

Pending

# REGULATED SUBSTANCES RELEASED, AND THREATS TO HUMAN HEALTH AND ENVIRONMENT POSED BY THE RELEASE:

This site has a known release of Vinyl chloride in groundwater at levels exceeding the reportable quantity. No human exposure via drinking water is suspected from this release. The nearest drinking water well is between 0.5 and 1 miles from the area affected by the release.

Substance Name	GW Soil	Substance Name	GW Soil
Anthracene		Arsenic	<b>~</b>
Barium	<b>~</b>	Benzene	<b>✓</b> □
Benzo(a)anthracene	<b>✓</b>	Benzo(a)pyrene	
Benzo(b)fluoranthene	<b>~</b>	Benzo(k)fluoranthene	
Chromium		Chrysene	
Dibenzo(a,h)anthracene		Indeno(1,2,3-cd)pyrene	
Lead		Lead	
Trichlorofluoromethane	<b>✓</b>	Vinyl chloride	
Xylenes			
-			

SITE NAME: MacGregor Golf Company LOCATION:

1601 South Slappey Boulevard

Albany, Dougherty County, GA 31708

Latitude 31 ° 33 ' 28 " N Longitude 84 ° 10 ' 44 " W

**ACREAGE** PARCEL NUMBER

49.88

**DATE LISTED** 00212/00001/019 9/22/1995

### LAST KNOWN PROPERTY OWNER:

Albany Partners, LLC c/o Eric Gold 32500 Telegraph Road, #222 Bingham Farms, MI 48025



## STATUS OF CLEANUP ACTIVITIES:

Cleanup activities are being conducted for source materials, soil, and groundwater.

CLEANUP PRIORITY: The Director has designated this site as a Class V

## GA EPD DIRECTOR'S DETERMINATION REGARDING CORRECTIVE ACTION:

The Director has determined that this site requires corrective action.

## REGULATED SUBSTANCES RELEASED, AND THREATS TO HUMAN HEALTH AND ENVIRONMENT POSED BY THE RELEASE:

This site has a known release of Vinyl chloride in groundwater at levels exceeding the reportable quantity. No human exposure via drinking water is suspected from this release. The nearest drinking water well is between 0.5 and 1 miles from the area affected by the release.

Substance Name	GW Soil	Substance Name	GW Soil
1,1,1-Trichloroethane		1,1-Dichloroethane	<b>✓</b> □
1,1-Dichloroethene		Benzene	
Chloroform		Chromium	<b>✓ ✓</b>
Cumene		Cyanides (CN anion)	
Ethylbenzene		Lead	
Naphthalene		Nickel	
Selenium		Toluene	
Trichloroethene		Vinyl chloride	
Xylenes			

SITE NAME: Whitehall Street Wire Burning Site

14-0108-0005-040-3

**LOCATION:** 675 Whitehall Street

Atlanta, Fulton County, GA 30310

Latitude 33 ° 44 ' 32 " N Longitude 84 ° 24 ' 33 " W

ACREAGE PARCEL NUMBER

DATE LISTED

10/5/1995

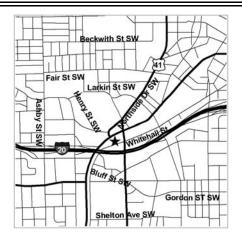
LAST KNOWN PROPERTY OWNER:

Georgia Power Co.

1.997

241 Ralph McGill Blvd. NE; Bin 10221

Atlanta, GA 30308



## STATUS OF CLEANUP ACTIVITIES:

Hazardous Site Response Act cleanup levels have been met for source materials and soil. Investigations are being conducted to determine how much cleanup is necessary for groundwater.

CLEANUP PRIORITY: The Director has designated this site as a Class II

## GA EPD DIRECTOR'S DETERMINATION REGARDING CORRECTIVE ACTION:

Pending

## REGULATED SUBSTANCES RELEASED, AND THREATS TO HUMAN HEALTH AND ENVIRONMENT POSED BY THE RELEASE:

This site has a known release of Lead in soil at levels exceeding the reportable quantity. This site has unlimited access. The nearest resident individual is between 301 and 1000 feet from the area affected by the release.

Substance Name	GW Soil Substance Name	GW Soil
Chromium	<b>✓</b> Lead	

**SITE NAME:** Forstmann & Company, Inc. (Old burn pit)

**LOCATION:** 161 Nathaniel Drive

East Dublin, Laurens County, GA 31021

Latitude 32 ° 32 ' 25 " N Longitude 82 ° 53 ' 07 " W

ACREAGE PARCEL NUMBER

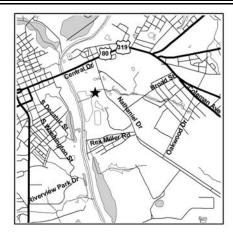
DATE LISTED

10/20/1995

## LAST KNOWN PROPERTY OWNER:

T & M International Trading LLC 12709 Beechnut Street, #165 Houston, TX 77072

E20D 001



## STATUS OF CLEANUP ACTIVITIES:

Hazardous Site Response Act cleanup levels have been met for source materials, soil, and groundwater.

CLEANUP PRIORITY: The Director has designated this site as a Class II

## GA EPD DIRECTOR'S DETERMINATION REGARDING CORRECTIVE ACTION:

Pending

242.04

## REGULATED SUBSTANCES RELEASED, AND THREATS TO HUMAN HEALTH AND ENVIRONMENT POSED BY THE RELEASE:

This site has a known release of Trichloroethene in groundwater at levels exceeding the reportable quantity. No human exposure via drinking water is suspected from this release. The nearest drinking water well is less than 0.5 miles from the area affected by the release.

Substance Name	GW Soil	Substance Name	GW Soil
Trichloroethene	<b>~</b>		
<u> </u>			

SITE NAME: Central of Georgia Railroad Company - Macon Site

**LOCATION:** Ash St. and MLK Jr. Blvd.

Macon, Bibb County, GA 31201

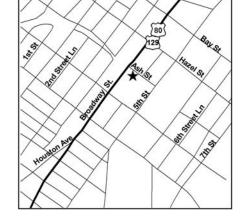
Latitude 32 ° 49 ' 26 " N Longitude 83 ° 38 ' 04 " W

 ACREAGE
 PARCEL NUMBER
 DATE LISTED

 0.34
 Map Q8-2, RR easement in Blks SWC1
 11/8/1995

 0.33
 Map Q8-2, RR easement in Blks SWC1
 11/8/1995

 0.33
 Map Q8-2, RR easement in Blks SWC1
 11/8/1995



### LAST KNOWN PROPERTY OWNER:

Central of Georgia Railroad Co., c/o Norfolk Southern Copr. 1200 Peachtree St., NE Atlanta, GA 30309

#### STATUS OF CLEANUP ACTIVITIES:

Investigations are being conducted to determine how much cleanup is necessary for source materials, soil, and groundwater.

CLEANUP PRIORITY: The Director has designated this site as a Class II

GA EPD DIRECTOR'S DETERMINATION REGARDING CORRECTIVE ACTION:

Pending

# REGULATED SUBSTANCES RELEASED, AND THREATS TO HUMAN HEALTH AND ENVIRONMENT POSED BY THE RELEASE:

This site has a known release of Lead in soil at levels exceeding the reportable quantity. This site has unlimited access. The nearest resident individual is between 301 and 1000 feet from the area affected by the release.

Substance Name	GW Soil Substance Name	GW Soil
Lead		

SITE NAME: Celanese Fiber Company

**LOCATION:** Between Riverside Parkway and Burwell Creek

Rome, Floyd County, GA 30161

Latitude 34 ° 16 ' 20 " N Longitude 85 ° 10 ' 03 " W

ACREAGE PARCEL NUMBER DATE LISTED

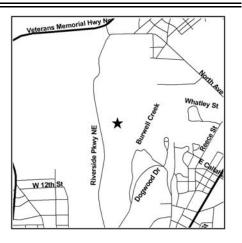
 40.53
 J13X 051
 1/10/1996

 7.24
 J13X 050
 1/10/1996

### LAST KNOWN PROPERTY OWNER:

J. L. Todd Co. 28 Bale St.

Rome, GA 30165



## STATUS OF CLEANUP ACTIVITIES:

Cleanup activities are being conducted for source materials, soil, and groundwater.

CLEANUP PRIORITY: The Director has designated this site as a Class II

## GA EPD DIRECTOR'S DETERMINATION REGARDING CORRECTIVE ACTION:

Pending

## REGULATED SUBSTANCES RELEASED, AND THREATS TO HUMAN HEALTH AND ENVIRONMENT POSED BY THE RELEASE:

This site has a known release of Arsenic in soil at levels exceeding the reportable quantity. This site has unlimited access. The nearest resident individual is between 301 and 1000 feet from the area affected by the release.

Substance Name	GW Soil	Substance Name	GW Soil
Acetone		Anthracene	
Arsenic	<b>✓</b>	Barium	
Benzo(a)anthracene		Benzo(a)pyrene	
Benzo(b)fluoranthene		Beryllium	
Chromium		Chrysene	
Copper		Fluoranthene	
Lead		Naphthalene	
PCBs		Phenanthrene	
Pyrene		Tetrachloroethene	
Zinc			

SITE NAME: AMC International, Inc.

**LOCATION:** 310 Brookhollow Industrial Boulevard

Dalton, Whitfield County, GA 30721

Latitude 34 ° 42 ' 28 " N Longitude 84 ° 57 ' 18 " W

ACREAGE PARCEL NUMBER

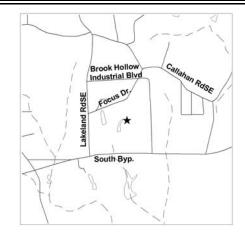
DATE LISTED

1/3/1996

4.58 13-025-01-007

LAST KNOWN PROPERTY OWNER:

AMC Whitfield Holdings, LLC 1141 Crest Valley Drive Atlanta, GA 30327



## STATUS OF CLEANUP ACTIVITIES:

Cleanup activities are being conducted for source materials, soil, and groundwater.

CLEANUP PRIORITY: The Director has designated this site as a Class V

## GA EPD DIRECTOR'S DETERMINATION REGARDING CORRECTIVE ACTION:

The Director has determined that this site requires corrective action.

## REGULATED SUBSTANCES RELEASED, AND THREATS TO HUMAN HEALTH AND ENVIRONMENT POSED BY THE RELEASE:

This site has a known release of Carbon tetrachloride in groundwater at levels exceeding the reportable quantity. No human exposure via drinking water is suspected from this release. The nearest drinking water well is less than 0.5 miles from the area affected by the release.

Substance Name	GW Soil	Substance Name	GW Soil
1,1,1-Trichloroethane	<b>✓</b>	1,1,2-Trichloroethane	<b>V</b>
1,1-Dichloroethane		1,1-Dichloroethene	
1,2-Dichloroethane	<b>✓</b>	Acetone	
Carbon tetrachloride	<b>✓</b>	Dichlorobromomethane	
Dichloromethane		Ethylbenzene	
Methyl chloride	<b>✓</b>	Methyl ethyl ketone	
Methyl isobutyl ketone	<b>✓</b>	Styrene	
Tetrachloroethene	<b>✓</b>	Trichloroethene	
Xylenes			

**SITE NAME:** McKenzie Tank Lines, Inc.

LOCATION: 111 Grange Rd.

Port Wentworth, Chatham County, GA 31407

Latitude 32 ° 08 ' 16 " N Longitude 81 ° 09 ' 10 " W

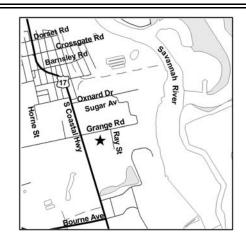
ACREAGE PARCEL NUMBER

DATE LISTED

44.39 7-0022 01-025 18.21 7-0021 01-010 1/5/1996 1/5/1996

## LAST KNOWN PROPERTY OWNER:

Georgia Ports Authority P. O. Box 2406 Savannah, GA 31402



### STATUS OF CLEANUP ACTIVITIES:

Cleanup activities are being conducted for source materials, soil, and groundwater.

CLEANUP PRIORITY: The Director has designated this site as a Class V

## GA EPD DIRECTOR'S DETERMINATION REGARDING CORRECTIVE ACTION:

The Director has determined that this site requires corrective action.

## REGULATED SUBSTANCES RELEASED, AND THREATS TO HUMAN HEALTH AND ENVIRONMENT POSED BY THE RELEASE:

This site has a known release of Vinyl chloride in groundwater at levels exceeding the reportable quantity. No human exposure via drinking water is suspected from this release. The nearest drinking water well is between 1 and 2 miles from the area affected by the release.

Substance Name	GW Soil	Substance Name	GW Soil
1,1,1-Trichloroethane	<b>~</b>	1,1-Dichloroethane	
1,1-Dichloroethene	<b>✓</b>	Chloroethane	<b>✓</b> □
Chloroform	<b>✓</b>	Cis-1,2-Dichloroethene	
Dichloromethane		Tetrachloroethene	
trans-1,2-Dichloroethene	<b>~</b>	Trichloroethene	
Vinyl chloride	<b>✓</b>		

**SITE NAME:** Rally Restaurant & Briarcliff Station (Former)

**LOCATION:** 2410 North Druid Hills

Atlanta, DeKalb County, GA 30329

Latitude 33 ° 49 ' 38 " N Longitude 84 ° 19 ' 41 " W

ACREAGE PARCEL NUMBER

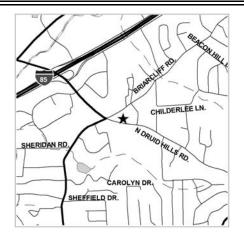
**DATE LISTED**3/12/1996
3/12/1996

0.7 18 152 01 52 2.71 18 152 01 42

## LAST KNOWN PROPERTY OWNER:

Scarlett & Associates PO Box 8020

Biloxi, MS 39535-8020



### STATUS OF CLEANUP ACTIVITIES:

Cleanup activities are being conducted for source materials, soil, and groundwater.

CLEANUP PRIORITY: The Director has designated this site as a Class I

## GA EPD DIRECTOR'S DETERMINATION REGARDING CORRECTIVE ACTION:

The Director has determined that this site requires corrective action.

## REGULATED SUBSTANCES RELEASED, AND THREATS TO HUMAN HEALTH AND ENVIRONMENT POSED BY THE RELEASE:

This site has a known release of Tetrachloroethene in soil at levels exceeding the reportable quantity. This site has unlimited access. The nearest resident individual is less than 300 feet from the area affected by the release.

Substance Name	GW Soil	Substance Name	GW Soil
1,2-Dichloroethane	<b>✓</b>	Acetone	
Benzene	<b>✓</b> ✓	Carbon disulfide	
Chloroform	$\checkmark$	Cumene	
Ethylbenzene	<b>✓</b>	Ethylene dibromide	
Lead		Methyl ethyl ketone	
m-Xylene	<b>✓</b>	Naphthalene	
o-Xylene	$\checkmark$	p-Xylene	
Tetrachloroethene	<b>✓</b>	Toluene	
Xylenes	<b>✓</b>		

SITE NAME: Muse Scrap Metals

**LOCATION:** 890 Stripling Chapel Road

Carrollton, Carroll County, GA 30116

Latitude 33 ° 32 ' 39 " N Longitude 85 ° 03 ' 50 " W

ACREAGE PARCEL NUMBER

DATE LISTED

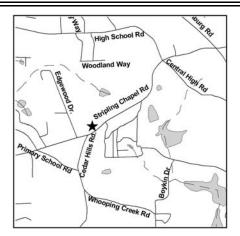
6/24/1996

LAST KNOWN PROPERTY OWNER:

111 0143

Johnnie Muse 209 Myrtle Street Carrollton, GA 30116

2.04



## STATUS OF CLEANUP ACTIVITIES:

Cleanup activities are being conducted for soil and groundwater. Hazardous Site Response Act cleanup levels have been met for source materials.

CLEANUP PRIORITY: The Director has designated this site as a Class II

## GA EPD DIRECTOR'S DETERMINATION REGARDING CORRECTIVE ACTION:

Pending

## REGULATED SUBSTANCES RELEASED, AND THREATS TO HUMAN HEALTH AND ENVIRONMENT POSED BY THE RELEASE:

This site has a release of Lead that exceeds a reportable quantity because it has the potential to contaminate groundwater. The nearest drinking water well is less than 0.5 miles from the area affected by the release.

This site has a known release of Lead in soil at levels exceeding the reportable quantity. This site has unlimited access. The nearest resident individual is less than 300 feet from the area affected by the release.

Substance Name	GW Soil	Substance Name	GW Soil
1,1,1-Trichloroethane	<b>V</b>	1,1-Dichloroethene	<b>V</b>
Acetone		Aroclor 1260	
Barium		Cadmium	
Chromium		Dichloromethane	
Fluoranthene		Lead	<b>✓ ✓</b>
Mercury		Methyl ethyl ketone	
Methyl isobutyl ketone		Selenium	
Styrene		Trichlorofluoromethane	
Xylenes			

SITE NAME: Savannah Electric - Plant Kraft

LOCATION: Crossgate Road

Port Wentworth, Chatham County, GA 31407

Latitude 32 ° 08 ' 54 " N Longitude 81 ° 08 ' 52 " W

ACREAGE PARCEL NUMBER

62.295

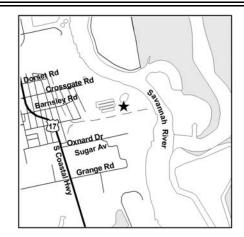
DATE LISTED

5/10/1996

LAST KNOWN PROPERTY OWNER:

Georgia Power 241 Ralph McGill Blvd., NE, BIN 10221 Atlanta, GA 30309

1-0727-01-001



## STATUS OF CLEANUP ACTIVITIES:

Cleanup activities are being conducted for source materials, soil, and groundwater.

CLEANUP PRIORITY: The Director has designated this site as a Class V

## GA EPD DIRECTOR'S DETERMINATION REGARDING CORRECTIVE ACTION:

The Director has determined that this site requires corrective action.

## REGULATED SUBSTANCES RELEASED, AND THREATS TO HUMAN HEALTH AND ENVIRONMENT POSED BY THE RELEASE:

This site has a known release of Benzo(a)pyrene in groundwater at levels exceeding the reportable quantity. No human exposure via drinking water is suspected from this release. The nearest drinking water well is less than 0.5 miles from the area affected by the release.

This site has a known release of Benzo(a)pyrene in soil at levels exceeding the reportable quantity. This site has limited access. The nearest resident individual is less than 300 feet from the area affected by the release.

Substance Name	GW Soil	Substance Name	GW Soil
Acenaphthene		Acenaphthylene	
Anthracene	<b>✓</b>	Arsenic	
Barium		Benzo(a)anthracene	
Benzo(a)pyrene	<b>✓</b>	Benzo(b)fluoranthene	
Benzo(ghi)perylene	<b>✓</b>	Benzo(k)fluoranthene	
Beryllium		Chrysene	
Fluoranthene	<b>✓ ✓</b>	Fluorene	
Indeno(1,2,3-cd)pyrene	<b>✓</b>	Naphthalene	
Nickel		Phenanthrene	
Pyrene	<b>~</b>	Thallium	

17-0253-0010-072-5

SITE NAME: 2386 Paul Avenue LOCATION: 2386 Paul Avenue

Atlanta, Fulton County, GA 30318

Latitude 33 ° 49 ' 11 " N Longitude 84 ° 28 ' 31 " W

ACREAGE PARCEL NUMBER

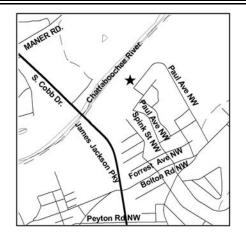
DATE LISTED

11/27/1996

## LAST KNOWN PROPERTY OWNER:

Cristina Roe 2386 Paul Ave. Atlanta, GA 30318

0.2



## STATUS OF CLEANUP ACTIVITIES:

Cleanup activities are being conducted for source materials and soil. Hazardous Site Response Act cleanup levels have been met for groundwater.

CLEANUP PRIORITY: The Director has designated this site as a Class I

## GA EPD DIRECTOR'S DETERMINATION REGARDING CORRECTIVE ACTION:

The Director has determined that this site requires corrective action.

## REGULATED SUBSTANCES RELEASED, AND THREATS TO HUMAN HEALTH AND ENVIRONMENT POSED BY THE RELEASE:

This site has a known release of Lead in soil at levels exceeding the reportable quantity. This site has unlimited access. The nearest resident individual is less than 300 feet from the area affected by the release.

Substance Name	GW Soil	Substance Name	GW Soil
Arsenic		Chromium	
Lead		Silver	

**SITE NAME:** Stephenson Chemical Company

**LOCATION:** 2444 West Point Avenue

College Park, Fulton County, GA 30337

Latitude  $33^{\circ}37'45"N$  Longitude  $84^{\circ}28'09"W$ 

 ACREAGE
 PARCEL NUMBER
 DATE LISTED

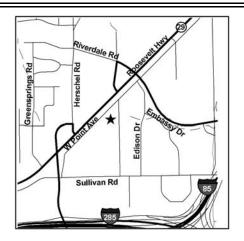
 22.91
 130036LL1414
 9/12/1996

 14.13
 130036LL1430
 9/12/1996

 4.8
 130036LL1109
 9/12/1996

### LAST KNOWN PROPERTY OWNER:

Stephenson Chemical Company, Inc., c/o Calvin Stephenson, Jr., Registered Agent 212 Cherokee Springs Way Woodstock, GA 30188



#### STATUS OF CLEANUP ACTIVITIES:

Cleanup activities are being conducted for source materials, soil, and groundwater.

CLEANUP PRIORITY: The Director has designated this site as a Class I

### GA EPD DIRECTOR'S DETERMINATION REGARDING CORRECTIVE ACTION:

The Director has determined that this site requires corrective action.

## REGULATED SUBSTANCES RELEASED, AND THREATS TO HUMAN HEALTH AND ENVIRONMENT POSED BY THE RELEASE:

This site has a known release of Lindane in groundwater at levels exceeding the reportable quantity. No human exposure via drinking water is suspected from this release. The nearest drinking water well is less than 0.5 miles from the area affected by the release.

GW Soil	Substance Name	GW Soil
<b>V</b>	alpha-Benzenehexachloride	
	beta-Benzenehexachloride	<b>✓ ✓</b>
	delta-Benzenehexachloride	
	Ethylbenzene	
	Heptachlor epoxide	
	Toluene	
		alpha-Benzenehexachloride beta-Benzenehexachloride delta-Benzenehexachloride delta-Benzenehexachloride tethylbenzene Heptachlor epoxide Toluene

SITE NAME: Reynolds Metals Co. LOCATION: 278 Hwy. 319 S.

Moultrie, Colquitt County, GA 31768-1299

Latitude 31 ° 06 ' 42 " N Longitude 83 ° 47 ' 27 " W

ACREAGE PARCEL NUMBER

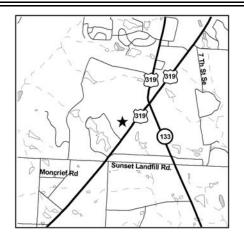
DATE LISTED

28.03 M052 012 10/9/1996

## LAST KNOWN PROPERTY OWNER:

Dev. Athy. Brooks, Colquitt, Grady, Mitchell, Thomas Cty.
P.O. Box 487

Moultrie, Ga 31775-0487



## STATUS OF CLEANUP ACTIVITIES:

Cleanup activities are being conducted for source materials, soil, and groundwater.

CLEANUP PRIORITY: The Director has designated this site as a Class V

## GA EPD DIRECTOR'S DETERMINATION REGARDING CORRECTIVE ACTION:

The Director has determined that this site requires corrective action.

## REGULATED SUBSTANCES RELEASED, AND THREATS TO HUMAN HEALTH AND ENVIRONMENT POSED BY THE RELEASE:

This site has a known release of Tetrachloroethene in groundwater at levels exceeding the reportable quantity. No human exposure via drinking water is suspected from this release. The nearest drinking water well is between 0.5 and 1 miles from the area affected by the release.

Substance Name	GW Soil	Substance Name	GW Soil
1,1-Dichloroethane		1,1-Dichloroethene	
Acetone		Carbon disulfide	
Chloroethane		Cis-1,2-Dichloroethene	
Dichloromethane		Ethylbenzene	
Isobutyl alcohol		Methyl chloride	
Methyl ethyl ketone		Methylene bromide	
Tetrachloroethene		Trichloroethene	
Vinyl chloride	<b>~</b>		

SITE NAME: Hoxsie's Cleaners (Former)

LOCATION: 106 South Lee Street

Americus, Sumter County, GA 31709

Latitude 32 ° 04 ' 18 " N Longitude 84 ° 13 ' 56 " W

ACREAGE PARCEL NUMBER

DATE LISTED

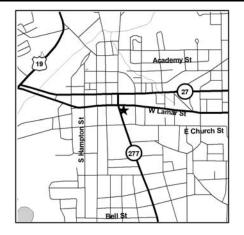
0.23 7-8-26 12/20/1996

### LAST KNOWN PROPERTY OWNER:

Clifford M. Fulghum

PO Box 745

Americus, GA 31709



EPD received notification of a release to the following property(s), and determined on the indicated date that the property should be sublisted as part of this site.

PARCEL NAME	ACREAGE	PARCEL NUMBER	DATE LISTED
City of Americus, 119/121 S. Lee Street	3.03	3-2-7	3/20/2011
Stafford 132 Lee LLC, 132 S. Lee Street	3.36	7-8-1	12/20/1996

## STATUS OF CLEANUP ACTIVITIES:

Investigations are being conducted to determine how much cleanup is necessary for source materials, soil, and groundwater.

CLEANUP PRIORITY: The Director has designated this site as a Class I

### GA EPD DIRECTOR'S DETERMINATION REGARDING CORRECTIVE ACTION:

The Director has determined that this site requires corrective action.

## REGULATED SUBSTANCES RELEASED, AND THREATS TO HUMAN HEALTH AND ENVIRONMENT POSED BY THE RELEASE:

This site has a known release of Tetrachloroethene in groundwater at levels exceeding the reportable quantity. No human exposure via drinking water is suspected from this release. The nearest drinking water well is less than 0.5 miles from the area affected by the release.

This site has a known release of Tetrachloroethene in soil at levels exceeding the reportable quantity. This site has unlimited access. The nearest resident individual is less than 300 feet from the area affected by the release.

Substance Name	GW Soil	Substance Name	GW Soil
Anthracene		Antimony	
Arsenic		Barium	<b>✓</b>
Benzene		Benzo(a)anthracene	
Benzo(a)pyrene		Benzo(b)fluoranthene	
Benzo(k)fluoranthene		Beryllium	
bis(2-Ethylhexyl) phthalate		Chloroform	<b>~</b> _
Chromium		Chrysene	
Cis-1,2-Dichloroethene	<b>V</b>	Copper	
Dieldrin		Ethylbenzene	
Fluoranthene		Indeno(1,2,3-cd)pyrene	
Lead	<b>✓</b>	Mercury	
Nickel		Phenanthrene	
Pyrene		Silver	
Tetrachloroethene	<b>V</b>	Toluene	

# GEORGIA ENVIRONMENTAL PROTECTION DIVISION HAZARDOUS SITE INVENTORY

Site Number 10426

Trichloroethene	✓ Zinc	<b>✓ ✓</b>
		<del></del>

SITE NAME: Vulcan Performance Chemicals (Former)

5544 Oakdale Road LOCATION:

Smyrna, Cobb County, GA 30082

Latitude 33 o 49 o 9 N Longitude 84 ° 30 ' 06 " W

**ACREAGE** PARCEL NUMBER

59.6546

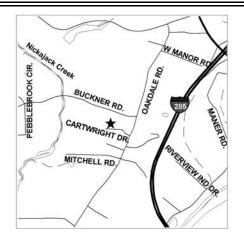
**DATE LISTED** 

11/15/1996

### LAST KNOWN PROPERTY OWNER:

Compass Chemical International LLC 5544 Oakdale Road Smyrna, GA 30082

17061400040



## STATUS OF CLEANUP ACTIVITIES:

Cleanup activities are being conducted for source materials, soil, and groundwater.

CLEANUP PRIORITY: The Director has designated this site as a Class V

## GA EPD DIRECTOR'S DETERMINATION REGARDING CORRECTIVE ACTION:

The Director has determined that this site requires corrective action.

## REGULATED SUBSTANCES RELEASED. AND THREATS TO HUMAN HEALTH AND ENVIRONMENT POSED BY THE RELEASE:

This site has a known release of Vinyl Chloride in groundwater at levels exceeding the reportable quantity. No human exposure via drinking water is suspected from this release. The nearest drinking water well is less than 0.5 miles from the area affected by the release.

Substance Name	GW Soil	Substance Name	GW Soil
1,1,1-Trichloroethane	<b>✓</b> □	1,1-Dichloroethane	
1,1-Dichloroethene	<b>✓ ✓</b>	1,2,4-Trichlorobenzene	
1,2-Dichloroethane	<b>✓</b> □	1,2-Dichloropropane	
2,4-Dimethylphenol	<b>✓</b> □	4-Chloro-3-methylphenol	
Acetone	<b>✓</b> □	Arsenic	
Benzene	<b>✓</b> □	bis(2-Ethylhexyl) phthalate	
Cadmium	<b>✓</b> □	Chloroform	
Chromium	<b>✓</b> □	Copper	
Cumene	<b>✓</b> □	Dichlorobromomethane	
Dichloroethyl ether	<b>✓</b> □	Dichloromethane	
Ethylbenzene	<b>✓</b> □	Formaldehyde	
Lead	<b>V</b>	Methyl chloride	
Methyl ethyl ketone	<b>✓</b> □	Methyl isobutyl ketone	
Naphthalene	<b>✓</b> □	Nickel	
o-Cresol	<b>~</b>	p-Dichlorobenzene	
Phenol	<b>✓</b> □	Tetrachloroethene	
Toluene	<b>~</b>	trans-1,2-Dichloroethene	
Trichloroethene	<b>✓ ✓</b>	Vinyl chloride	
Xylenes		Zinc	

SITE NAME: Home Oil

1.46

LOCATION: 223 Cherry Avenue

Blakely, Early County, GA 39823

Latitude 31 ° 22 ' 40 " N Longitude 84 ° 56 ' 42 " W

ACREAGE PARCEL NUMBER

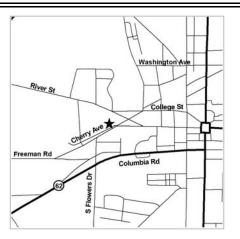
DATE LISTED

1/24/1997

## LAST KNOWN PROPERTY OWNER:

B006006011

Home Oil Company, Inc. 5744 E US Highway 84 Ashford, AL 36312-4202



## STATUS OF CLEANUP ACTIVITIES:

Cleanup activities are being conducted for source materials, soil, and groundwater.

CLEANUP PRIORITY: The Director has designated this site as a Class II

## GA EPD DIRECTOR'S DETERMINATION REGARDING CORRECTIVE ACTION:

Pending

## REGULATED SUBSTANCES RELEASED, AND THREATS TO HUMAN HEALTH AND ENVIRONMENT POSED BY THE RELEASE:

This site has a known release of Benzene in groundwater at levels exceeding the reportable quantity. No human exposure via drinking water is suspected from this release. The nearest drinking water well is less than 0.5 miles from the area affected by the release.

Substance Name	GW Soil	Substance Name	GW Soil
Acenaphthene	<b>✓</b>	Acenaphthylene	
Anthracene	<b>✓</b>	Benzene	
Benzo(a)anthracene	<b>✓</b>	Benzo(a)pyrene	
Benzo(b)fluoranthene		Benzo(k)fluoranthene	
Chrysene	<b>✓</b>	Dibenzo(a,h)anthracene	
Ethylbenzene	<b>✓</b>	Fluoranthene	
Fluorene	<b>✓</b>	Naphthalene	
Phenanthrene	<b>✓</b>	Pyrene	
Toluene	<b>V</b>	Xylenes	<b>✓</b>

SITE NAME: ARAMARK Uniform Services

LOCATION: 202 N. Cassidy Road

Thomasville, Thomas County, GA 31792

Latitude 30 ° 50 ' 56 " N Longitude 83 ° 59 ' 30 " W

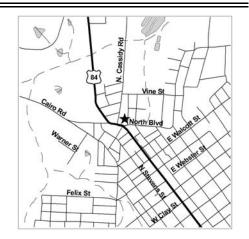
ACREAGE PARCEL NUMBER

DATE LISTED

2.78 002 031004 1/24/1997

### LAST KNOWN PROPERTY OWNER:

ARAMARK Uniform & Career Apparel, Inc. 115 N. First Street Burbank, CA 91502



## STATUS OF CLEANUP ACTIVITIES:

Cleanup activities are being conducted for source materials, soil, and groundwater.

CLEANUP PRIORITY: The Director has designated this site as a Class V

## GA EPD DIRECTOR'S DETERMINATION REGARDING CORRECTIVE ACTION:

The Director has determined that this site requires corrective action.

## REGULATED SUBSTANCES RELEASED, AND THREATS TO HUMAN HEALTH AND ENVIRONMENT POSED BY THE RELEASE:

This site has a known release of Vinyl chloride in groundwater at levels exceeding the reportable quantity. No human exposure via drinking water is suspected from this release. The nearest drinking water well is less than 0.5 miles from the area affected by the release.

This site has a known release of Tetrachloroethene in soil at levels exceeding the reportable quantity. This site has unlimited access. The nearest resident individual is less than 300 feet from the area affected by the release.

Substance Name	GW Soil	Substance Name	GW Soil
Cis-1,2-Dichloroethene	<b>V</b>	Tetrachloroethene	<b>V V</b>
Toluene		Trichloroethene	
Vinyl chloride	<b>✓</b>		

**SITE NAME:** Rental Uniform Service of Griffin

**LOCATION:** 1156 Uniform Road

Griffin, Spalding County, GA 30223

Latitude 33 ° 13 ' 31 " N Longitude 84 ° 16 ' 45 " W

ACREAGE PARCEL NUMBER

DATE LISTED

047A01006 3/19/1997

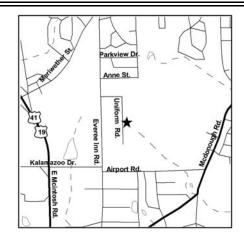
### LAST KNOWN PROPERTY OWNER:

Rental Uniform Service of Griffin c/o Cintas Corp ATTN: ACCTG ASST - 90C [GROUP ID(IE

NEG]

6

6800 Cintas Blvd. Cincinnati, OH 45040



### STATUS OF CLEANUP ACTIVITIES:

Cleanup activities are being conducted for source materials, soil, and groundwater.

CLEANUP PRIORITY: The Director has designated this site as a Class V

### GA EPD DIRECTOR'S DETERMINATION REGARDING CORRECTIVE ACTION:

The Director has determined that this site requires corrective action.

## REGULATED SUBSTANCES RELEASED, AND THREATS TO HUMAN HEALTH AND ENVIRONMENT POSED BY THE RELEASE:

This site has a known release of Tetrachloroethene in groundwater at levels exceeding the reportable quantity. No human exposure via drinking water is suspected from this release. The nearest drinking water well is less than 0.5 miles from the area affected by the release.

Substance Name	GW Soil	Substance Name	GW Soil
Cis-1,2-Dichloroethene	<b>V</b>	Tetrachloroethene	<b>V V</b>
Toluene		trans-1,2-Dichloroethene	<b>~</b>
Trichloroethene	<b>✓</b>	Vinyl chloride	<b>✓ ✓</b>

SITE NAME: GIW Industries, Inc. 5000 Wrightsboro Road LOCATION:

Grovetown, Columbia County, GA 30813

Latitude  $33^{\circ}27'25"N$ Longitude 82 ° 11 ' 17 " W

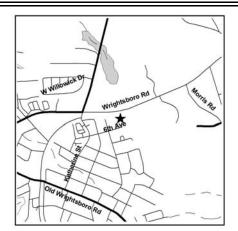
**ACREAGE** PARCEL NUMBER **DATE LISTED** 

2/10/1997

069 102 LAST KNOWN PROPERTY OWNER:

> GIW Industries, Inc. 5000 Wrightsboro Road Grovetown, GA 30813

93.62



## STATUS OF CLEANUP ACTIVITIES:

Cleanup activities are being conducted for source materials, soil, and groundwater.

CLEANUP PRIORITY: The Director has designated this site as a Class II

## GA EPD DIRECTOR'S DETERMINATION REGARDING CORRECTIVE ACTION:

Pending

## REGULATED SUBSTANCES RELEASED, AND THREATS TO HUMAN HEALTH AND ENVIRONMENT POSED BY THE RELEASE:

This site has a known release of Benzo(a)pyrene in groundwater at levels exceeding the reportable quantity. No human exposure via drinking water is suspected from this release. The nearest drinking water well is less than 0.5 miles from the area affected by the release.

Substance Name	GW Soil	Substance Name	GW Soil
1,1-Dichloroethene	<b>✓</b>	Acenaphthene	<b>~</b>
Anthracene		Benzo(a)pyrene	
Chloroethane		Chromium	
Dibenzo(a,h)anthracene		Fluoranthene	
Fluorene		Lead	
Naphthalene		Nickel	
Pyrene		Tetrachloroethene	
Vinyl chloride	<b>✓</b>		

SITE NAME: Jones County Municipal Solid Waste Landfill

LOCATION: Cumslo Road

Gray, Jones County, GA 31032

Latitude 32 ° 59 ' 00 " N Longitude 83 ° 32 ' 03 " W

ACREAGE PARCEL NUMBER

DATE LISTED

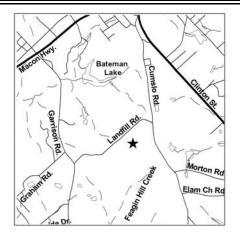
3/27/1997

LAST KNOWN PROPERTY OWNER:

J45 00 093

Jones County P. O. Box 1359 Gray, GA 31032

91.18



## STATUS OF CLEANUP ACTIVITIES:

Cleanup activities are being conducted for source materials and groundwater.

CLEANUP PRIORITY: The Director has designated this site as a Class IV

### GA EPD DIRECTOR'S DETERMINATION REGARDING CORRECTIVE ACTION:

The Director has determined that this site requires corrective action.

## REGULATED SUBSTANCES RELEASED, AND THREATS TO HUMAN HEALTH AND ENVIRONMENT POSED BY THE RELEASE:

This site has a known release of Cadmium in groundwater at levels exceeding the reportable quantity. No human exposure via drinking water is suspected from this release. The nearest drinking water well is less than 0.5 miles from the area affected by the release.

Substance Name	GW Soil	Substance Name	GW Soil
1,1-Dichloroethane		Barium	
Cadmium	<b>✓</b>	Cobalt {reference only, not regulated substance}	
Dichloromethane		Nickel	
Vanadium {reference only, not regulated substance}	<b>✓</b>	Vinyl chloride	

SITE NAME: Blue Ribbon Dry Cleaners LOCATION: 2021 Montgomery Street

Savannah, Chatham County, GA 31401

Latitude 32 ° 03 ' 31 " N Longitude 81 ° 06 ' 16 " W

ACREAGE PARCEL NUMBER

2-0073-11-006

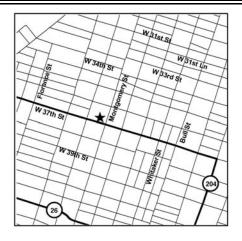
DATE LISTED

3/3/1997

LAST KNOWN PROPERTY OWNER:

Willie Ginn 1023 East 37th Street Savannah, GA 31401

2.5



## STATUS OF CLEANUP ACTIVITIES:

Cleanup activities are being conducted for source materials, soil, and groundwater.

CLEANUP PRIORITY: The Director has designated this site as a Class I

### GA EPD DIRECTOR'S DETERMINATION REGARDING CORRECTIVE ACTION:

The Director has determined that this site requires corrective action.

## REGULATED SUBSTANCES RELEASED, AND THREATS TO HUMAN HEALTH AND ENVIRONMENT POSED BY THE RELEASE:

This site has a known release of Tetrachloroethene in groundwater at levels exceeding the reportable quantity. No human exposure via drinking water is suspected from this release. The nearest drinking water well is between 0.5 and 1 miles from the area affected by the release.

This site has a known release of Tetrachloroethene in soil at levels exceeding the reportable quantity. This site has unlimited access. The nearest resident individual is less than 300 feet from the area affected by the release.

Substance Name	GW Soil	Substance Name	GW Soil
Cis-1,2-Dichloroethene	<b>V</b>	Methyl chloride	
Tetrachloroethene	<b>✓</b>	Trichloroethene	

**SITE NAME:** Cascade Springs Dry Cleaner

14F-0010-LL-0632

**LOCATION:** 1180 Utoy Springs Rd.

Atlanta, Fulton County, GA 30331

Latitude 33 ° 43 ' 18 " N Longitude 84 ° 30 ' 23 " W

ACREAGE PARCEL NUMBER

DATE LISTED

4/2/1997

### LAST KNOWN PROPERTY OWNER:

Sams Cores, Inc. 1180 Utoy Springs Rd. Atlanta, GA 30331

1.131



## STATUS OF CLEANUP ACTIVITIES:

Investigations are being conducted to determine how much cleanup is necessary for source materials, soil, and groundwater.

CLEANUP PRIORITY: The Director has designated this site as a Class I

## GA EPD DIRECTOR'S DETERMINATION REGARDING CORRECTIVE ACTION:

The Director has determined that this site requires corrective action.

## REGULATED SUBSTANCES RELEASED, AND THREATS TO HUMAN HEALTH AND ENVIRONMENT POSED BY THE RELEASE:

This site has a known release of Tetrachloroethene in groundwater at levels exceeding the reportable quantity. No human exposure via drinking water is suspected from this release. The nearest drinking water well is between 0.5 and 1 miles from the area affected by the release.

Substance Name	GW Soil	Substance Name	GW Soil
Tetrachloroethene	<b>✓</b> ✓		

SITE NAME: Mindis Recycling-Shredding Division

17-0245-LL-058-8

**LOCATION:** 2100 Spink Street

Atlanta, Fulton County, GA 30318

Latitude 33 ° 48 ' 32 " N Longitude 84 ° 27 ' 48 " W

ACREAGE PARCEL NUMBER

DATE LISTED

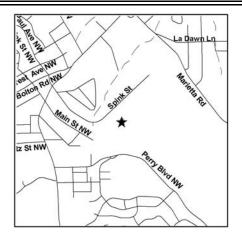
6/15/1998

LAST KNOWN PROPERTY OWNER:

Ruth Yardum P. O. Box 5754

19.87

Sherman Oaks, CA 91413



## STATUS OF CLEANUP ACTIVITIES:

Investigations are being conducted to determine how much cleanup is necessary for source materials, soil, and groundwater.

CLEANUP PRIORITY: The Director has designated this site as a Class II

## GA EPD DIRECTOR'S DETERMINATION REGARDING CORRECTIVE ACTION:

Pending

## REGULATED SUBSTANCES RELEASED, AND THREATS TO HUMAN HEALTH AND ENVIRONMENT POSED BY THE RELEASE:

This site has a known release of Lead in soil at levels exceeding the reportable quantity. This site has limited access. The nearest resident individual is between 301 and 1000 feet from the area affected by the release.

Substance Name	GW Soll	Substance Name	GW Soil
Barium		bis(2-Ethylhexyl) phthalate	
Chromium		Lead	
Nickel		PCBs	
Thallium		Toluene	

SITE NAME: White County - Duke's Creek MSW Landfill

Asbestos Road/Hwy 75 Alternate LOCATION:

Cleveland, White County, GA 30528

Latitude  $34^{\circ}40'11"N$ Longitude 83 ° 45 ' 39 " W

**ACREAGE** PARCEL NUMBER

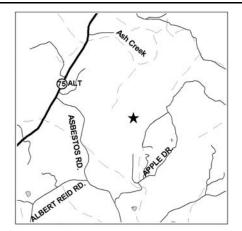
28.4

**DATE LISTED** 

3/27/1997

044 001 LAST KNOWN PROPERTY OWNER:

> White County Board of Commissioners 59 South Main Street, Suite A Cleveland, GA 30528



## STATUS OF CLEANUP ACTIVITIES:

Cleanup activities are being conducted for source materials and groundwater.

CLEANUP PRIORITY: The Director has designated this site as a Class IV

## GA EPD DIRECTOR'S DETERMINATION REGARDING CORRECTIVE ACTION:

The Director has determined that this site requires corrective action.

## REGULATED SUBSTANCES RELEASED, AND THREATS TO HUMAN HEALTH AND ENVIRONMENT POSED BY THE RELEASE:

This site has a known release of Vinyl chloride in groundwater at levels exceeding the reportable quantity. No human exposure via drinking water is suspected from this release. The nearest drinking water well is between 0.5 and 1 miles from the area affected by the release.

Substance Name	GW Soil	Substance Name	GW Soil
1,1,1-Trichloroethane	<b>✓</b>	1,1-Dichloroethane	<b>✓</b>
1,1-Dichloroethene	<b>✓</b>	Arsenic	
Barium	<b>✓</b>	Benzene	$\checkmark$
Beryllium	<b>✓</b>	Chromium	
Copper	<b>✓</b>	Cyanides (soluble salts and complexes) n.o.s.	$\checkmark$
Dichloromethane	<b>✓</b>	Lead	
Mercury		Naphthalene	<b>✓</b> □
Nickel		p-Dichlorobenzene	<b>✓</b>
Vinyl chloride	<b>✓</b>	Zinc	$\checkmark$

SITE NAME: Macon County SR 49 North MSWL

LOCATION: SR 49 North

80.43

Oglethorpe, Macon County, GA 31068

Latitude 32°21'53"N Longitude 84°01'10"W

ACREAGE PARCEL NUMBER

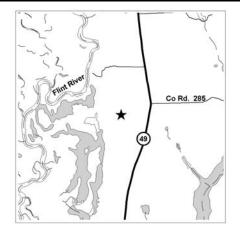
DATE LISTED

3/27/1997

LAST KNOWN PROPERTY OWNER:

10580 0006

Macon County Board of Commissioners Post Office Box 297 Oglethorpe, GA 31068



## STATUS OF CLEANUP ACTIVITIES:

Cleanup activities are being conducted for source materials and groundwater.

CLEANUP PRIORITY: The Director has designated this site as a Class IV

### GA EPD DIRECTOR'S DETERMINATION REGARDING CORRECTIVE ACTION:

The Director has determined that this site requires corrective action.

# REGULATED SUBSTANCES RELEASED, AND THREATS TO HUMAN HEALTH AND ENVIRONMENT POSED BY THE RELEASE:

This site has a known release of Mercury in groundwater at levels exceeding the reportable quantity. No human exposure via drinking water is suspected from this release. The nearest drinking water well is less than 0.5 miles from the area affected by the release.

Substance Name	GW Soil	Substance Name	GW Soil
1,1-Dichloroethane	<b>✓</b>	Antimony	<b>✓</b> □
Arsenic	<b>✓</b>	Cis-1,2-Dichloroethene	<b>✓</b> □
Dichloromethane	<b>✓</b>	Mercury	
Tetrachloroethene	<b>✓</b>	Trichloroethene	
Vinyl chloride	<b>✓</b>		

SITE NAME: Dougherty Co. - Fleming Rd. MSW Landfill

LOCATION: 3600 Fleming Road

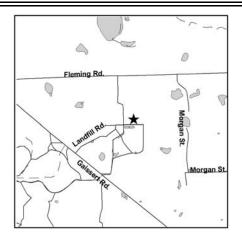
Albany, Dougherty County, GA 31705

Latitude 31 ° 31 ' 58 " N Longitude 84 ° 01 ' 42 " W

ACREAGE PARCEL NUMBER DATE LISTED 534.94 00120/00001/03A 3/27/1997

### LAST KNOWN PROPERTY OWNER:

Dougherty County Board of Commissioners 222 Pine Ave, Suite 540 Albany, GA 31701



## STATUS OF CLEANUP ACTIVITIES:

Cleanup activities are being conducted for source materials and groundwater.

CLEANUP PRIORITY: The Director has designated this site as a Class IV

## GA EPD DIRECTOR'S DETERMINATION REGARDING CORRECTIVE ACTION:

The Director has determined that this site requires corrective action.

## REGULATED SUBSTANCES RELEASED, AND THREATS TO HUMAN HEALTH AND ENVIRONMENT POSED BY THE RELEASE:

This site has a known release of Vinyl chloride in groundwater at levels exceeding the reportable quantity. No human exposure via drinking water is suspected from this release. The nearest drinking water well is less than 0.5 miles from the area affected by the release.

Substance Name	GW Soil	Substance Name	GW Soil
1,1,1-Trichloroethane	<b>✓</b> □	1,1-Dichloroethane	<b>~</b>
1,1-Dichloroethene	<b>✓</b> □	Barium	<b>✓</b> □
Benzene		Chloroethane	
Chromium		Cis-1,2-Dichloroethene	
Nickel		Toluene	
Vinyl chloride		Xylenes	
Zinc			
<u> </u>			

SITE NAME: Spalding County - Yamacraw Road MSWL

LOCATION: Yamacraw Road

Griffin, Spalding County, GA 30223

Latitude 33 ° 15 ' 27 " N Longitude 84 ° 09 ' 34 " W

ACREAGE PARCEL NUMBER

214 01019

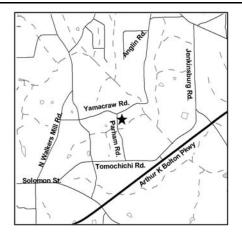
DATE LISTED

3/27/1997

### LAST KNOWN PROPERTY OWNER:

Grace C. Lewis 66 Tomochichi Road Griffin, GA 30223

97.93



## STATUS OF CLEANUP ACTIVITIES:

Cleanup activities are being conducted for source materials and groundwater.

CLEANUP PRIORITY: The Director has designated this site as a Class IV

### GA EPD DIRECTOR'S DETERMINATION REGARDING CORRECTIVE ACTION:

The Director has determined that this site requires corrective action.

## REGULATED SUBSTANCES RELEASED, AND THREATS TO HUMAN HEALTH AND ENVIRONMENT POSED BY THE RELEASE:

This site has a known release of Lead in groundwater at levels exceeding the reportable quantity. No human exposure via drinking water is suspected from this release. The nearest drinking water well is less than 0.5 miles from the area affected by the release.

Substance Name	GW Soil	Substance Name	GW Soil
1,1-Dichloroethane	<b>✓</b> □	Barium	<b>✓</b> □
Chlorobenzene		Chloroethane	lacksquare
Cis-1,2-Dichloroethene		Dichloromethane	
Lead		p-Dichlorobenzene	<b>✓</b> □
Thallium		Trichloroethene	
Zinc			
			·

SITE NAME: Griffin - Shoal Creek Road Landfill

LOCATION: Shoal Creek Road

Griffin, Spalding County, GA 30223

Latitude 33 ° 15 ' 10 " N Longitude 84 ° 22 ' 33 " W

ACREAGE PARCEL NUMBER

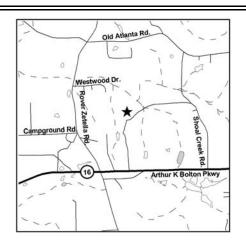
**DATE LISTED** 3/27/1997

 430.2
 268 01010
 3/27/1997

 64.41
 269 01001
 3/27/1997

## LAST KNOWN PROPERTY OWNER:

City of Griffin P. O. Box T Griffin, GA 30224



### STATUS OF CLEANUP ACTIVITIES:

Cleanup activities are being conducted for source materials and groundwater.

CLEANUP PRIORITY: The Director has designated this site as a Class IV

## GA EPD DIRECTOR'S DETERMINATION REGARDING CORRECTIVE ACTION:

The Director has determined that this site requires corrective action.

## REGULATED SUBSTANCES RELEASED, AND THREATS TO HUMAN HEALTH AND ENVIRONMENT POSED BY THE RELEASE:

This site has a known release of Vinyl chloride in groundwater at levels exceeding the reportable quantity. No human exposure via drinking water is suspected from this release. The nearest drinking water well is less than 0.5 miles from the area affected by the release.

GW Soil	Substance Name	GW Soil
<b>✓</b>	Barium	<b>✓</b> □
<b>✓</b>	Cis-1,2-Dichloroethene	<b>✓</b> □
	Tetrachloroethene	<b>✓</b> □
	Trichloroethene	<b>✓</b> □
<b>✓</b>		
		Barium Cis-1,2-Dichloroethene Tetrachloroethene Trichloroethene

SITE NAME: Burke County Landfill ROCATION: 804 Landfill Road

Waynesboro, Burke County, GA 30830

Latitude 33 ° 04 ' 48 " N Longitude 81 ° 57 ' 55 " W

ACREAGE PARCEL NUMBER

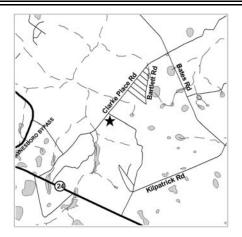
DATE LISTED

52.09 082 043 3/27/1997

### LAST KNOWN PROPERTY OWNER:

Burke County P.O. Box 89

Waynesboro, GA 30830



## STATUS OF CLEANUP ACTIVITIES:

Cleanup activities are being conducted for source materials and groundwater.

CLEANUP PRIORITY: The Director has designated this site as a Class IV

## GA EPD DIRECTOR'S DETERMINATION REGARDING CORRECTIVE ACTION:

The Director has determined that this site requires corrective action.

## REGULATED SUBSTANCES RELEASED, AND THREATS TO HUMAN HEALTH AND ENVIRONMENT POSED BY THE RELEASE:

This site has a known release of Dichloromethane in groundwater at levels exceeding the reportable quantity. This release has resulted in known human exposure greater than or equal to the MCL for Dichloromethane.

GW Soil	Substance Name	GW Soil
<b>✓</b>	Barium	
	Chlorobenzene	
<b>✓</b>	Cobalt {reference only, not regulated substance}	
<b>✓</b>	Dichloromethane	
<b>✓</b>	Tetrachloroethene	
<b>✓</b>	Vinyl chloride	
<b>✓</b>		
		Chlorobenzene Cobalt {reference only, not regulated substance} Dichloromethane Tetrachloroethene Vinyl chloride

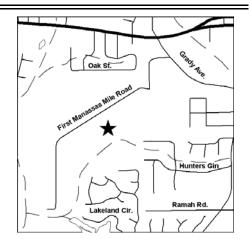
SITE NAME: Fayette County - 1st Manassas Mile Road MSWLF

LOCATION: 1st Manassas Mile Road

Fayetteville, Fayette County, GA 30214

Latitude 33 ° 26 ' 18 " N Longitude 84 ° 28 ' 36 " W

PARCEL NUMBER	DATE LISTED
0516 005	3/27/1997
0522 020	3/27/1997
0523 080A	3/27/1997
0522 017	3/27/1997
0522 049	3/27/1997
	0516 005 0522 020 0523 080A 0522 017



## LAST KNOWN PROPERTY OWNER:

**Fayette County** 

140 Stonewall Avenue West, Ste 100

Fayetteville, GA 30214

Glass Missouri c/o Charles Jones

101 Morning Creek Lane

Fayetteville, GA 30214

#### STATUS OF CLEANUP ACTIVITIES:

Cleanup activities are being conducted for source materials and groundwater.

CLEANUP PRIORITY: The Director has designated this site as a Class IV

## GA EPD DIRECTOR'S DETERMINATION REGARDING CORRECTIVE ACTION:

The Director has determined that this site requires corrective action.

## REGULATED SUBSTANCES RELEASED, AND THREATS TO HUMAN HEALTH AND ENVIRONMENT POSED BY THE RELEASE:

This site has a known release of Vinyl chloride in groundwater at levels exceeding the reportable quantity. No human exposure via drinking water is suspected from this release. The nearest drinking water well is less than 0.5 miles from the area affected by the release.

Substance Name	GW Soil	Substance Name	GW Soil
1,1-Dichloroethane	<b>✓</b>	1,1-Dichloroethene	
1,2-Dichloroethane	<b>✓</b>	Barium	
Benzene	<b>✓</b>	Cadmium	
Chlorobenzene		Chloroethane	<b>✓</b> □
Chloroform		Cis-1,2-Dichloroethene	<b>✓</b> □
Cobalt {reference only, not regulated substance}	<b>✓</b>	Copper	<b>✓</b>
Dichlorodifluoromethane		Dichloromethane	<b>✓</b>
Ethylbenzene	<b>✓</b>	Lead	<b>✓</b>
Nickel		p-Dichlorobenzene	<b>✓</b> □
Tetrachloroethene		Toluene	<b>✓</b>
Trichloroethene		Vinyl chloride	<b>✓</b>
Xylenes	<b>✓</b>	Zinc	<b>✓</b>

SITE NAME: Colquitt Co. - CR 15, Sunset, Phase I MSWLF

1816 Shade Murphy Road LOCATION:

Moultrie, Colquitt County, GA 31768

Latitude 31 ° 05 ' 28 " N Longitude 83 ° 50 ' 43 " W

**ACREAGE** PARCEL NUMBER C032 035

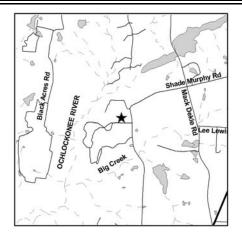
**DATE LISTED** 

3/27/1997

LAST KNOWN PROPERTY OWNER:

Colquitt County Post Office Box 517 Moultrie, GA 31776

148.28



## STATUS OF CLEANUP ACTIVITIES:

Cleanup activities are being conducted for source materials and groundwater.

CLEANUP PRIORITY: The Director has designated this site as a Class IV

### GA EPD DIRECTOR'S DETERMINATION REGARDING CORRECTIVE ACTION:

The Director has determined that this site requires corrective action.

## REGULATED SUBSTANCES RELEASED. AND THREATS TO HUMAN HEALTH AND ENVIRONMENT POSED BY THE RELEASE:

This site has a known release of Vinyl chloride in groundwater at levels exceeding the reportable quantity. No human exposure via drinking water is suspected from this release. The nearest drinking water well is less than 0.5 miles from the area affected by the release.

Substance Name	GW Soil	Substance Name	GW Soil
1,1-Dichloroethane	<b>✓</b>	1,1-Dichloroethene	
Barium	<b>✓</b>	Benzene	
Beryllium	<b>✓</b>	bis(2-Ethylhexyl) phthalate	
Chlorobenzene	<b>✓</b>	Cis-1,2-Dichloroethene	
Cyanides (soluble salts and complexes) n.o.s.	<b>✓</b>	Dibromochloropropane	
Ethylene dibromide	<b>✓</b>	Naphthalene	
p-Cresol	<b>✓</b>	Vinyl chloride	
Xylenes	<b>✓</b>		

SITE NAME: Lowndes County-State Road 31 MSWL

LOCATION: State Road 31

Clyattville, Lowndes County, GA 31601

Latitude 30 ° 40 ' 35 " N Longitude 83 ° 19 ' 21 " W

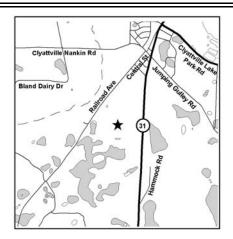
ACREAGE PARCEL NUMBER

3/27/1997 3/27/1997

32.02 0098 003 154.01 0098 004

## LAST KNOWN PROPERTY OWNER:

Lowndes County Board of Commissioners 325 West Savannah Ave. Valdosta, GA 31603



### STATUS OF CLEANUP ACTIVITIES:

Cleanup activities are being conducted for source materials and groundwater.

CLEANUP PRIORITY: The Director has designated this site as a Class IV

## GA EPD DIRECTOR'S DETERMINATION REGARDING CORRECTIVE ACTION:

The Director has determined that this site requires corrective action.

## REGULATED SUBSTANCES RELEASED, AND THREATS TO HUMAN HEALTH AND ENVIRONMENT POSED BY THE RELEASE:

This site has a known release of Mercury in groundwater at levels exceeding the reportable quantity. No human exposure via drinking water is suspected from this release. The nearest drinking water well is less than 0.5 miles from the area affected by the release.

Substance Name	GW Soil	Substance Name	GW Soil
1,1-Dichloroethane	ightharpoons	Arsenic	<b>✓</b> □
Barium	<b>~</b>	Benzene	<b>✓</b> □
Beryllium	<b>~</b>	Cis-1,2-Dichloroethene	<b>✓</b> □
Dichloromethane	<b>~</b>	Lead	<b>✓</b> □
Mercury	<b>~</b>	p-Dichlorobenzene	<b>✓</b> □
Tetrachloroethene	<b>~</b>	Trichloroethene	<b>✓</b> □
Vinyl chloride			

SITE NAME: Chattooga County - Penn Bridge Rd Ph 1 (SL)

LOCATION: Penn Bridge Road

Summerville, Chattooga County, GA 30747

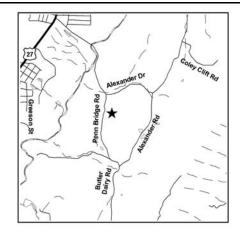
Latitude 34 ° 30 ' 21 " N Longitude 85 ° 17 ' 47 " W

 ACREAGE
 PARCEL NUMBER
 DATE LISTED

 3.4
 00058 - 00000 - 013 - 00A
 3/27/1997

 66
 00057 - 00000 - 040 - 000
 3/27/1997

 2.7
 00057 - 00000 - 039 - 00A
 3/27/1997



## LAST KNOWN PROPERTY OWNER:

Chattooga County Post Office Box 211 Summerville, GA 30747

City of Summerville

176 Cox St

Summerville, Georgia 30747-0211

Summerville, GA 30747

## STATUS OF CLEANUP ACTIVITIES:

Cleanup activities are being conducted for source materials and groundwater.

CLEANUP PRIORITY: The Director has designated this site as a Class IV

### GA EPD DIRECTOR'S DETERMINATION REGARDING CORRECTIVE ACTION:

The Director has determined that this site requires corrective action.

## REGULATED SUBSTANCES RELEASED, AND THREATS TO HUMAN HEALTH AND ENVIRONMENT POSED BY THE RELEASE:

This site has a known release of Nickel in groundwater at levels exceeding the reportable quantity. No human exposure via drinking water is suspected from this release. The nearest drinking water well is less than 0.5 miles from the area affected by the release.

ibstance Name GW	Soil
Intimony	
Barium 🗸	
eta-Benzenehexachloride	
Cis-1,2-Dichloroethene ✓	
Ethylbenzene	
Mercury ✓	
lickel 🗸	
etrachloroethene 🗸	
richloroethene 🗸	
'inyl chloride ✓	

SITE NAME: Washington County Landfill-Kaolin Road, Site #2

**LOCATION:** Kaolin Road

Sandersville, Washington County, GA 31082

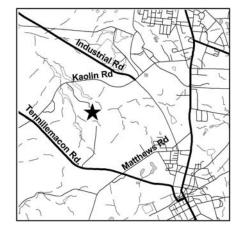
Latitude 32 ° 57 ' 21 " N Longitude 82 ° 50 ' 07 " W

 ACREAGE
 PARCEL NUMBER
 DATE LISTED

 2.87
 078 014
 3/27/1997

 24.76
 078 013
 3/27/1997

 82.12
 078 012
 3/27/1997



## LAST KNOWN PROPERTY OWNER:

Washington County P. O. Box 271 Sandersville, GA 31082

## STATUS OF CLEANUP ACTIVITIES:

Cleanup activities are being conducted for source materials and groundwater.

CLEANUP PRIORITY: The Director has designated this site as a Class IV

### GA EPD DIRECTOR'S DETERMINATION REGARDING CORRECTIVE ACTION:

The Director has determined that this site requires corrective action.

## REGULATED SUBSTANCES RELEASED, AND THREATS TO HUMAN HEALTH AND ENVIRONMENT POSED BY THE RELEASE:

This site has a known release of Vinyl chloride in groundwater at levels exceeding the reportable quantity. No human exposure via drinking water is suspected from this release. The nearest drinking water well is less than 0.5 miles from the area affected by the release.

Substance Name	GW Soil	Substance Name	GW Soil
1,1-Dichloroethane	<b>V</b>	1,2-Dichloroethane	
Barium		Benzene	
Beryllium		Cadmium	
Chlorobenzene		Chloroethane	
Cis-1,2-Dichloroethene		Dichloromethane	
Dichloromethane		m-Cresol	
Mercury		Nickel	
p-Cresol		Tetrachloroethene	
Trichloroethene		Vinyl chloride	
Xylenes		Zinc	

SITE NAME: Barnesville-Goggins Road MSWL

LOCATION: 157 Crawford Road

Barnesville, Lamar County, GA 30204

Latitude 33 ° 03 ' 57 " N Longitude 84 ° 08 ' 16 " W

ACREAGE PARCEL NUMBER

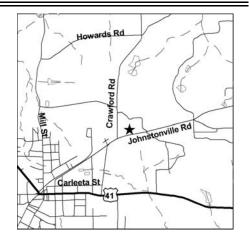
DATE LISTED

65.55 047 012

3/27/1997

### LAST KNOWN PROPERTY OWNER:

City of Barnesville 109 Forsyth Street Barnesville, GA 30204



## STATUS OF CLEANUP ACTIVITIES:

Cleanup activities are being conducted for source materials and groundwater.

CLEANUP PRIORITY: The Director has designated this site as a Class IV

## GA EPD DIRECTOR'S DETERMINATION REGARDING CORRECTIVE ACTION:

The Director has determined that this site requires corrective action.

## REGULATED SUBSTANCES RELEASED, AND THREATS TO HUMAN HEALTH AND ENVIRONMENT POSED BY THE RELEASE:

This site has a known release of Vinyl chloride in groundwater at levels exceeding the reportable quantity. No human exposure via drinking water is suspected from this release. The nearest drinking water well is less than 0.5 miles from the area affected by the release.

Substance Name	GW Soil	Substance Name	GW Soil
1,1-Dichloroethane	<b>✓</b>	Benzene	
Chlorobenzene	<b>✓</b>	Chloroethane	
Chloroform		Cis-1,2-Dichloroethene	<b>✓</b> □
Cobalt {reference only, not regulated substance}	<b>✓</b>	Mercury	<b>✓</b> □
p-Dichlorobenzene	<b>✓</b>	Tetrachloroethene	<b>✓</b> □
Toluene		Trichloroethene	<b>✓</b> □
Vinyl chloride	<b>✓</b>		

SITE NAME: Houser's Mill Road MSWLF

LOCATION: Clint Howard Road

Fort Valley, Peach County, GA 31030

Latitude 32 ° 34 ' 18 " N Longitude 83 ° 45 ' 38 " W

ACREAGE PARCEL NUMBER

49.1

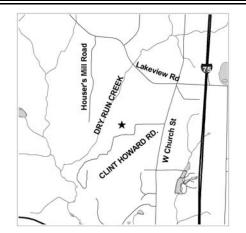
DATE LISTED

3/27/1997



051C 010

Peach Co. Board of Comissioners 205 W. Church St. Suite 204; P.O Box 468 Fort Valley, GA 31030-0468



## STATUS OF CLEANUP ACTIVITIES:

Cleanup activities are being conducted for source materials and groundwater.

CLEANUP PRIORITY: The Director has designated this site as a Class IV

## GA EPD DIRECTOR'S DETERMINATION REGARDING CORRECTIVE ACTION:

The Director has determined that this site requires corrective action.

# REGULATED SUBSTANCES RELEASED, AND THREATS TO HUMAN HEALTH AND ENVIRONMENT POSED BY THE RELEASE:

This site has a known release of Vinyl chloride in groundwater at levels exceeding the reportable quantity. This release has resulted in known human exposure greater than or equal to the MCL for Vinyl chloride.

Substance Name	GW Soil	Substance Name	GW Soil
1,1-Dichloroethane	<b>✓</b>	Acetone	
Antimony		Arsenic	
Barium	<b>✓</b>	Benzene	
Beryllium	<b>✓</b>	beta-Benzenehexachloride	
bis(2-Ethylhexyl) phthalate	<b>✓</b>	Chlorobenzene	
Chromium	$\checkmark$	Cis-1,2-Dichloroethene	
Copper	<b>✓</b>	Dichloromethane	
Endosulfan (mixed isomers)	<b>✓</b>	Lead	
Lindane	<b>✓</b>	Nickel	
p-Dichlorobenzene		Tetrachloroethene	
Trichloroethene	<b>✓</b>	Vinyl chloride	
Xylenes	<b>✓</b>	Zinc	

SITE NAME: Habersham County Pea Ridge Road Landfill

**LOCATION:** Frank Arrowood Rd.

Cornelia, Habersham County, GA 30531

Latitude 34 ° 31 ' 33 " N Longitude 83 ° 35 ' 18 " W

ACREAGE PARCEL NUMBER

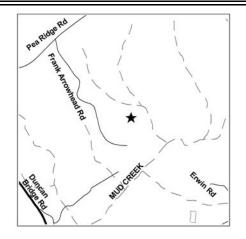
**DATE LISTED** 3/27/1997

1.47 044 044A 58.3 044 044

3/27/1997 3/27/1997

## LAST KNOWN PROPERTY OWNER:

Habersham County 555 Monroe Street, Unit 20 Clarkesville, GA 30523



## STATUS OF CLEANUP ACTIVITIES:

Cleanup activities are being conducted for source materials and groundwater.

CLEANUP PRIORITY: The Director has designated this site as a Class IV

## GA EPD DIRECTOR'S DETERMINATION REGARDING CORRECTIVE ACTION:

The Director has determined that this site requires corrective action.

# REGULATED SUBSTANCES RELEASED, AND THREATS TO HUMAN HEALTH AND ENVIRONMENT POSED BY THE RELEASE:

This site has a known release of Vinyl chloride in groundwater at levels exceeding the reportable quantity. No human exposure via drinking water is suspected from this release. The nearest drinking water well is between 0.5 and 1 miles from the area affected by the release.

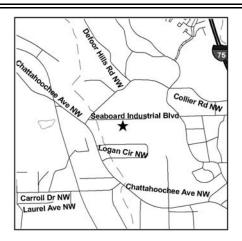
Substance Name	GW Soil	Substance Name	GW Soil
1,1,2-Trichloroethane	<b>✓</b> □	1,1-Dichloroethane	
1,1-Dichloroethene		1,2-Dichloroethane	
Acetone		Arsenic	
Barium		Benzene	
Chloroethane		Chloroform	
Cis-1,2-Dichloroethene		Cobalt {reference only, not regulated substance}	
Dichloromethane		Ethylbenzene	
Methyl ethyl ketone		Nickel	
Tetrachloroethene		Thallium	
Toluene		Trichloroethene	
Vinyl chloride		Xylenes	

1 -4:4...-la 20 0 40 1 20 11 NI

SITE NAME: Seaboard Industrial Blvd. Site Seaboard Industrial Blvd. LOCATION:

Atlanta, Fulton County, GA 30318

	Latitude 33°48′30 N	Longitude 84 25 54 W
ACREAGE	PARCEL NUMBER	DATE LISTED
3.35	17-0193-LL-036-6	3/14/1997
7.64	17-0193-LL-029-1	3/14/1997
3.8333	17-0193-LL-089-5	3/14/1997
5.07	17-019-LL-062-2	3/14/1997
1.7146	17-0193-LL-061-4	3/14/1997
1.7149	17-0193-LL-060-6	3/14/1997
3.4	17-0193-LL-049-9	3/14/1997



Site Number

## LAST KNOWN PROPERTY OWNER:

Selig Seabord LLC 1100 Spring Street Suite 550 Atlanta, GA 30309-2848 Acuity Specialty Products Inc 1310 Seaboard Industrial Blvd. Atlanta, GA 30318

## STATUS OF CLEANUP ACTIVITIES:

Cleanup activities are being conducted for source materials, soil, and groundwater.

CLEANUP PRIORITY: The Director has designated this site as a Class II

## GA EPD DIRECTOR'S DETERMINATION REGARDING CORRECTIVE ACTION:

Pending

## REGULATED SUBSTANCES RELEASED, AND THREATS TO HUMAN HEALTH AND ENVIRONMENT POSED BY THE RELEASE:

Langituda 04 O DE LEA II W

The Director has determined that a release of regulated substances from groundwater to a water of the state has resulted in an exceedance of state water quality standards.

Substance Name	GW	Soil	Substance Name	GW So	il
1,1,1-Trichloroethane	<b>✓</b>	<b>✓</b>	1,1,2-Trichloroethane	<b>V V</b>	]
1,1-Dichloroethane	✓	✓	1,1-Dichloroethene	<b>✓ ✓</b>	]
1,2-Dichlorobenzene	✓	<b>✓</b>	1,2-Dichloroethane	<b>✓</b>	]
1,2-Dichloropropane	✓	<b>✓</b>	2,4-Dimethylphenol	<b>~</b>	]
Acetone	<b>✓</b>	<b>✓</b>	Acrolein	<b>✓</b> □	]
Barium	✓		Benzene	<b>✓</b> □	]
bis(2-Ethylhexyl) phthalate		<b>✓</b>	Butyl benzyl phthalate		]
Cadmium	✓		Chlorobenzene	<b>✓ ✓</b>	]
Chloroethane	✓	<b>✓</b>	Chloroform	<b>V</b>	]
Chromium		<b>✓</b>	Cumene	<b>✓ ✓</b>	]
DDD	✓	<b>✓</b>	DDE	<b>✓ ✓</b>	]
DDT	<b>✓</b>	<b>✓</b>	Dichloromethane	<b>✓ ✓</b>	]
Ethylbenzene	✓	<b>✓</b>	Heptachlor	<b>~</b>	]
Lead	✓		m-Dichlorobenzene	<b>V</b>	]
Methanol	✓	<b>✓</b>	Methyl chloride	<b>✓ ✓</b>	]
Methyl ethyl ketone	✓	<b>✓</b>	Naphthalene	<b>✓ ✓</b>	]
p-Cresol	<b>✓</b>		p-Dichlorobenzene	<b>V V</b>	1

## GEORGIA ENVIRONMENTAL PROTECTION DIVISION HAZARDOUS SITE INVENTORY

<b>✓</b>

Site Number

10459

Phenol **~** Styrene **Y** Toluene Tetrachloroethene ✓✓✓ trans-1,2-Dichloroethene Trichloroethene Vinyl chloride **~ ~** Xylenes

SITE NAME: Ware County-US 82, Waresboro MSWL

LOCATION: 4497 Lovett Road

Waresboro, Ware County, GA 31503

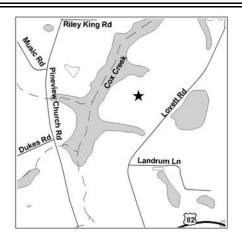
Latitude 31 ° 16 ' 16 " N Longitude 82 ° 28 ' 11 " W

 ACREAGE
 PARCEL NUMBER
 DATE LISTED

 112.89
 038 026A
 3/27/1997

LAST KNOWN PROPERTY OWNER:

Ware County Post Office Box 1069 Waycross, GA 31502



## STATUS OF CLEANUP ACTIVITIES:

Cleanup activities are being conducted for source materials and groundwater.

CLEANUP PRIORITY: The Director has designated this site as a Class IV

## GA EPD DIRECTOR'S DETERMINATION REGARDING CORRECTIVE ACTION:

The Director has determined that this site requires corrective action.

# REGULATED SUBSTANCES RELEASED, AND THREATS TO HUMAN HEALTH AND ENVIRONMENT POSED BY THE RELEASE:

This site has a known release of Vinyl chloride in groundwater at levels exceeding the reportable quantity. No human exposure via drinking water is suspected from this release. The nearest drinking water well is less than 0.5 miles from the area affected by the release.

Substance Name	GW Soil	Substance Name	GW Soil
Arsenic	<b>✓</b>	Benzene	
Beryllium	<b>✓</b>	Cadmium	
Cis-1,2-Dichloroethene	<b>✓</b>	Tetrachloroethene	
Toluene	<b>✓</b>	Vinyl chloride	<b>~</b>

SITE NAME: Stephens County SR 145, Phases 2 & 3 MSWL 106 Landfill Circle (off SR 145/Liberty Hill Rd) LOCATION:

Toccoa, Stephens County, GA 30577

Latitude  $34^{\circ}32'25"N$ 

Longitude 83 ° 18 ' 33 " W

**ACREAGE** PARCEL NUMBER 032D 033

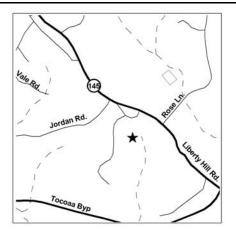
57.5

**DATE LISTED** 

3/27/1997



Stephens County Board of Commissioners, PO Box 386 Toccoa, GA 30577



## STATUS OF CLEANUP ACTIVITIES:

Cleanup activities are being conducted for source materials and groundwater.

CLEANUP PRIORITY: The Director has designated this site as a Class IV

## GA EPD DIRECTOR'S DETERMINATION REGARDING CORRECTIVE ACTION:

The Director has determined that this site requires corrective action.

## REGULATED SUBSTANCES RELEASED, AND THREATS TO HUMAN HEALTH AND ENVIRONMENT POSED BY THE RELEASE:

This site has a known release of Vinyl chloride in groundwater at levels exceeding the reportable quantity. No human exposure via drinking water is suspected from this release. The nearest drinking water well is less than 0.5 miles from the area affected by the release.

Substance Name	GW Soil	Substance Name	GW Soil
1,1,1-Trichloroethane	<b>✓</b> □	1,1-Dichloroethane	
1,1-Dichloroethene		Acetone	
Barium		Carbon disulfide	
Chloroethane		Chloroform	
Chromium		Cis-1,2-Dichloroethene	
Dichlorodifluoromethane		Dichloromethane	
Lead		Nickel	
p-Dichlorobenzene		Silver	
Tetrachloroethene		Trichloroethene	
Trichlorofluoromethane		Vinyl chloride	
Xylenes		Zinc	

SITE NAME: Wilkes County-CR 40 MSWL

LOCATION: 150 Landfill Road

Washington, Wilkes County, GA 30673

Latitude 33 ° 41 ' 43 " N Longitude 82 ° 44 ' 16 " W

ACREAGE PARCEL NUMBER

DATE LISTED

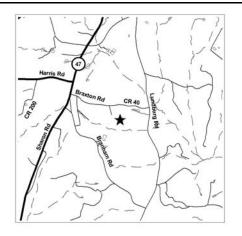
077 003 3/27/1997

LAST KNOWN PROPERTY OWNER:

Wilkes County

128.4

23 E. Court Street, Room 222 Washington, GA 30673



## STATUS OF CLEANUP ACTIVITIES:

Cleanup activities are being conducted for source materials and groundwater.

CLEANUP PRIORITY: The Director has designated this site as a Class IV

## GA EPD DIRECTOR'S DETERMINATION REGARDING CORRECTIVE ACTION:

The Director has determined that this site requires corrective action.

# REGULATED SUBSTANCES RELEASED, AND THREATS TO HUMAN HEALTH AND ENVIRONMENT POSED BY THE RELEASE:

This site has a known release of Vinyl chloride in groundwater at levels exceeding the reportable quantity. No human exposure via drinking water is suspected from this release. The nearest drinking water well is less than 0.5 miles from the area affected by the release.

Substance Name	GW Soil	Substance Name	GW Soil
1,1-Dichloroethane	<b>✓</b>	Barium	<b>✓</b> □
Benzene	<b>~</b>	Chlorobenzene	<b>✓</b> □
Chloroethane	<b>~</b>	Cis-1,2-Dichloroethene	
Copper	<b>~</b>	Dichloromethane	
Lead	<b>~</b>	Nickel	
p-Dichlorobenzene	<b>~</b>	Vinyl chloride	
Zinc	<b>✓</b> □		

SITE NAME: Vopak Terminal Savannah

**LOCATION:** Georgia Port Auth Gate No. 2, Turner & Hart St.

280 Brampton Road

Garden City, Chatham County, GA 31418

Latitude 32 ° 07 ' 00 " N Longitude 81 ° 08 ' 00 " W

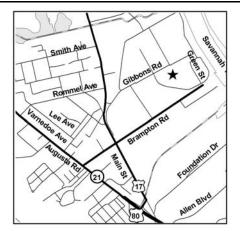
ACREAGE PARCEL NUMBER

DATE LISTED

23.24 1-0618-01-003L 4/22/1997

## LAST KNOWN PROPERTY OWNER:

Southland Oil Co. c/o Vopak Terminals North America Inc. 25759 Independence Blvd., P.O. Box 897 Deer Park, TX 77536-0897



## STATUS OF CLEANUP ACTIVITIES:

Hazardous Site Response Act cleanup levels have been met for source materials and soil. Cleanup activities are being conducted for groundwater.

CLEANUP PRIORITY: The Director has designated this site as a Class V

## GA EPD DIRECTOR'S DETERMINATION REGARDING CORRECTIVE ACTION:

The Director has determined that this site requires corrective action.

# REGULATED SUBSTANCES RELEASED, AND THREATS TO HUMAN HEALTH AND ENVIRONMENT POSED BY THE RELEASE:

This site has a known release of Tetrachloroethene in groundwater at levels exceeding the reportable quantity. No human exposure via drinking water is suspected from this release. The nearest drinking water well is less than 0.5 miles from the area affected by the release.

Substance Name	GW Soil	Substance Name	GW Soil
Benzene	<b>~</b>	Cis-1,2-Dichloroethene	✓ 🗆
Dibromochloromethane	<b>~</b>	Ethylbenzene	<b>✓</b> □
Lead		Tetrachloroethene	
Toluene		Trichloroethene	
Vinyl chloride	<b>✓</b>	Xylenes	
			_

SITE NAME: Baychem, Inc.

LOCATION: 3200 Moon Station Road

Kennesaw, Cobb County, GA 30144

Latitude 34 ° 02 ' 25 " N Longitude 84 ° 36 ' 51 " W

ACREAGE PARCEL NUMBER

DATE LISTED

6/13/1997

LAST KNOWN PROPERTY OWNER:

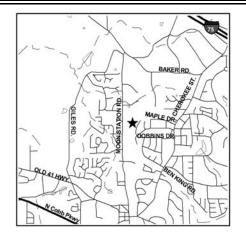
Foley Cotenancy c/o Brenntag-Midsouth, Inc

20-0100-0-006-0

PO Box 20

4.97

Henderson, Ky 42419



EPD received notification of a release to the following property(s), and determined on the indicated date that the property should be sublisted as part of this site.

PARCEL NAME	ACREAGE	PARCEL NUMBER	DATE LISTED
Budget Sales, Inc.	5.562	20-0091-0-050-0	6/13/1997
Budget Sales, Inc.	4.255	20-0100-0-310-0	6/13/1997
White Oak Landscaping	1.95	20-0091-0-004-0	9/2/2005

## STATUS OF CLEANUP ACTIVITIES:

Hazardous Site Response Act cleanup levels have been met for source materials and soil. Cleanup activities are being conducted for groundwater.

CLEANUP PRIORITY: The Director has designated this site as a Class V

## GA EPD DIRECTOR'S DETERMINATION REGARDING CORRECTIVE ACTION:

The Director has determined that this site requires corrective action.

# REGULATED SUBSTANCES RELEASED, AND THREATS TO HUMAN HEALTH AND ENVIRONMENT POSED BY THE RELEASE:

This site has a known release of Tetrachloroethene in groundwater at levels exceeding the reportable quantity. No human exposure via drinking water is suspected from this release. The nearest drinking water well is less than 0.5 miles from the area affected by the release.

Substance Name	GW Soil	Substance Name	GW Soil
1,1,1-Trichloroethane	<b>✓</b>	1,1,2-Trichloroethane	<b>V</b>
1,1-Dichloroethane		1,1-Dichloroethene	<b>✓</b> □
1,2-Dichloroethane		1,4-Dioxane	<b>✓</b>
Acetone	<b>✓</b>	Benzene	
Carbon disulfide		Chloroform	<b>✓</b> □
Cis-1,2-Dichloroethene		Cyclohexane	
Dichloromethane		Ethylbenzene	<b>✓</b> □
Methyl chloride	<b>✓</b>	Methyl ethyl ketone	<b>~</b>
Methyl isobutyl ketone		Naphthalene	<b>✓</b>
Tetrachloroethene		Tetrahydrofuran	<b>✓</b> □
Toluene		Trichloroethene	<b>✓</b> □
Trichlorofluoromethane		Vinyl chloride	<b>✓</b> □
Xylenes	<b>✓</b>		

SITE NAME: Bleckley County Municipal Landfill

State Route 26 LOCATION:

Cochran, Bleckley County, GA 31014

Latitude  $32^{\circ}25'17"N$ Longitude 83 ° 18 ' 34 " W

**ACREAGE** PARCEL NUMBER

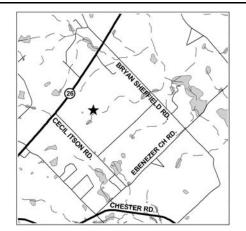
69.67

**DATE LISTED** 

4/28/1997

B51 129 LAST KNOWN PROPERTY OWNER:

> **Bleckley County** 112 N. Second Street, PO Box 272 Cochran, GA 31014



## STATUS OF CLEANUP ACTIVITIES:

Cleanup activities are being conducted for source materials and groundwater.

CLEANUP PRIORITY: The Director has designated this site as a Class IV

## GA EPD DIRECTOR'S DETERMINATION REGARDING CORRECTIVE ACTION:

The Director has determined that this site requires corrective action.

## REGULATED SUBSTANCES RELEASED, AND THREATS TO HUMAN HEALTH AND ENVIRONMENT POSED BY THE RELEASE:

This site has a known release of Vinyl chloride in groundwater at levels exceeding the reportable quantity. No human exposure via drinking water is suspected from this release. The nearest drinking water well is less than 0.5 miles from the area affected by the release.

Substance Name	GW Soil	Substance Name	GW Soil
1,2-Dichloropropane	<b>✓</b> □	Barium	<b>✓</b> □
Benzene	<b>✓</b> □	Chlorobenzene	<b>✓</b> □
Chloroethane	<b>~</b>	Cis-1,2-Dichloroethene	
Dichlorobenzene, N.O.S.		Lead	
Naphthalene		p-Dichlorobenzene	<b>✓</b> □
Vinyl chloride		Xylenes	
Zinc			

SITE NAME: Parker Hannifin Corp./Abex NWL Div.

**LOCATION:** 2010 Academy Ave.

Dublin, Laurens County, GA 30121

Latitude 32 ° 30 ' 59 " N Longitude 82 ° 56 ' 40 " W

ACREAGE PARCEL NUMBER

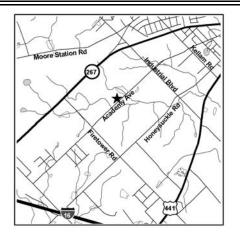
DATE LISTED

22.7 D05F 002

7/25/1997

## LAST KNOWN PROPERTY OWNER:

Parker Hannifin Corporation 6035 Parkland Blvd. Cleveland, OH 44124



## STATUS OF CLEANUP ACTIVITIES:

Hazardous Site Response Act cleanup levels have been met for source materials and soil. Cleanup activities are being conducted for groundwater.

CLEANUP PRIORITY: The Director has designated this site as a Class V

## GA EPD DIRECTOR'S DETERMINATION REGARDING CORRECTIVE ACTION:

The Director has determined that this site requires corrective action.

# REGULATED SUBSTANCES RELEASED, AND THREATS TO HUMAN HEALTH AND ENVIRONMENT POSED BY THE RELEASE:

This site has a known release of 1,1-Dichloroethene in groundwater at levels exceeding the reportable quantity. No human exposure via drinking water is suspected from this release. The nearest drinking water well is between 0.5 and 1 miles from the area affected by the release.

Substance Name	GW Soil	Substance Name	GW Soil
1,1,1-Trichloroethane	<b>✓</b>	1,1-Dichloroethane	
1,1-Dichloroethene	<b>✓</b>	1,2-Dichloroethane	
Tetrachloroethene	<b>✓</b>		

SITE NAME: Bekaert Corporation LOCATION: 301 Darlington Drive, SE

Rome, Floyd County, GA 30161

Latitude 34 ° 13 ' 12 " N Longitude 85 ° 10 ' 13 " W

ACREAGE PARCEL NUMBER

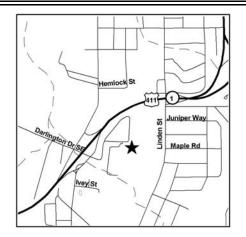
41

**DATE LISTED** 7/25/1997

LAST KNOWN PROPERTY OWNER:

J15X 627

Bekaert Corporation 301 Darlington Drive, SE Rome, GA 30162



## STATUS OF CLEANUP ACTIVITIES:

Cleanup activities are being conducted for source materials, soil, and groundwater.

CLEANUP PRIORITY: The Director has designated this site as a Class V

## GA EPD DIRECTOR'S DETERMINATION REGARDING CORRECTIVE ACTION:

The Director has determined that this site requires corrective action.

# REGULATED SUBSTANCES RELEASED, AND THREATS TO HUMAN HEALTH AND ENVIRONMENT POSED BY THE RELEASE:

This site has a known release of Lead in groundwater at levels exceeding the reportable quantity. No human exposure via drinking water is suspected from this release. The nearest drinking water well is between 1 and 2 miles from the area affected by the release.

Substance Name	GW Soil	Substance Name	GW Soil
Arsenic		Barium	<b>✓ ✓</b>
Cadmium	<b>✓ ✓</b>	Chromium	
Copper	<b>✓ ✓</b>	Lead	<b>✓ ✓</b>
Mercury	<b>✓</b> □	Nickel	<b>✓</b> □
Selenium	<b>✓ ✓</b>	Zinc	

SITE NAME: LaGrange - Municipal Solid Waste Landfill LOCATION: 2233 Greenville Road (Highway 109)

LaGrange, Troup County, GA 30241

Latitude 33 ° 02 ' 51 " N Longitude 84 ° 57 ' 21 " W

ACREAGE PARCEL NUMBER

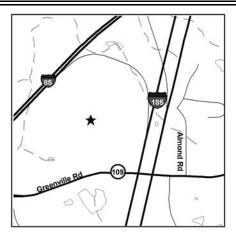
**DATE LISTED** 7/30/1997

LAST KNOWN PROPERTY OWNER:

039-1-000-029

City of LaGrange P. O. Box 430 LaGrange, GA 30241

215.6



## STATUS OF CLEANUP ACTIVITIES:

Cleanup activities are being conducted for source materials and groundwater.

CLEANUP PRIORITY: The Director has designated this site as a Class IV

## GA EPD DIRECTOR'S DETERMINATION REGARDING CORRECTIVE ACTION:

The Director has determined that this site requires corrective action.

# REGULATED SUBSTANCES RELEASED, AND THREATS TO HUMAN HEALTH AND ENVIRONMENT POSED BY THE RELEASE:

This site has a known release of PCBs in groundwater at levels exceeding the reportable quantity. No human exposure via drinking water is suspected from this release. The nearest drinking water well is between 0.5 and 1 miles from the area affected by the release.

GW Soil	Substance Name	GW Soil
<b>✓</b> □	1,1-Dichloroethene	<b>~</b>
	Dichlorodifluoromethane	
<b>✓</b> □	Mercury	
	Tetrachloroethene	
<b>✓</b>	Trichlorofluoromethane	
<b>✓</b> □		
		1,1-Dichloroethene  1,1-Dichloroethene  Dichlorodifluoromethane  Mercury  Tetrachloroethene  Trichlorofluoromethane

SITE NAME: Calhoun - Harris Rd. Phase 4 (L)

788 Harris Beamer Road LOCATION:

Calhoun, Gordon County, GA 30701

Latitude 34 ° 29 ' 30 " N Longitude 84 ° 59 ' 37 " W

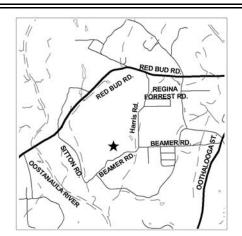
**ACREAGE** PARCEL NUMBER **DATE LISTED** 

7/30/1997

033 065 LAST KNOWN PROPERTY OWNER:

> City of Calhoun Post Office Box 248 Calhoun, GA 30703

85



## STATUS OF CLEANUP ACTIVITIES:

Cleanup activities are being conducted for source materials and groundwater.

CLEANUP PRIORITY: The Director has designated this site as a Class IV

## GA EPD DIRECTOR'S DETERMINATION REGARDING CORRECTIVE ACTION:

The Director has determined that this site requires corrective action.

## REGULATED SUBSTANCES RELEASED, AND THREATS TO HUMAN HEALTH AND ENVIRONMENT POSED BY THE RELEASE:

This site has a known release of Benzene in groundwater at levels exceeding the reportable quantity. No human exposure via drinking water is suspected from this release. The nearest drinking water well is between 0.5 and 1 miles from the area affected by the release.

Substance Name	GW Soil	Substance Name	GW Soil
1,1-Dichloroethane	<b>✓</b> □	Barium	
Benzene		Chloroethane	✓ □
Dichloromethane		Lead	
Mercury		Nickel	<b>✓</b> □
Zinc	<b>✓</b>		

SITE NAME: Ocilla - SR 32 East MSWL State Highway 32 East LOCATION:

Wray, Irwin County, GA 31798

Latitude 31 ° 35 ' 49 " N Longitude 83 ° 08 ' 24 " W

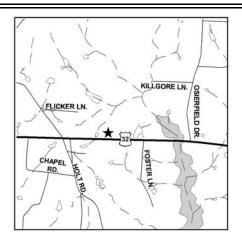
**ACREAGE** PARCEL NUMBER

**DATE LISTED** 0091 0004 7/30/1997



City of Ocilla P. O. Box 626 Ocilla, GA 31774

81



## STATUS OF CLEANUP ACTIVITIES:

Cleanup activities are being conducted for source materials and groundwater.

CLEANUP PRIORITY: The Director has designated this site as a Class IV

## GA EPD DIRECTOR'S DETERMINATION REGARDING CORRECTIVE ACTION:

The Director has determined that this site requires corrective action.

## REGULATED SUBSTANCES RELEASED, AND THREATS TO HUMAN HEALTH AND ENVIRONMENT POSED BY THE RELEASE:

This site has a known release of Tetrachloroethene in groundwater at levels exceeding the reportable quantity. No human exposure via drinking water is suspected from this release. The nearest drinking water well is less than 0.5 miles from the area affected by the release.

Substance Name	GW Soil	Substance Name	GW Soil
1,1-Dichloroethane		Acetone	
Arsenic		Barium	
Benzene		Beryllium	
Chlorobenzene		Chloroethane	
Chromium		Cis-1,2-Dichloroethene	
Dichlorobenzene, N.O.S.		Dichloromethane	
Ethylene dibromide		Lead	
Mercury		Methylene bromide	
Nickel		Tetrachloroethene	
Toluene		trans-1,2-Dichloroethene	
Trichloroethene		Vinyl chloride	
Zinc			

SITE NAME: Heard Co. - Frolona Rd. MSWL

**LOCATION:** Frolona Road

42.22

Franklin, Heard County, GA 30217

Latitude 33 ° 18 ' 05 " N Longitude 85 ° 10 ' 38 " W

ACREAGE PARCEL NUMBER

DATE LISTED

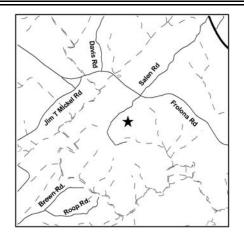
6/24/1997

LAST KNOWN PROPERTY OWNER:

0021 0009

Heard County Solid Waste Management Authority P. O. Box 40

Franklin, GA 30217



## STATUS OF CLEANUP ACTIVITIES:

Cleanup activities are being conducted for source materials and groundwater.

CLEANUP PRIORITY: The Director has designated this site as a Class IV

## GA EPD DIRECTOR'S DETERMINATION REGARDING CORRECTIVE ACTION:

The Director has determined that this site requires corrective action.

# REGULATED SUBSTANCES RELEASED, AND THREATS TO HUMAN HEALTH AND ENVIRONMENT POSED BY THE RELEASE:

This site has a known release of Trichloroethene in groundwater at levels exceeding the reportable quantity. No human exposure via drinking water is suspected from this release. The nearest drinking water well is less than 0.5 miles from the area affected by the release.

Substance Name	GW Soil	Substance Name	GW Soil
1,1,1-Trichloroethane	<b>V</b>	1,1-Dichloroethane	<b>V</b>
Acetone	<b>~</b>	Barium	
Benzene	<b>~</b>	Chloroethane	
Cis-1,2-Dichloroethene		Dichlorodifluoromethane	
Dichloromethane		Lead	
Methyl chloride		Tetrachloroethene	
Trichloroethene	<b>~</b>	Trichloroethene	
Trichlorofluoromethane		Vinyl chloride	
Xylenes		Zinc	

SITE NAME: Greene County - US 278 West MSWL

**LOCATION:** 3720 Old Union Point Rd.

Union Point, Greene County, GA 30669

Latitude 33 ° 36 ' 51 " N Longitude 83 ° 06 ' 08 " W

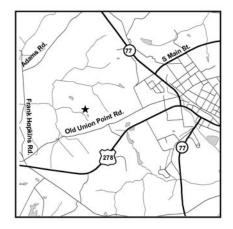
ACREAGE PARCEL NUMBER

DATE LISTED

83.3 1040000 110 7/30/1997

## LAST KNOWN PROPERTY OWNER:

Greene County 1034 Silver Drive Greensboro, GA 30642



## STATUS OF CLEANUP ACTIVITIES:

Cleanup activities are being conducted for source materials and groundwater.

CLEANUP PRIORITY: The Director has designated this site as a Class IV

## GA EPD DIRECTOR'S DETERMINATION REGARDING CORRECTIVE ACTION:

The Director has determined that this site requires corrective action.

# REGULATED SUBSTANCES RELEASED, AND THREATS TO HUMAN HEALTH AND ENVIRONMENT POSED BY THE RELEASE:

This site has a known release of Beryllium in groundwater at levels exceeding the reportable quantity. No human exposure via drinking water is suspected from this release. The nearest drinking water well is less than 0.5 miles from the area affected by the release.

Substance Name	GW Soil	Substance Name	GW Soil
1,1-Dichloroethane		Acetone	<b>✓</b> □
Benzene		Beryllium	<b>✓</b> □
Chloroethane		Cis-1,2-Dichloroethene	<b>✓</b> □
Dichloromethane		Ethylbenzene	<b>✓</b> □
Methyl chloride		Methyl ethyl ketone	<b>✓</b> □
Tetrachloroethene		Vinyl chloride	<b>✓</b> □
Xylenes	<b>~</b>		

SITE NAME: Jackson County - SR 82 North, Phase II MSWL

**LOCATION:** Fowler Drive

Jefferson, Jackson County, GA 30549

Latitude 34 ° 08 ' 42 " N Longitude 83 ° 33 ' 02 " W

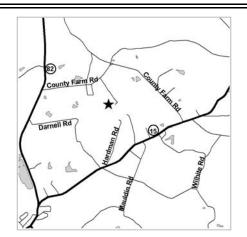
ACREAGE PARCEL NUMBER

DATE LISTED

137.7 051 001G 7/30/1997

## LAST KNOWN PROPERTY OWNER:

Jackson County 67 Athens Street Jefferson, GA 30549



## STATUS OF CLEANUP ACTIVITIES:

Cleanup activities are being conducted for source materials and groundwater.

CLEANUP PRIORITY: The Director has designated this site as a Class IV

## GA EPD DIRECTOR'S DETERMINATION REGARDING CORRECTIVE ACTION:

The Director has determined that this site requires corrective action.

# REGULATED SUBSTANCES RELEASED, AND THREATS TO HUMAN HEALTH AND ENVIRONMENT POSED BY THE RELEASE:

This site has a known release of Carbon Disulfide in groundwater at levels exceeding the reportable quantity. No human exposure via drinking water is suspected from this release. The nearest drinking water well is between 0.5 and 1 miles from the area affected by the release.

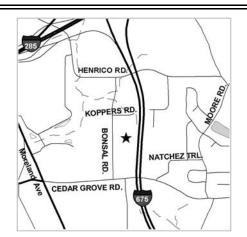
Substance Name	GW Soil	Substance Name	GW Soil
1,1-Dichloroethane	<b>~</b>	1,1-Dichloroethene	<b>~</b>
Acetone	<b>✓</b> □	Arsenic	<b>~</b>
Barium	<b>~</b>	Benzene	
Beryllium	<b>✓</b> □	Cadmium	
Carbon disulfide	<b>✓</b> □	Chloroethane	
Chromium	<b>~</b>	Cis-1,2-Dichloroethene	
Copper	<b>~</b>	Dichloromethane	
Lead	<b>~</b>	m-Cresol	
Mercury	<b>✓</b> □	p-Cresol	
Selenium	<b>✓</b> □	Tetrachloroethene	
Trichloroethene	<b>✓</b> □	Zinc	<b>~</b>

SITE NAME: Hickson Corporation - CCA Production Facility

LOCATION: 1579 Koppers Road

Conley, DeKalb County, GA 30288

	Latitude 33 ° 39 ' 41 " N	Longitude 84 $^{\rm o}$ 19 $^{\rm '}$ 35 $^{\rm "}$ W
ACREAGE	PARCEL NUMBER	DATE LISTED
4.92	15 019 04 041	6/30/1997
4.91	15 019 04 044	6/30/1997
8.18	15 019 06 002	6/30/1997
4.72	15 019 06 001	6/30/1997
4.43	15 019 01 007	6/30/1997
1.8	15 019 01 037	6/30/1997
4.97	15 019 01 031	6/30/1997



## LAST KNOWN PROPERTY OWNER:

Lonza, Inc. 360 Interstate North Parkway, Suite 450 Atlanta, GA 30339

## STATUS OF CLEANUP ACTIVITIES:

Cleanup activities are being conducted for source materials, soil, and groundwater.

CLEANUP PRIORITY: The Director has designated this site as a Class IV

## GA EPD DIRECTOR'S DETERMINATION REGARDING CORRECTIVE ACTION:

The Director has determined that this site requires corrective action.

# REGULATED SUBSTANCES RELEASED, AND THREATS TO HUMAN HEALTH AND ENVIRONMENT POSED BY THE RELEASE:

This site has a known release of Chromium in groundwater at levels exceeding the reportable quantity. No human exposure via drinking water is suspected from this release. The nearest drinking water well is between 1 and 2 miles from the area affected by the release.

Substance Name	GW Soil	Substance Name	GW Soil
Arsenic	<b>V</b>	Chromium	<b>✓</b> □
Copper			

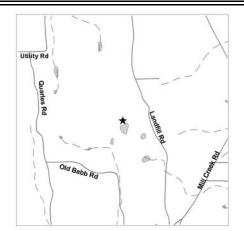
SITE NAME: Rockyface-Westside Municipal Solid Waste Landfill

LOCATION: 2598 Landfill Road

Rockyface, Whitfield County, GA 30740

Latitude	34 °	45 '	00 " N	Longitude	85	° 02 '	49	" W
----------	------	------	--------	-----------	----	--------	----	-----

ACREAGE	PARCEL NUMBER	DATE LISTED
6.11	27-269-14-000	7/30/1997
0.67	27-269-12-000	7/30/1997
7.78	27-235-02-000	7/30/1997
45.24	12-267-10-000	7/30/1997
63	12-267-03-000	7/30/1997



## LAST KNOWN PROPERTY OWNER:

Dalton-Whitfield Regional Solid Waste Mgt Authority 4189 Old Dixie Hwy Dalton, GA 30721

#### STATUS OF CLEANUP ACTIVITIES:

Cleanup activities are being conducted for source materials and groundwater.

CLEANUP PRIORITY: The Director has designated this site as a Class IV

## GA EPD DIRECTOR'S DETERMINATION REGARDING CORRECTIVE ACTION:

The Director has determined that this site requires corrective action.

# REGULATED SUBSTANCES RELEASED, AND THREATS TO HUMAN HEALTH AND ENVIRONMENT POSED BY THE RELEASE:

This site has a known release of Tetrachloroethene in groundwater at levels exceeding the reportable quantity. No human exposure via drinking water is suspected from this release. The nearest drinking water well is less than 0.5 miles from the area affected by the release.

Substance Name	GW Soil	Substance Name	GW Soil
Tetrachloroethene			

SITE NAME: Rabun Co. - Eastman Mountain Road Landfill LOCATION: East of Highway 441, end of Loneview Road

Clayton, Rabun County, GA 30525

Latitude 34 ° 48 ' 35 " N Longitude 83 ° 24 ' 35 " W

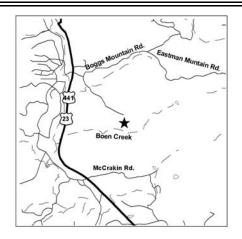
ACREAGE PARCEL NUMBER

**DATE LISTED**7/30/1997
7/30/1997

60.6 045 006B 76.3 045 006

## LAST KNOWN PROPERTY OWNER:

Rabun County 25 Courthouse Square Suite 201 Clayton, GA 30525



## STATUS OF CLEANUP ACTIVITIES:

Cleanup activities are being conducted for source materials and groundwater.

CLEANUP PRIORITY: The Director has designated this site as a Class IV

## GA EPD DIRECTOR'S DETERMINATION REGARDING CORRECTIVE ACTION:

The Director has determined that this site requires corrective action.

# REGULATED SUBSTANCES RELEASED, AND THREATS TO HUMAN HEALTH AND ENVIRONMENT POSED BY THE RELEASE:

This site has a known release of Carbon tetrachloride in groundwater at levels exceeding the reportable quantity. No human exposure via drinking water is suspected from this release. The nearest drinking water well is less than 0.5 miles from the area affected by the release.

Substance Name	GW Soil	Substance Name	GW Soil
1,1-Dichloroethane	<b>~</b>	Barium	<b>✓</b>
Benzene	<b>~</b>	Carbon tetrachloride	
Chlorobenzene	<b>~</b>	Chloroethane	
Cis-1,2-Dichloroethene	<b>✓</b>	Cobalt {reference only, not regulated substance}	
Dichloromethane	<b>~</b>	Lead	
Methyl ethyl ketone		p-Dichlorobenzene	
Toluene		Vinyl chloride	<b>✓</b>
Xylenes	<b>~</b>	Zinc	<b>✓</b>

SITE NAME: Forsyth, Old Brent Rd. MSWL

Old Brent Road LOCATION:

Forsyth, Monroe County, GA 31092

Latitude 33 ° 01 ' 07 " N Longitude 83 ° 57 ' 22 " W

PARCEL NUMBER **ACREAGE** 

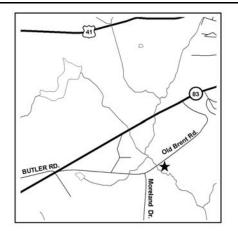
**DATE LISTED** 

7/30/1997

## 042 009 LAST KNOWN PROPERTY OWNER:

City of Forsyth P. O. Box 1447 Forsyth, GA 31029

98



## STATUS OF CLEANUP ACTIVITIES:

Cleanup activities are being conducted for source materials and groundwater.

CLEANUP PRIORITY: The Director has designated this site as a Class IV

## GA EPD DIRECTOR'S DETERMINATION REGARDING CORRECTIVE ACTION:

The Director has determined that this site requires corrective action.

## REGULATED SUBSTANCES RELEASED, AND THREATS TO HUMAN HEALTH AND ENVIRONMENT POSED BY THE RELEASE:

This site has a known release of 1.1-Dichloroethene in groundwater at levels exceeding the reportable quantity. No human exposure via drinking water is suspected from this release. The nearest drinking water well is less than 0.5 miles from the area affected by the release.

Substance Name	GW Soil	Substance Name	GW Soil
1,1-Dichloroethane	<b>✓</b>	1,1-Dichloroethene	<b>~</b>
1,2-Dichlorobenzene		2,4-Dichlorophenoxyacetic acid, esters	
alpha-Benzenehexachloride		Barium	
Benzene		Carbon disulfide	
Chlorobenzene		Chloroethane	
Chromium		Cis-1,2-Dichloroethene	
Cobalt {reference only, not regulated substance}		Copper	
Dichloromethane		Lead	
Mercury		Nickel	
p-Dichlorobenzene		Tetrachloroethene	
Trichloroethene		Vinyl chloride	
Xylenes		Zinc	

SITE NAME: Orkin Pest Control LOCATION: 3709 Buena Vista Road

Columbus, Muscogee County, GA 31906

Latitude 32 ° 27 ' 46 " N Longitude 84 ° 55 ' 48 " W

ACREAGE PARCEL NUMBER

DATE LISTED

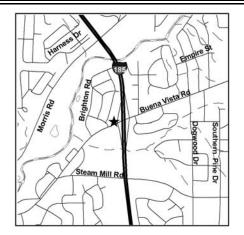
7/31/1997

## LAST KNOWN PROPERTY OWNER:

087 030 015

Irene Champion 34 Spring Harbor Circle Columbus, GA 31904

0.51



## STATUS OF CLEANUP ACTIVITIES:

Investigations are being conducted to determine how much cleanup is necessary for source materials, soil, and groundwater.

CLEANUP PRIORITY: The Director has designated this site as a Class II

## GA EPD DIRECTOR'S DETERMINATION REGARDING CORRECTIVE ACTION:

Pending

## REGULATED SUBSTANCES RELEASED, AND THREATS TO HUMAN HEALTH AND ENVIRONMENT POSED BY THE RELEASE:

This site has a known release of Lindane in groundwater at levels exceeding the reportable quantity. No human exposure via drinking water is suspected from this release. The nearest drinking water well is between 2 and 3 miles from the area affected by the release.

This site has a known release of Chlordane in soil at levels exceeding the reportable quantity. This site has limited access. The nearest resident individual is less than 300 feet from the area affected by the release.

Substance Name	GW Soil	Substance Name	GW Soil
alpha-Benzenehexachloride	<b>V</b>	Benzene	<b>~</b>
Benzenehexachloride		Chlordane	
Chlorobenzene		Dieldrin	
Heptachlor		Heptachlor epoxide	
Lindane		Toxaphene	

SITE NAME: Lumpkin Co. - Barlow Rd. MSWL LOCATION: Barlow Rd. off State Hwy. 9

Dahlonega, Lumpkin County, GA 30533

Danionega, Lumpkin County, CA 30333

Latitude  $34^{\circ} 31' 28"N$  Longitude  $83^{\circ} 59' 57"W$ 

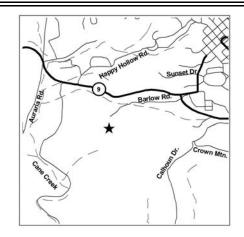
ACREAGE PARCEL NUMBER

DATE LISTED 8/14/1997 8/14/1997

13.09 061 034 C01 37.65 061 034 D02

## LAST KNOWN PROPERTY OWNER:

Lumpkin County 99 Courthouse Hill, Ste. A Dahlonega, GA 30533



## STATUS OF CLEANUP ACTIVITIES:

Cleanup activities are being conducted for source materials and groundwater.

CLEANUP PRIORITY: The Director has designated this site as a Class IV

## GA EPD DIRECTOR'S DETERMINATION REGARDING CORRECTIVE ACTION:

The Director has determined that this site requires corrective action.

# REGULATED SUBSTANCES RELEASED, AND THREATS TO HUMAN HEALTH AND ENVIRONMENT POSED BY THE RELEASE:

This site has a known release of Vinyl chloride in groundwater at levels exceeding the reportable quantity. No human exposure via drinking water is suspected from this release. The nearest drinking water well is less than 0.5 miles from the area affected by the release.

Substance Name	GW Soil	Substance Name	GW Soil
1,1-Dichloroethane	<b>✓</b>	Barium	<b>V</b>
Benzene	<b>✓</b>	Cis-1,2-Dichloroethene	
Cobalt {reference only, not regulated substance}		Dichloromethane	
Tetrachloroethene		Vinyl chloride	
Zinc			

SITE NAME: Athens/Clarke Co. Willow Street Landfill & Incinerator

LOCATION: 200 Willow Street

Athens, Clarke County, GA 30601

Latitude 33 ° 57 ' 46 " N Longitude 83 ° 22 ' 14 " W

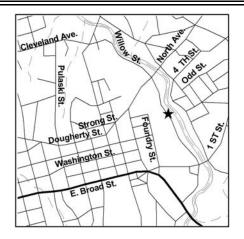
ACREAGE PARCEL NUMBER

DATE LISTED

6.6 171B2A008 12.84 171B2B001 10/23/1997 10/23/1997

## LAST KNOWN PROPERTY OWNER:

Unified Government of Athens/Clarke County 325 East Washington St. Athens, GA 30601



## STATUS OF CLEANUP ACTIVITIES:

Hazardous Site Response Act cleanup levels have been met for source materials, soil, and groundwater.

CLEANUP PRIORITY: The Director has designated this site as a Class III

## GA EPD DIRECTOR'S DETERMINATION REGARDING CORRECTIVE ACTION:

The Director has determined that this site requires corrective action.

# REGULATED SUBSTANCES RELEASED, AND THREATS TO HUMAN HEALTH AND ENVIRONMENT POSED BY THE RELEASE:

This site has a known release of Lead in groundwater at levels exceeding the reportable quantity. No human exposure via drinking water is suspected from this release. The nearest drinking water well is between 2 and 3 miles from the area affected by the release.

This site has a known release of Lead in soil at levels exceeding the reportable quantity. This site has unlimited access. The nearest resident individual is less than 300 feet from the area affected by the release.

Substance Name	GW Soil	Substance Name	GW Soil
Arsenic		Barium	<b>~</b>
Benzo(a)pyrene		Cadmium	
Chromium		Copper	
Lead	<b>✓</b>	Mercury	
Nickel		Selenium	
Silver		Zinc	

**SITE NAME:** Ruby Quarry Asphalt Plant Site

**LOCATION:** Pitts Chapel Road

Gray, Jones County, GA 31201

Latitude 32 ° 55 ' 25 " N Longitude 83 ° 29 ' 44 " W

ACREAGE PARCEL NUMBER

439

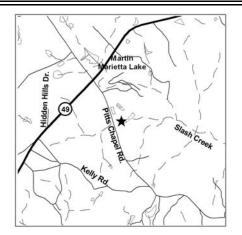
DATE LISTED

12/8/1997

## LAST KNOWN PROPERTY OWNER:

J60 00 086

Martin Marietta Materials, Inc. 3019 Riverwatch Pkwy Augusta, GA 30907-3246



## STATUS OF CLEANUP ACTIVITIES:

Cleanup activities are being conducted for source materials, soil, and groundwater.

CLEANUP PRIORITY: The Director has designated this site as a Class V

## GA EPD DIRECTOR'S DETERMINATION REGARDING CORRECTIVE ACTION:

The Director has determined that this site requires corrective action.

# REGULATED SUBSTANCES RELEASED, AND THREATS TO HUMAN HEALTH AND ENVIRONMENT POSED BY THE RELEASE:

This site has a known release of Vinyl chloride in groundwater at levels exceeding the reportable quantity. No human exposure via drinking water is suspected from this release. The nearest drinking water well is less than 0.5 miles from the area affected by the release.

Substance Name	GW Soil	Substance Name	GW Soil
1,1,1-Trichloroethane	<b>V</b>	1,1,1-Trichloroethane	
1,1-Dichloroethane		1,1-Dichloroethane	
1,1-Dichloroethene		1,1-Dichloroethene	
1,2,4-Trichlorobenzene		1,2-Dichloroethane	
Acetone		Benzene	<b>✓</b>
Carbon disulfide	<b>✓</b> □	Chlorobenzene	
Chloroethane		Chloroethane	
Cis-1,2-Dichloroethene		Cumene	
Dichloromethane		Ethylbenzene	
Naphthalene		Toluene	
Trichloroethene		Vinyl chloride	
Xylenes			

**SITE NAME:** 5998 Fairburn Road - Dry Cleaners

**LOCATION:** 5998 Fairburn Road

Douglasville, Douglas County, GA 30134

Latitude 33 ° 45 ' 03 " N Longitude 84 ° 43 ' 46 " W

ACREAGE PARCEL NUMBER

0.21

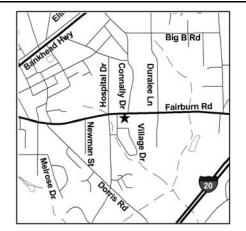
DATE LISTED

1/8/1998



005 0015 0063

SAHL, Inc. 3166 Chestnut Drive Connector Atlanta, GA 30340



EPD received notification of a release to the following property(s), and determined on the indicated date that the property should be sublisted as part of this site.

PARCEL NAME	ACREAGE	PARCEL NUMBER	DATE LISTED
Sams Emission (6002)	0.39	005 0015 0073	12/21/2015
GMC Golf, Inc.	1.19	005 0015 0076	2/16/2000

## STATUS OF CLEANUP ACTIVITIES:

Investigations are being conducted to determine how much cleanup is necessary for source materials, soil, and groundwater.

CLEANUP PRIORITY: The Director has designated this site as a Class I

## GA EPD DIRECTOR'S DETERMINATION REGARDING CORRECTIVE ACTION:

The Director has determined that this site requires corrective action.

# REGULATED SUBSTANCES RELEASED, AND THREATS TO HUMAN HEALTH AND ENVIRONMENT POSED BY THE RELEASE:

This site has a known release of Vinyl chloride in groundwater at levels exceeding the reportable quantity. No human exposure via drinking water is suspected from this release. The nearest drinking water well is between 0.5 and 1 miles from the area affected by the release.

Substance Name	GW Soil	Substance Name	GW Soil
Carbon disulfide		Cis-1,2-Dichloroethene	<b>V V</b>
Tetrachloroethene		Trichloroethene	
Vinyl chloride			

SITE NAME: Savannah Dry Cleaners LOCATION: 4110 Waters Avenue

Savannah, Chatham County, GA 31404

Latitude 32 ° 02 ' 13 " N Longitude 81 ° 05 ' 23 " W

ACREAGE PARCEL NUMBER

0.1

DATE LISTED

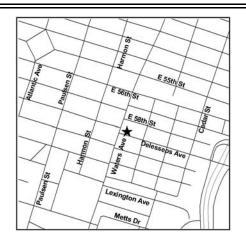
2/5/1998

## LAST KNOWN PROPERTY OWNER:

2-0097-34-014

Southeastern Family Homes, Inc. c/o Victor Mills, Registered Agent 736 Jones Creek Evans, GA 30809

William B. Pendergrass 4110 Waters Avenue Savannah, Georgia 31404



EPD received notification of a release to the following property(s), and determined on the indicated date that the property should be sublisted as part of this site.

PARCEL NAME	ACREAGE PARCEL NUMBER	DATE LISTED
4000 Materia Ava (Covith anotheria Familia Hamana Ing.)	4.00 0.0007.05.044	0/07/0045

4222 Waters Ave (Southeastern Family Homes, Inc.)

1.66 2-0097-35-014

8/27/2015

#### STATUS OF CLEANUP ACTIVITIES:

Investigations are being conducted to determine how much cleanup is necessary for source materials, soil, and groundwater.

CLEANUP PRIORITY: The Director has designated this site as a Class I

## GA EPD DIRECTOR'S DETERMINATION REGARDING CORRECTIVE ACTION:

The Director has determined that this site requires corrective action.

# REGULATED SUBSTANCES RELEASED, AND THREATS TO HUMAN HEALTH AND ENVIRONMENT POSED BY THE RELEASE:

This site has a known release of Tetrachloroethene in groundwater at levels exceeding the reportable quantity. No human exposure via drinking water is suspected from this release. The nearest drinking water well is less than 0.5 miles from the area affected by the release.

Substance Name	GW Soil	Substance Name	GW Soil
Benzene	<b>~</b>	Cis-1,2-Dichloroethene	<b>V</b>
Ethylbenzene		Tetrachloroethene	<b>✓ ✓</b>
Toluene		Trichloroethene	
			_

SITE NAME: General Chemical Corporation

**LOCATION:** 0 Martin Street

East Point, Fulton County, GA 30364

Latitude 33 ° 40 ' 15 " N Longitude 84 ° 26 ' 09 " W

ACREAGE PARCEL NUMBER

DATE LISTED

5.03 14-0131-0001-017-6 10.086 14-0131-0001-018-4 2/20/1998 2/20/1998

#### LAST KNOWN PROPERTY OWNER:

Martin Street Property c/o Newell Recycling of

Atlanta

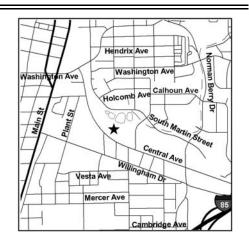
1359 Central Avenue

East Point, GA 30344

Chemtrade

6300 Philadelphia Pike

Claymont, Delaware 19703



## STATUS OF CLEANUP ACTIVITIES:

Cleanup activities are being conducted for source materials, soil, and groundwater.

CLEANUP PRIORITY: The Director has designated this site as a Class V

## GA EPD DIRECTOR'S DETERMINATION REGARDING CORRECTIVE ACTION:

The Director has determined that this site requires corrective action.

# REGULATED SUBSTANCES RELEASED, AND THREATS TO HUMAN HEALTH AND ENVIRONMENT POSED BY THE RELEASE:

The Director has determined that a release of regulated substances from groundwater has posed a threat to a water of the state.

Substance Name	GW Soil	Substance Name	GW Soil
Aluminum sulfate	<b>✓</b>	Lead	

SITE NAME: Eagle Rockbridge Shopping Center

4450 Rockbridge Road LOCATION:

Stone Mountain, DeKalb County, GA 30083

Latitude  $33^{\circ}47'15"N$ Longitude 84 ° 12 ' 41 " W

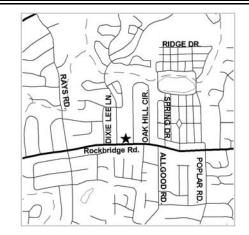
PARCEL NUMBER **ACREAGE** 

1

**DATE LISTED** 1804101071 3/10/1998

## LAST KNOWN PROPERTY OWNER:

Food and Gas I, LLC 3970 Rogers Bridge Road Duluth, GA 30097-2214



## STATUS OF CLEANUP ACTIVITIES:

Cleanup activities are being conducted for source materials, soil, and groundwater.

CLEANUP PRIORITY: The Director has designated this site as a Class I

## GA EPD DIRECTOR'S DETERMINATION REGARDING CORRECTIVE ACTION:

The Director has determined that this site requires corrective action.

## REGULATED SUBSTANCES RELEASED, AND THREATS TO HUMAN HEALTH AND ENVIRONMENT POSED BY THE RELEASE:

This site has a known release of Tetrachloroethene in soil at levels exceeding the reportable quantity. This site has unlimited access. The nearest resident individual is less than 300 feet from the area affected by the release.

Substance Name	GW Soil	Substance Name	GW Soil
Cis-1,2-Dichloroethene	<b>V</b>	Tetrachloroethene	<b>~</b>
Trichloroethene			

SITE NAME: Transco Railcar Facility (Former)

861 Seventh Street LOCATION:

Macon, Bibb County, GA 31201

Latitude  $32^{\circ}49'34"N$ Longitude 83 ° 37 ' 39 " W

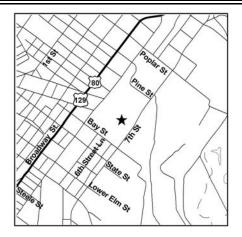
**ACREAGE** PARCEL NUMBER

22.52

**DATE LISTED** R0810091OC 79 3/19/1998

## LAST KNOWN PROPERTY OWNER:

Transco, Inc. 200 N. LaSalle St., Suite 1550 Chicago, IL 60601



## STATUS OF CLEANUP ACTIVITIES:

Cleanup activities are being conducted for source materials, soil, and groundwater.

CLEANUP PRIORITY: The Director has designated this site as a Class V

## GA EPD DIRECTOR'S DETERMINATION REGARDING CORRECTIVE ACTION:

The Director has determined that this site requires corrective action.

## REGULATED SUBSTANCES RELEASED, AND THREATS TO HUMAN HEALTH AND ENVIRONMENT POSED BY THE RELEASE:

This site has a known release of PCBs in soil at levels exceeding the reportable quantity. This site has unlimited access. The nearest resident individual is less than 300 feet from the area affected by the release.

Substance Name	GW Soil	Substance Name	GW Soil
Chlorobenzene		Cis-1,2-Dichloroethene	
Cumene		Lead	
Naphthalene		PCBs	
Tetrachloroethene		Trichloroethene	
Vinyl chloride			

**SITE NAME:** Phoenix Metals Distribution Facility

**LOCATION:** 4685 Buford Highway

Norcross, Gwinnett County, GA 30071

Latitude 33 ° 57 ' 47 " N Longitude 84 ° 10 ' 58 " W

ACREAGE PARCEL NUMBER

9.48

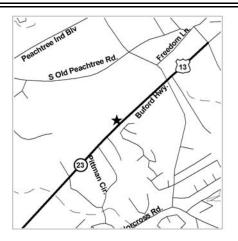
DATE LISTED

3/27/1998

## LAST KNOWN PROPERTY OWNER:

6258 048

The Phoenix Corporation 4685 Buford Highway Norcross, GA 30071



## STATUS OF CLEANUP ACTIVITIES:

Hazardous Site Response Act cleanup levels have been met for source materials, soil, and groundwater.

CLEANUP PRIORITY: The Director has designated this site as a Class V

## GA EPD DIRECTOR'S DETERMINATION REGARDING CORRECTIVE ACTION:

The Director has determined that this site requires corrective action.

# REGULATED SUBSTANCES RELEASED, AND THREATS TO HUMAN HEALTH AND ENVIRONMENT POSED BY THE RELEASE:

This site has a known release of Carbon tetrachloride in groundwater at levels exceeding the reportable quantity. No human exposure via drinking water is suspected from this release. The nearest drinking water well is between 0.5 and 1 miles from the area affected by the release.

GW Soil	Substance Name	GW Soil
<b>~</b>	1,1,2-Trichloroethane	
<b>~</b>	Carbon tetrachloride	
	Dichloromethane	
<b>✓</b>	Tetrachloroethene	
<b>~</b>	trans-1,2-Dichloroethene	
<b>✓</b>	Xylenes	
		1,1,2-Trichloroethane  1,1,2-Trichloroethane  Carbon tetrachloride  Dichloromethane  Tetrachloroethene  trans-1,2-Dichloroethene

SITE NAME: Station at Vinings (The)
LOCATION: 2810 Paces Ferry Road

Atlanta, Cobb County, GA 30339

Latitude 33 ° 51 ' 56 " N

Longitude 84 ° 28 ' 11 " W

ACREAGE PARCEL NUMBER

3.1

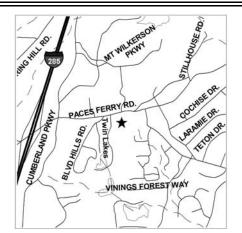
DATE LISTED

4/17/1998

LAST KNOWN PROPERTY OWNER:

Noro Vinings, LLC 2060 Mount Paran Road, Suite 111 Atlanta, GA 30327

17090900130



## STATUS OF CLEANUP ACTIVITIES:

Cleanup activities are being conducted for source materials, soil, and groundwater.

CLEANUP PRIORITY: The Director has designated this site as a Class V

## GA EPD DIRECTOR'S DETERMINATION REGARDING CORRECTIVE ACTION:

The Director has determined that this site requires corrective action.

# REGULATED SUBSTANCES RELEASED, AND THREATS TO HUMAN HEALTH AND ENVIRONMENT POSED BY THE RELEASE:

This site has a known release of Vinyl chloride in groundwater at levels exceeding the reportable quantity. No human exposure via drinking water is suspected from this release. The nearest drinking water well is between 1 and 2 miles from the area affected by the release.

This site has a known release of Tetrachloroethene in soil at levels exceeding the reportable quantity. This site has unlimited access. The nearest resident individual is less than 300 feet from the area affected by the release.

Substance Name	GW Soil	Substance Name	GW Soil
Cis-1,2-Dichloroethene		Tetrachloroethene	
Trichloroethene	<b>~</b>	Vinyl chloride	

SITE NAME: Aladdin Cleaners 1525 Canton Road LOCATION:

Marietta, Cobb County, GA 30066

Latitude 33 ° 59 ' 18 " N Longitude 84 ° 31 ' 55 " W

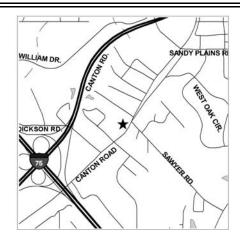
**ACREAGE** PARCEL NUMBER

**DATE LISTED** 7/27/1998 16085400490

## LAST KNOWN PROPERTY OWNER:

Circle "A" Fences Inc. 1589 Canton Road Marietta, GA 30066

2.46



## STATUS OF CLEANUP ACTIVITIES:

Hazardous Site Response Act cleanup levels have been met for source materials and soil. Cleanup activities are being conducted for groundwater.

CLEANUP PRIORITY: The Director has designated this site as a Class I

## GA EPD DIRECTOR'S DETERMINATION REGARDING CORRECTIVE ACTION:

The Director has determined that this site requires corrective action.

## REGULATED SUBSTANCES RELEASED, AND THREATS TO HUMAN HEALTH AND ENVIRONMENT POSED BY THE RELEASE:

This site has a known release of Tetrachloroethene in groundwater at levels exceeding the reportable quantity. This release has resulted in known human exposure less than the MCL for Tetrachloroethene.

Substance Name	GW Soil	Substance Name	GW Soil
Cis-1,2-Dichloroethene	<b>✓</b>	Tetrachloroethene	<b>✓ ✓</b>
Trichloroethene			

SITE NAME: Swift Meat Processing Plant LOCATION: 1189 North Main Street

Moultrie, Colquitt County, GA 31776

Latitude 31 ° 11 ' 35 " N Longitude 83 ° 47 ' 24 " W

ACREAGE PARCEL NUMBER DATE LISTED

1.42 M022A 004A 7/7/1998

2.53 M022A 005 7/7/1998

1.1 M022A 004 7/7/1998

# Upper Meigs Rd. Upper

## LAST KNOWN PROPERTY OWNER:

City of Moultrie

P. O. Box 3368

Moultrie, GA 31776

The Estate of Brenda Stallcup, c/o William Fallin

P.O. Box 250

Moultrie, GA 31776

Crop Production Services, Inc.

P.O. Box 487

Moultrie, GA 31776

## STATUS OF CLEANUP ACTIVITIES:

Cleanup activities are being conducted for source materials, soil, and groundwater.

CLEANUP PRIORITY: The Director has designated this site as a Class V

## GA EPD DIRECTOR'S DETERMINATION REGARDING CORRECTIVE ACTION:

The Director has determined that this site requires corrective action.

# REGULATED SUBSTANCES RELEASED, AND THREATS TO HUMAN HEALTH AND ENVIRONMENT POSED BY THE RELEASE:

This site has a known release of Lead in groundwater at levels exceeding the reportable quantity. No human exposure via drinking water is suspected from this release. The nearest drinking water well is less than 0.5 miles from the area affected by the release.

This site has a known release of Chromium in soil at levels exceeding the reportable quantity. This site has unlimited access. The nearest resident individual is between 301 and 1000 feet from the area affected by the release.

Substance Name	GW Soil	Substance Name	GW Soil
Barium	<b>✓</b> □	Benzo(a)anthracene	
Benzo(a)pyrene		Benzo(b)fluoranthene	
Benzo(k)fluoranthene		Cadmium	
Chromium	<b>~</b>	Chrysene	
Diethyl phthalate		Lead	
Naphthalene		Selenium	

SITE NAME: Star Laundry, Inc. 221 S. Camella Blvd. LOCATION:

Fort Valley, Peach County, GA 31030

Latitude 32 ° 33 ' 09 " N Longitude 83 ° 53 ' 16 " W

**ACREAGE** PARCEL NUMBER **DATE LISTED** 

7/30/1998

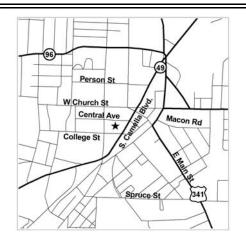
## F37-94 LAST KNOWN PROPERTY OWNER:

Mary Carter 320 Oakview Square Warner Robins, GA 31030

Camellia & Main P.O. Box 1709

0.22

Fort Valley, GA 30130



## STATUS OF CLEANUP ACTIVITIES:

Investigations are being conducted to determine how much cleanup is necessary for source materials, soil, and groundwater.

CLEANUP PRIORITY: The Director has designated this site as a Class II

## GA EPD DIRECTOR'S DETERMINATION REGARDING CORRECTIVE ACTION:

Pendina

## REGULATED SUBSTANCES RELEASED, AND THREATS TO HUMAN HEALTH AND ENVIRONMENT POSED BY THE RELEASE:

This site has a known release of Tetrachloroethene in groundwater at levels exceeding the reportable quantity. This release has resulted in known human exposure less than the MCL for Tetrachloroethene.

This site has a known release of Tetrachloroethene in soil at levels exceeding the reportable quantity. This site has unlimited access. The nearest resident individual is less than 300 feet from the area affected by the release.

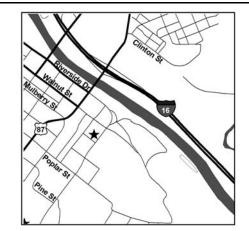
Substance Name	GW Soil	Substance Name	GW Soil
Cis-1,2-Dichloroethene		Tetrachloroethene	
Trichloroethene			

SITE NAME: Macon MGP Site LOCATION: 137 Mulberry Street

Macon, Bibb County, GA 31201

Latitude 32 ° 50 ' 04 " N Longitude 83 ° 37 ' 14 " W

ACREAGEPARCEL NUMBERDATE LISTED1.73R0730384OC25-1A7/24/19981.2R0740205OC15-6A7/24/19980.52R0740200OC15-5A7/24/19983.14R0740223OC15-1A7/24/1998



## LAST KNOWN PROPERTY OWNER:

City of Macon

700 Poplar St., Room 309

Macon, GA 31201

Atlanta Gas Light Company

10 Peachtree Plaza

Atlanta, GA 30309

Marillac Properties, LLC

5725 Sprague St.

Philadelphia, PA 19138

Macon-Bibb Co. Urban Development Authority

P.O. Box 169

Macon, GA 31201-0169

#### STATUS OF CLEANUP ACTIVITIES:

Cleanup activities are being conducted for source materials, soil, and groundwater.

CLEANUP PRIORITY: The Director has designated this site as a Class V

#### GA EPD DIRECTOR'S DETERMINATION REGARDING CORRECTIVE ACTION:

The Director has determined that this site requires corrective action.

# REGULATED SUBSTANCES RELEASED, AND THREATS TO HUMAN HEALTH AND ENVIRONMENT POSED BY THE RELEASE:

This site has a known release of Benzo(a)pyrene in soil at levels exceeding the reportable quantity. This site has unlimited access. The nearest resident individual is less than 300 feet from the area affected by the release.

Substance Name	GW	Soil	Substance Name	GW	Soil
1,1,1-Trichloroethane	<b>✓</b>		2,4-Dimethylphenol	<b>✓</b>	<b>✓</b>
Acenaphthene	<b>✓</b>	<b>✓</b>	Acenaphthylene	<b>✓</b>	<b>✓</b>
Acetone	✓		Anthracene	<b>✓</b>	<b>✓</b>
Arsenic	<b>✓</b>	<b>✓</b>	Barium	<b>✓</b>	
Benzene	✓	<b>✓</b>	Benzo(a)anthracene		<b>✓</b>
Benzo(a)pyrene		✓	Benzo(b)fluoranthene		<b>✓</b>
Benzo(ghi)perylene		<b>✓</b>	Benzo(k)fluoranthene		<b>✓</b>
Beryllium	<b>✓</b>	<b>✓</b>	Carbon disulfide	<b>✓</b>	
Chloroform	✓		Chromium	<b>✓</b>	<b>✓</b>
Chrysene		✓	Cyanides (soluble salts and complexes) n.o.s.		<b>✓</b>
Dibenzo(a,h)anthracene		✓	Ethylbenzene	<b>✓</b>	<b>✓</b>
Fluoranthene	<b>✓</b>	<b>✓</b>	Fluorene	<b>✓</b>	<b>✓</b>
Indeno(1,2,3-cd)pyrene		<b>✓</b>	Lead	<b>✓</b>	<b>✓</b>
Mercury		<b>✓</b>	Methyl chloride	<b>✓</b>	
Methyl ethyl ketone	<b>✓</b>		Naphthalene	<b>✓</b>	<b>✓</b>
o-Cresol	$\checkmark$	✓	p-Cresol		<b>✓</b>

# GEORGIA ENVIRONMENTAL PROTECTION DIVISION HAZARDOUS SITE INVENTORY

Site Number 10511

Pyrene	✓ ✓ Styrene	<b>✓</b> □
Tetrachloroethene	✓ Toluene	<b>v v</b>
Xylenes	✓ Zinc	<b>✓ ✓</b>

SITE NAME: Georgia Classic Cleaners

**LOCATION:** 39 East May Street

Winder, Barrow County, GA 30680

Latitude 33 ° 59 ' 19 " N Longitude 83 ° 43 ' 23 " W

ACREAGE PARCEL NUMBER

9.15

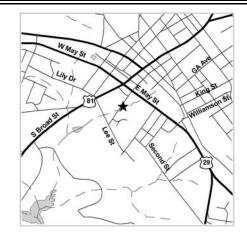
DATE LISTED

7/22/1998

LAST KNOWN PROPERTY OWNER:

WN13 109

Gerald Traktman and Phil Glassman 1643 Brickell Ave Miami, FL 33129



## STATUS OF CLEANUP ACTIVITIES:

Cleanup activities are being conducted for source materials, soil, and groundwater.

CLEANUP PRIORITY: The Director has designated this site as a Class II

#### GA EPD DIRECTOR'S DETERMINATION REGARDING CORRECTIVE ACTION:

Pending

# REGULATED SUBSTANCES RELEASED, AND THREATS TO HUMAN HEALTH AND ENVIRONMENT POSED BY THE RELEASE:

This site has a known release of Vinyl chloride in groundwater at levels exceeding the reportable quantity. No human exposure via drinking water is suspected from this release. The nearest drinking water well is between 1 and 2 miles from the area affected by the release.

This site has a suspected release of Vinyl chloride in soil at levels exceeding the reportable quantity. This site has unlimited access. The nearest resident individual is between 301 and 1000 feet from the area affected by the release.

Substance Name	GW Soil	Substance Name	GW Soil
1,1-Dichloroethene	<b>✓</b>	Benzene	
Cis-1,2-Dichloroethene		Ethylbenzene	
Toluene		trans-1,2-Dichloroethene	
Vinyl chloride	<b>V</b>	Xylenes	<b>✓</b> □

SITE NAME: Circle K Store #5259

4706 Lower Roswell Road LOCATION:

Marietta, Cobb County, GA 30068

Latitude  $33^{\circ}57'53"N$ Longitude 84 ° 24 ' 53 " W

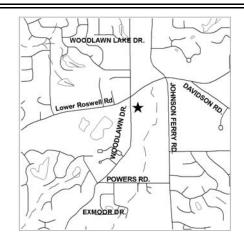
**ACREAGE** PARCEL NUMBER

0.54

**DATE LISTED** 9/18/1998

01006900250 LAST KNOWN PROPERTY OWNER:

> Circle K Properties, Inc. 2440 Whitehall Park Drive, ste 800 Charlotte, NC 28273



EPD received notification of a release to the following property(s), and determined on the indicated date that the property should be sublisted as part of this site.

PARCEL NAME	ACREAGE	PARCEL NUMBER	DATE LISTED
Parkaire	2.44	01006900280	9/18/1998
Your Extra Attic 4730	1.48	01006900370	3/12/1999

#### STATUS OF CLEANUP ACTIVITIES:

Cleanup activities are being conducted for source materials, soil, and groundwater.

CLEANUP PRIORITY: The Director has designated this site as a Class II

#### GA EPD DIRECTOR'S DETERMINATION REGARDING CORRECTIVE ACTION:

Pending

## REGULATED SUBSTANCES RELEASED, AND THREATS TO HUMAN HEALTH AND ENVIRONMENT POSED BY THE RELEASE:

This site has a suspected release of Vinyl chloride in soil at levels exceeding the reportable quantity. This site has unlimited access. The nearest resident individual is between 301 and 1000 feet from the area affected by the release.

Substance Name	GW Soil	Substance Name	GW Soil
1,1-Dichloroethene		1,2-Dichlorobenzene	<b>V</b>
Acetone		Cis-1,2-Dichloroethene	
Methyl ethyl ketone		Tetrachloroethene	
Toluene		trans-1,2-Dichloroethene	
Trichloroethene	<b>✓ ✓</b>	Vinyl chloride	
Xylenes			

SITE NAME: Sechem, Inc.

4580 S. Berkeley Lake Road LOCATION:

Norcross, Gwinnett County, GA 30092

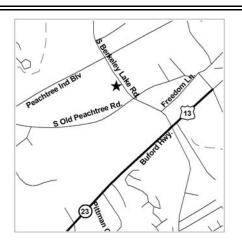
Latitude 33 ° 58 ' 11 " N Longitude 84 ° 10 ' 59 " W

PARCEL NUMBER **ACREAGE** 

**DATE LISTED** 4.21 6269 011 10/23/1998 10/23/1998 6269 007



Sechem, Inc. 1600 Duke Street, Suite 400 Alexandria, VA 22314 Covey Rise Farm, LLC 5055 Shadburn Road Cumming, GA 30041



#### STATUS OF CLEANUP ACTIVITIES:

Cleanup activities are being conducted for source materials, soil, and groundwater.

CLEANUP PRIORITY: The Director has designated this site as a Class V

#### GA EPD DIRECTOR'S DETERMINATION REGARDING CORRECTIVE ACTION:

The Director has determined that this site requires corrective action.

#### REGULATED SUBSTANCES RELEASED, AND THREATS TO HUMAN HEALTH AND ENVIRONMENT POSED BY THE RELEASE:

This site has a known release of Benzene in groundwater at levels exceeding the reportable quantity. No human exposure via drinking water is suspected from this release. The nearest drinking water well is between 0.5 and 1 miles from the area affected by the release.

This site has a suspected release of Vinyl chloride in soil at levels exceeding the reportable quantity. This site has unlimited access. The nearest resident individual is between 1001 and 3000 feet from the area affected by the release.

Substance Name	GW	Soil	Substance Name	GW Soil
1,1,1-Trichloroethane	✓	✓	1,1,2-Trichloroethane	<b>✓</b> ✓
1,1-Dichloroethane	✓	✓	1,1-Dichloroethene	
1,2,4-Trichlorobenzene	✓		1,2-Dichlorobenzene	
1,2-Dichloroethane	✓		Acetone	
Benzene	✓	<b>✓</b>	Chlorobenzene	
Chloroform	✓		Cis-1,2-Dichloroethene	
Cumene		<b>✓</b>	Dichloromethane	
Ethylbenzene	✓	<b>✓</b>	m-Dichlorobenzene	
Methyl ethyl ketone	✓	<b>✓</b>	Methyl isobutyl ketone	
Naphthalene	✓		p-Dichlorobenzene	
Tetrachloroethene	<b>✓</b>	<b>✓</b>	Toluene	
trans-1,2-Dichloroethene	<b>✓</b>	<b>✓</b>	Trichloroethene	
Vinyl chloride	<b>✓</b>	<b>✓</b>	Xylenes	

SITE NAME: Silverstein's Cleaners LOCATION: 2716 Washington Road

Augusta, Richmond County, GA 30909

Latitude 33 ° 30 ' 30 " N Longitude 82 ° 01 ' 26 " W

ACREAGE PARCEL NUMBER

2.65

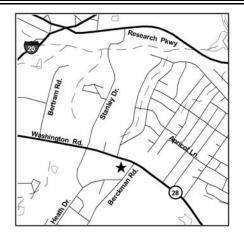
DATE LISTED

3/24/2003



BCRE Investments, LLC c/o Blanchard & Calhoun Real Estate Co.
2604 Washington Road
Augusta, GA 30904

013-0-025-01-0



EPD received notification of a release to the following property(s), and determined on the indicated date that the property should be sublisted as part of this site.

PARCEL NAME	ACREAGE PARCEL NUMBER	DATE LISTED
Berkman Corner LLC	8.89 019-0-004-00-0	10/21/1998

#### STATUS OF CLEANUP ACTIVITIES:

Hazardous Site Response Act cleanup levels have been met for source materials and soil. Cleanup activities are being conducted for groundwater.

CLEANUP PRIORITY: The Director has designated this site as a Class V

#### GA EPD DIRECTOR'S DETERMINATION REGARDING CORRECTIVE ACTION:

The Director has determined that this site requires corrective action.

# REGULATED SUBSTANCES RELEASED, AND THREATS TO HUMAN HEALTH AND ENVIRONMENT POSED BY THE RELEASE:

This site has a known release of Tetrachloroethene in groundwater at levels exceeding the reportable quantity. No human exposure via drinking water is suspected from this release. The nearest drinking water well is less than 0.5 miles from the area affected by the release.

This site has a known release of Tetrachloroethene in soil at levels exceeding the reportable quantity. This site has unlimited access. The nearest resident individual is less than 300 feet from the area affected by the release.

Substance Name	GW Soil	Substance Name	GW Soil
Cis-1,2-Dichloroethene	<b>✓</b>	Methyl ethyl ketone	
Tetrachloroethene	<b>✓</b>	trans-1,2-Dichloroethene	
Trichloroethene	<b>✓</b>	Trichlorofluoromethane	

SITE NAME: North Park Pavilion Shopping Center

LOCATION: 2468 Windy Hill Road

Marietta, Cobb County, GA 30067

Latitude 33 ° 54 ' 09 " N Longitude 84 ° 28 ' 54 " W

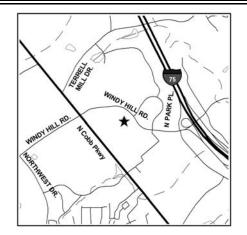
ACREAGE PARCEL NUMBER

DATE LISTED

1.428 17080400040 1/5/1999

## LAST KNOWN PROPERTY OWNER:

North Park 1, LLLP, c/o Bassem S. Najjar, Registered Agent 747 Miami Circle Atlanta, GA 30324



#### STATUS OF CLEANUP ACTIVITIES:

Investigations are being conducted to determine how much cleanup is necessary for source materials, soil, and groundwater.

CLEANUP PRIORITY: The Director has designated this site as a Class II

## GA EPD DIRECTOR'S DETERMINATION REGARDING CORRECTIVE ACTION:

Pending

# REGULATED SUBSTANCES RELEASED, AND THREATS TO HUMAN HEALTH AND ENVIRONMENT POSED BY THE RELEASE:

This site has a known release of Tetrachloroethene in groundwater at levels exceeding the reportable quantity. No human exposure via drinking water is suspected from this release. The nearest drinking water well is between 0.5 and 1 miles from the area affected by the release.

This site has a known release of Tetrachloroethene in soil at levels exceeding the reportable quantity. This site has unlimited access. The nearest resident individual is less than 300 feet from the area affected by the release.

Substance Name	GW Soil	Substance Name	GW Soil
Chloroform	<b>V</b>	Dibromochloromethane	<b>V</b>
Dichlorobromomethane		Tetrachloroethene	<b>V V</b>
Trichloroethene			

SITE NAME: Fabricare Cleaners

LOCATION: 2550 Sandy Plains Road, Suite 125

Marietta, Cobb County, GA 30062

Latitude  $34^{\circ} 00' 42"N$  Longitude  $84^{\circ} 29' 40"W$ 

ACREAGE PARCEL NUMBER

DATE LISTED

13.7133 16062900220 1/14/1999

## LAST KNOWN PROPERTY OWNER:

Tarrytown, NY 10591

Sprayberry Improvements LLC,c/o DLC Mgt. Group 580 White Plains Rd.



#### STATUS OF CLEANUP ACTIVITIES:

Hazardous Site Response Act cleanup levels have been met for source materials, soil, and groundwater.

CLEANUP PRIORITY: The Director has designated this site as a Class V

#### GA EPD DIRECTOR'S DETERMINATION REGARDING CORRECTIVE ACTION:

The Director has determined that this site requires corrective action.

# REGULATED SUBSTANCES RELEASED, AND THREATS TO HUMAN HEALTH AND ENVIRONMENT POSED BY THE RELEASE:

This site has a known release of Tetrachloroethene in groundwater at levels exceeding the reportable quantity. No human exposure via drinking water is suspected from this release. The nearest drinking water well is between 0.5 and 1 miles from the area affected by the release.

Substance Name	GW	Soil	Substance Name	GW	Soil
Chloroform	<b>✓</b>		Tetrachloroethene	✓	✓
Trichloroethene	<b>✓</b>		Xylenes		✓

SITE NAME: Hunter Army Airfield - MCA Barracks

**LOCATION:** Strachan Ave. & Douglas St.

2-0165-01-001

Savannah, Chatham County, GA 31405

Latitude 32 ° 01 ' 32 " N Longitude 81 ° 08 ' 14 " W

ACREAGE PARCEL NUMBER

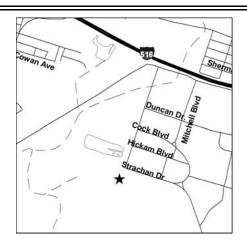
70

DATE LISTED

1/12/1999

#### LAST KNOWN PROPERTY OWNER:

Dept. of Army - HQ's 3rd Infantry Division and Fort Stewart 1557 Frank Cochran Drive Fort Stewart, GA 31314-4928



EPD received notification of a release to the following property(s), and determined on the indicated date that the property should be sublisted as part of this site.

PARCEL NAMEACREAGEPARCEL NUMBERDATE LISTEDHunter Army Airfield - SFO702-0165-01-0012/25/2000

#### STATUS OF CLEANUP ACTIVITIES:

Cleanup activities are being conducted for source materials, soil, and groundwater.

CLEANUP PRIORITY: The Director has designated this site as a Class II

#### GA EPD DIRECTOR'S DETERMINATION REGARDING CORRECTIVE ACTION:

Pending

# REGULATED SUBSTANCES RELEASED, AND THREATS TO HUMAN HEALTH AND ENVIRONMENT POSED BY THE RELEASE:

This site has a known release of Benzene in groundwater at levels exceeding the reportable quantity. No human exposure via drinking water is suspected from this release. The nearest drinking water well is less than 0.5 miles from the area affected by the release.

Substance Name	GW Soil	Substance Name	GW Soil
Acetone		Benzene	
Chloroform	<b>~</b>	Cis-1,2-Dichloroethene	
Cumene	<b>✓</b> □	Dichloromethane	
Ethylbenzene		Lead	
Methyl bromide		Methyl chloride	
Methyl ethyl ketone		Naphthalene	
Tetrachloroethene		Toluene	
Trichloroethene		Xylenes	

SITE NAME: American Amalgamated/Executive Dry Cleaners

LOCATION: 3880 Lawrenceville Highway

Lilburn, Gwinnett County, GA 30244

Latitude 33 ° 54 ' 25 " N Longitude 84 ° 06 ' 31 " W

ACREAGE PARCEL NUMBER DATE LISTED

 7.32
 6131A023
 2/11/1999

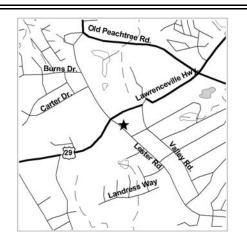
 0.53
 6131A503
 2/11/1999

#### LAST KNOWN PROPERTY OWNER:

Farzad and Jim Parandi 4728 Golden Shimmer Dr. Las Vegas, NV 89139-7176

Olympia Management, Inc. 3870 Lawrenceville Hwy, Suite 101A

Lawrenceville, GA 30044



#### STATUS OF CLEANUP ACTIVITIES:

Cleanup activities are being conducted for source materials, soil, and groundwater.

CLEANUP PRIORITY: The Director has designated this site as a Class V

#### GA EPD DIRECTOR'S DETERMINATION REGARDING CORRECTIVE ACTION:

The Director has determined that this site requires corrective action.

# REGULATED SUBSTANCES RELEASED, AND THREATS TO HUMAN HEALTH AND ENVIRONMENT POSED BY THE RELEASE:

This site has a known release of Vinyl chloride in groundwater at levels exceeding the reportable quantity. No human exposure via drinking water is suspected from this release. The nearest drinking water well is between 1 and 2 miles from the area affected by the release.

This site has a known release of Vinyl chloride in soil at levels exceeding the reportable quantity. This site has unlimited access. The nearest resident individual is less than 300 feet from the area affected by the release.

Substance Name	GW Soil	Substance Name	GW Soil
1,2-Dichloroethane	<b>✓</b> □	Cis-1,2-Dichloroethene	
Tetrachloroethene	<b>✓</b>	Trichloroethene	
Vinyl chloride	<b>✓ ✓</b>		

**SITE NAME:** Wheelers Manufacturing Company, Inc.

LOCATION: 2889 Waterville Road

Macon, Bibb County, GA 31206

Latitude 32 ° 48 ' 30 " N Longitude 83 ° 38 ' 14 " W

ACREAGE PARCEL NUMBER DATE LISTED

0.92 Q0910570100 G2 2/16/1999

0.92 Q0910540100 G1 2/16/1999

2.3 Q0910454100 BB 2/16/1999

# Broadway St Antioch Rd Broadway St Thombsou St Waterville Rd Waterville Rd

#### LAST KNOWN PROPERTY OWNER:

Charles H. Wheeler 5659 Zebulon Road Macon, GA 31220

#### STATUS OF CLEANUP ACTIVITIES:

Investigations are being conducted to determine how much cleanup is necessary for source materials, soil, and groundwater.

CLEANUP PRIORITY: The Director has designated this site as a Class I

#### GA EPD DIRECTOR'S DETERMINATION REGARDING CORRECTIVE ACTION:

The Director has determined that this site requires corrective action.

# REGULATED SUBSTANCES RELEASED, AND THREATS TO HUMAN HEALTH AND ENVIRONMENT POSED BY THE RELEASE:

This site has a known release of Trichloroethene in groundwater at levels exceeding the reportable quantity. No human exposure via drinking water is suspected from this release. The nearest drinking water well is less than 0.5 miles from the area affected by the release.

Substance Name	GW Soil	Substance Name	GW Soil
Lead		Trichloroethene	

SITE NAME: Encore Dry Cleaners (Former)

16082900470

**LOCATION:** 4281 Roswell Road, NE

Marietta, Cobb County, GA 30062

Latitude 33 ° 59 ' 13 " N Longitude 84 ° 25 ' 27 " W

ACREAGE PARCEL NUMBER

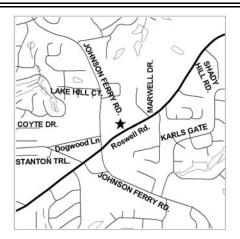
0.258

DATE LISTED

3/18/1999

#### LAST KNOWN PROPERTY OWNER:

Alterman Real Estate, Ltd. 3162 Johnson Ferry Road Marietta, GA 30062



#### STATUS OF CLEANUP ACTIVITIES:

Hazardous Site Response Act cleanup levels have been met for source materials, soil, and groundwater through institutional and engineering controls to eliminate or reduce present and future threats to human health and the environment.

CLEANUP PRIORITY: The Director has designated this site as a Class III

#### GA EPD DIRECTOR'S DETERMINATION REGARDING CORRECTIVE ACTION:

The Director has determined that this site requires corrective action.

# REGULATED SUBSTANCES RELEASED, AND THREATS TO HUMAN HEALTH AND ENVIRONMENT POSED BY THE RELEASE:

This site has a known release of Vinyl chloride in groundwater at levels exceeding the reportable quantity. No human exposure via drinking water is suspected from this release. The nearest drinking water well is between 1 and 2 miles from the area affected by the release.

Substance Name	GW Soil	Substance Name	GW Soil
Cis-1,2-Dichloroethene	<b>✓</b>	Tetrachloroethene	
trans-1,2-Dichloroethene	<b>✓</b>	Trichloroethene	
Vinyl chloride	<b>✓</b>		

SITE NAME: Flags Village Shopping Center

**LOCATION:** 360 Six Flags Drive

Austell, Cobb County, GA 30168

Latitude 33 ° 46 ' 40 " N Longitude 84 ° 34 ' 58 " W

ACREAGE PARCEL NUMBER

DATE LISTED

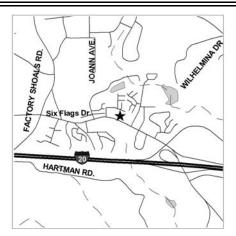
7/30/1999

LAST KNOWN PROPERTY OWNER:

1805910070

J.I.O., LLC 360 Six Flags Dr. Austell, GA 30168

1.5



EPD received notification of a release to the following property(s), and determined on the indicated date that the property should be sublisted as part of this site.

PARCEL NAME	ACREAGE	PARCEL NUMBER	DATE LISTED
Best Value Food Mart & Church's Chicken	0.76	18059100060	9/1/2015
Fleetwood Carwash, 357 Six Flags Drive, Austell	0.35	18059100090	11/19/2010
Premier Child Care	0.82	18059100450	7/30/1999

#### STATUS OF CLEANUP ACTIVITIES:

Hazardous Site Response Act cleanup levels have been met for source materials and soil. Cleanup activities are being conducted for groundwater.

CLEANUP PRIORITY: The Director has designated this site as a Class I

#### GA EPD DIRECTOR'S DETERMINATION REGARDING CORRECTIVE ACTION:

The Director has determined that this site requires corrective action.

# REGULATED SUBSTANCES RELEASED, AND THREATS TO HUMAN HEALTH AND ENVIRONMENT POSED BY THE RELEASE:

This site has a known release of Tetrachloroethene in groundwater at levels exceeding the reportable quantity. No human exposure via drinking water is suspected from this release. The nearest drinking water well is between 0.5 and 1 miles from the area affected by the release.

Substance Name	GW Soil	Substance Name	GW Soil
Benzene	<b>✓</b>	Chloroform	
Cis-1,2-Dichloroethene	<b>✓</b>	Tetrachloroethene	
Toluene	<b>✓</b>	Xylenes	

SITE NAME: Dawson Manufacturing Company 300 Industrial Boulevard, SE LOCATION:

Dawson, Terrell County, GA 39842

Latitude 31 ° 46 ' 00 " N Longitude 84 ° 25 ' 10 " W

PARCEL NUMBER **ACREAGE** 

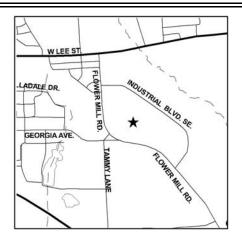
40

**DATE LISTED** 

5/7/1999

042-033 LAST KNOWN PROPERTY OWNER:

> **Dawson Manufacturing Company** 1042 N. Crystal Ave. Benton Harbor, MI 49023



## STATUS OF CLEANUP ACTIVITIES:

Cleanup activities are being conducted for source materials, soil, and groundwater.

CLEANUP PRIORITY: The Director has designated this site as a Class V

#### GA EPD DIRECTOR'S DETERMINATION REGARDING CORRECTIVE ACTION:

The Director has determined that this site requires corrective action.

### REGULATED SUBSTANCES RELEASED, AND THREATS TO HUMAN HEALTH AND ENVIRONMENT POSED BY THE RELEASE:

This site has a known release of Trichloroethene in groundwater at levels exceeding the reportable quantity. No human exposure via drinking water is suspected from this release. The nearest drinking water well is less than 0.5 miles from the area affected by the release.

GW Soil	Substance Name	GW Soil
<b>✓</b>	1,1-Dichloroethane	
	Benzene	
	Cis-1,2-Dichloroethene	
	Tetrachloroethene	
	trans-1,2-Dichloroethene	
	Xylenes	
		1,1-Dichloroethane    Interpretation of the content

**SITE NAME:** Roswell Station

LOCATION: 1000 Marietta Highway

Roswell, Fulton County, GA 30075

Latitude 34 ° 00 ' 19 " N Longitude 84 ° 23 ' 26 " W

ACREAGE PARCEL NUMBER

1.06

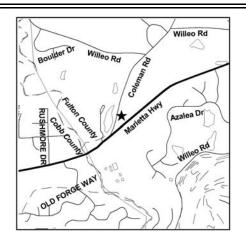
DATE LISTED

4/7/1999



Roswell Business Corner LLC 1000 Marietta Highway, Suite 600 Roswell, GA 30075

12-1620-0233-060-6



EPD received notification of a release to the following property(s), and determined on the indicated date that the property should be sublisted as part of this site.

PARCEL NAME	ACREAGE	PARCEL NUMBER	DATE LISTED
1050 Marietta Hwy.	1.74	12-1620-0233-007-7	12/10/1999
1030 Marietta Hwy.	37.22	12-1620-0232-042-5	12/10/1999

#### STATUS OF CLEANUP ACTIVITIES:

Cleanup activities are being conducted for source materials, soil, and groundwater.

**CLEANUP PRIORITY:** The Director has designated this site as a Class V

#### GA EPD DIRECTOR'S DETERMINATION REGARDING CORRECTIVE ACTION:

The Director has determined that this site requires corrective action.

# REGULATED SUBSTANCES RELEASED, AND THREATS TO HUMAN HEALTH AND ENVIRONMENT POSED BY THE RELEASE:

This site has a known release of Vinyl chloride in groundwater at levels exceeding the reportable quantity. No human exposure via drinking water is suspected from this release. The nearest drinking water well is between 2 and 3 miles from the area affected by the release.

This site has a known release of Tetrachloroethene in soil at levels exceeding the reportable quantity. This site has unlimited access. The nearest resident individual is between 301 and 1000 feet from the area affected by the release.

GW Soil	Substance Name	GW Soil
<b>✓</b>	Benzene	<b>V V</b>
	Ethylbenzene	
<b>✓</b>	Tetrachloroethene	
<b>✓</b>	trans-1,2-Dichloroethene	
<b>✓</b>	Vinyl chloride	
<b>✓ ✓</b>		
		Benzene  Ethylbenzene  Tetrachloroethene  trans-1,2-Dichloroethene  Vinyl chloride

**SITE NAME:** United Technologies Automotive, Inc.

LOCATION: 1884 Warrenton Hwy NW

P. O. Box 1145

Thomson, McDuffie County, GA 30824

Latitude 33 ° 27 ' 01 " N Longitude 82 ° 32 ' 20 " W

ACREAGE PARCEL NUMBER

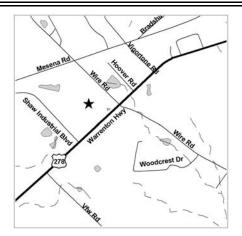
36.4

DATE LISTED

00200056 4/12/1999

#### LAST KNOWN PROPERTY OWNER:

H. P. Pelzer (Automotive Systems Inc.) 1175 Crooks Road Troy, MI 48084



#### STATUS OF CLEANUP ACTIVITIES:

Hazardous Site Response Act cleanup levels have been met for source materials and soil. Cleanup activities are being conducted for groundwater.

CLEANUP PRIORITY: The Director has designated this site as a Class V

#### GA EPD DIRECTOR'S DETERMINATION REGARDING CORRECTIVE ACTION:

The Director has determined that this site requires corrective action.

# REGULATED SUBSTANCES RELEASED, AND THREATS TO HUMAN HEALTH AND ENVIRONMENT POSED BY THE RELEASE:

This site has a known release of 1,1-Dichloroethene in groundwater at levels exceeding the reportable quantity. No human exposure via drinking water is suspected from this release. The nearest drinking water well is less than 0.5 miles from the area affected by the release.

Substance Name	GW Soil	Substance Name	GW Soil
1,1-Dichloroethene	<b>✓</b>	Benzene	<b>✓</b> □
Cis-1,2-Dichloroethene	<b>✓</b>	Naphthalene	<b>✓</b> □
Trichloroethene	<b>✓</b>	Vinyl chloride	

SITE NAME: Rayloc Facility 600 Rayloc Drive LOCATION:

Atlanta, Fulton County, GA 30336

Latitude 33 o 46 ' 18 " N Longitude 84 ° 31 ' 29 " W

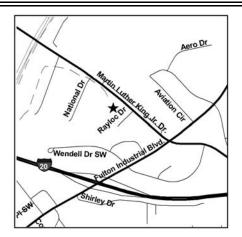
PARCEL NUMBER **ACREAGE** 

10.34

**DATE LISTED** 14F-0053-LL-008-5 6/11/1999



LRL Holdings Georgia, LLC 2900 Patio Drive Houston, TX 77017



EPD received notification of a release to the following property(s), and determined on the indicated date that the property should be sublisted as part of this site.

PARCEL NAME	ACREAGE PARCEL NUMBER	R DATE LISTED
Printpack, Inc	6,23 14F-0052-LL-003-7	8/18/2009

#### STATUS OF CLEANUP ACTIVITIES:

Cleanup activities are being conducted for source materials, soil, and groundwater.

CLEANUP PRIORITY: The Director has designated this site as a Class V

#### GA EPD DIRECTOR'S DETERMINATION REGARDING CORRECTIVE ACTION:

The Director has determined that this site requires corrective action.

## REGULATED SUBSTANCES RELEASED, AND THREATS TO HUMAN HEALTH AND ENVIRONMENT POSED BY THE RELEASE:

This site has a known release of Vinyl chloride in groundwater at levels exceeding the reportable quantity. No human exposure via drinking water is suspected from this release. The nearest drinking water well is between 1 and 2 miles from the area affected by the release.

Substance Name	GW Soil	Substance Name	GW Soil
1,1,1-Trichloroethane	<b>✓</b>	1,1-Dichloroethane	<b>V V</b>
1,1-Dichloroethene		Acetone	<b>✓</b>
Benzene		Chlorobenzene	<b>✓</b> □
Dibromochloropropane	<b>✓</b>	Dichloromethane	<b>✓ ✓</b>
Ethylbenzene	<b>✓</b>	Methyl chloride	
Styrene	<b>✓</b>	Tetrachloroethene	<b>✓</b>
Toluene	<b>✓</b>	trans-1,2-Dichloroethene	<b>✓</b>
Trichloroethene	<b>✓</b>	Vinyl chloride	<b>✓ ✓</b>
Xylenes	<b>✓</b>		

**SITE NAME:** RentRite Property

**LOCATION:** 4220 Martin Luther King, Jr. Drive

14F-0053-LL-022-6

Atlanta, Fulton County, GA 30378

Latitude 33 ° 46 ' 22 " N Longitude 84 ° 31 ' 35 " W

ACREAGE PARCEL NUMBER

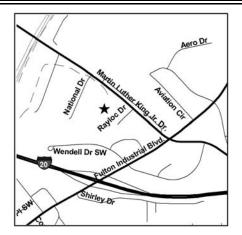
9.97

DATE LISTED

6/11/1999



RentRite Holding Company, Inc. 4220 MLK, Jr. Dr. Atlanta, GA 30336



## STATUS OF CLEANUP ACTIVITIES:

Cleanup activities are being conducted for source materials, soil, and groundwater.

CLEANUP PRIORITY: The Director has designated this site as a Class II

#### GA EPD DIRECTOR'S DETERMINATION REGARDING CORRECTIVE ACTION:

Pending

# REGULATED SUBSTANCES RELEASED, AND THREATS TO HUMAN HEALTH AND ENVIRONMENT POSED BY THE RELEASE:

This site has a known release of Vinyl chloride in groundwater at levels exceeding the reportable quantity. No human exposure via drinking water is suspected from this release. The nearest drinking water well is between 1 and 2 miles from the area affected by the release.

Substance Name	GW Soil	Substance Name	GW Soil
Dichloromethane	<b>~</b>	Tetrachloroethene	<b>V</b>
Trichloroethene		Vinyl chloride	<b>✓</b> □

SITE NAME: Georgia Air National Guard/Savannah/Site 8 LOCATION: East of Bldg. 1911 in vicinity drainage ditch

Savannah, Chatham County, GA 31408

Latitude 32 ° 07 ' 47 " N Longitude

Longitude 81 o 11 o 9 W

ACREAGE PARCEL NUMBER

DATE LISTED

9/15/1999

LAST KNOWN PROPERTY OWNER:

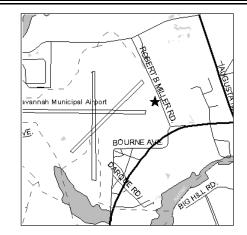
Savannah Airport Commission (Attn: Bill

2-0984-01-001

Johnson)

1

400 Airways Avenue Savannah, GA 31408



## STATUS OF CLEANUP ACTIVITIES:

Cleanup activities are being conducted for source materials, soil, and groundwater.

CLEANUP PRIORITY: The Director has designated this site as a Class II

# GA EPD DIRECTOR'S DETERMINATION REGARDING CORRECTIVE ACTION:

Pending

# REGULATED SUBSTANCES RELEASED, AND THREATS TO HUMAN HEALTH AND ENVIRONMENT POSED BY THE RELEASE:

This site has a known release of Lead in groundwater at levels exceeding the reportable quantity. No human exposure via drinking water is suspected from this release. The nearest drinking water well is between 1 and 2 miles from the area affected by the release.

Substance Name	GW Soil	Substance Name	GW Soil
Benzene	<b>✓</b> □	Beryllium	
Chromium	<b>✓ ✓</b>	Cis-1,2-Dichloroethene	
Lead	<b>✓</b>	Mercury	
Naphthalene	<b>✓</b> □	Tetrachloroethene	
Trichloroethene		Vinyl chloride	

SITE NAME: Shade/Allied, Inc.

LOCATION: 3701 Old Oakwood Road

Gainesville, Hall County, GA 30566

Latitude 34 ° 14 ' 01 " N Longitude 83 ° 52 ' 46 " W

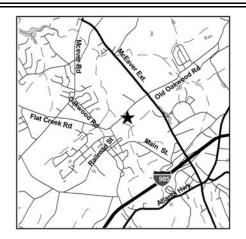
ACREAGE PARCEL NUMBER

DATE LISTED

3.9 08044 002023 6/30/1999

#### LAST KNOWN PROPERTY OWNER:

Gainesville-Oakwood Properties, LLC c/o Mr. Harold May 898 Grant Street #A Clarksville, GA 30523



EPD received notification of a release to the following property(s), and determined on the indicated date that the property should be sublisted as part of this site.

PARCEL NAME ACREAGE PARCEL NUMBER DATE LISTED

Gemini Trucking (Adams Transfer & Storage)

6.3 08044 002008B

6/30/1999

#### STATUS OF CLEANUP ACTIVITIES:

Hazardous Site Response Act cleanup levels have been met for source materials and soil. Cleanup activities are being conducted for groundwater.

CLEANUP PRIORITY: The Director has designated this site as a Class V

## GA EPD DIRECTOR'S DETERMINATION REGARDING CORRECTIVE ACTION:

The Director has determined that this site requires corrective action.

# REGULATED SUBSTANCES RELEASED, AND THREATS TO HUMAN HEALTH AND ENVIRONMENT POSED BY THE RELEASE:

This site has a known release of Tetrachloroethene in groundwater at levels exceeding the reportable quantity. No human exposure via drinking water is suspected from this release. The nearest drinking water well is less than 0.5 miles from the area affected by the release.

Substance Name	GW Soil	Substance Name	GW Soil
1,1-Dichloroethene		1,2-Dichloroethane	<b>✓</b>
Cis-1,2-Dichloroethene		Naphthalene	<b>✓</b> □
Tetrachloroethene	<b>~</b>	Trichloroethene	<b>✓ ✓</b>

SITE NAME: Louisiana Pacific Corp. - Statesboro

**LOCATION:** Veterans Memorial Parkway

Statesboro, Bulloch County, GA 30458

Latitude 32°25' 11"N Longitude 81°48' 15"W

ACREAGE PARCEL NUMBER

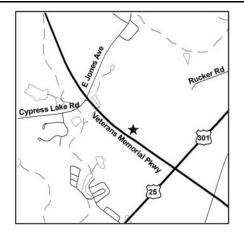
DATE LISTED

MS42000007 000 8/24/1999

#### LAST KNOWN PROPERTY OWNER:

46.05

Louisiana Pacific Corp. 414 Union St., Suite 2000 Nashville, TN 37219



#### STATUS OF CLEANUP ACTIVITIES:

Hazardous Site Response Act cleanup levels have been met for source materials and soil. Cleanup activities are being conducted for groundwater.

CLEANUP PRIORITY: The Director has designated this site as a Class V

#### GA EPD DIRECTOR'S DETERMINATION REGARDING CORRECTIVE ACTION:

The Director has determined that this site requires corrective action.

# REGULATED SUBSTANCES RELEASED, AND THREATS TO HUMAN HEALTH AND ENVIRONMENT POSED BY THE RELEASE:

This site has a known release of Pentachlorophenol in groundwater at levels exceeding the reportable quantity. No human exposure via drinking water is suspected from this release. The nearest drinking water well is less than 0.5 miles from the area affected by the release.

This site has a known release of Arsenic in soil at levels exceeding the reportable quantity. This site has limited access. The nearest resident individual is between 301 and 1000 feet from the area affected by the release.

Substance Name	GW Soil	Substance Name	GW Soil
2,3,4,6-Tetrachlorophenol	<b>V</b>	Arsenic	
Pentachlorophenol	<b>✓</b>		
	·	·	<u> </u>

SITE NAME: Albany Warehouse Company Site LOCATION: 1701 North Washington Street

Albany, Dougherty County, GA 31701

Latitude 31 ° 36 ' 05 " N Longitude 84 ° 09 ' 15 " W

ACREAGE PARCEL NUMBER

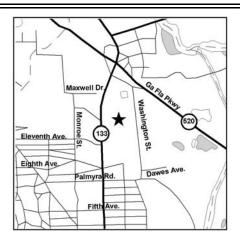
DATE LISTED

25.41 000KK/00003/001

8/23/1999

#### LAST KNOWN PROPERTY OWNER:

Albany Warehouse Company, c/o J. P. Champion, III, Registered Agent 1017 Pearson Road Sylvester, GA 31791



#### STATUS OF CLEANUP ACTIVITIES:

Hazardous Site Response Act cleanup levels have been met for source materials and soil. Cleanup activities are being conducted for groundwater.

CLEANUP PRIORITY: The Director has designated this site as a Class I

#### GA EPD DIRECTOR'S DETERMINATION REGARDING CORRECTIVE ACTION:

The Director has determined that this site requires corrective action.

# REGULATED SUBSTANCES RELEASED, AND THREATS TO HUMAN HEALTH AND ENVIRONMENT POSED BY THE RELEASE:

This site has a known release of Lead in groundwater at levels exceeding the reportable quantity. No human exposure via drinking water is suspected from this release. The nearest drinking water well is less than 0.5 miles from the area affected by the release.

This site has a known release of Lead in soil at levels exceeding the reportable quantity. This site has unlimited access. The nearest resident individual is between 301 and 1000 feet from the area affected by the release.

Substance Name	GW Soil	Substance Name	GW Soil
Arsenic	<b>V</b>	Cadmium	<b>~</b>
Lead	<b>✓</b>		

SITE NAME: Avery Dennison LOCATION: 4350 Avery Drive

Flowery Branch, Hall County, GA 30542

Latitude 34 ° 11 ' 58 " N Longitude 83 ° 53 ' 58 " W

ACREAGE PARCEL NUMBER

38.09

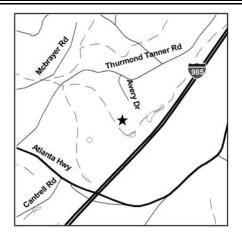
DATE LISTED

9/14/1999

LAST KNOWN PROPERTY OWNER:

08073 000003D

AD Capital Partners LLC 800 Georgia Avenue Gainesville, GA 30501



## STATUS OF CLEANUP ACTIVITIES:

Cleanup activities are being conducted for source materials, soil, and groundwater.

CLEANUP PRIORITY: The Director has designated this site as a Class V

#### GA EPD DIRECTOR'S DETERMINATION REGARDING CORRECTIVE ACTION:

The Director has determined that this site requires corrective action.

# REGULATED SUBSTANCES RELEASED, AND THREATS TO HUMAN HEALTH AND ENVIRONMENT POSED BY THE RELEASE:

This site has a known release of 1,1-Dichloroethene in groundwater at levels exceeding the reportable quantity. No human exposure via drinking water is suspected from this release. The nearest drinking water well is between 0.5 and 1 miles from the area affected by the release.

Substance Name	GW Soil	Substance Name	GW Soil
1,1,1-Trichloroethane	<b>✓</b> ✓	1,1-Dichloroethane	<b>✓</b> □
1,1-Dichloroethene	<b>✓</b> □	1,4-Dioxane	<b>✓ ✓</b>
Acetone		Carbon disulfide	
Carbon tetrachloride	<b>✓</b> □	Chloroethane	
Dichloromethane		Toluene	<b>✓</b> □
Vinyl chloride	<b>✓</b> □		
			<u> </u>

SITE NAME: Abercorn & Largo Development

2-0755-10-01

LOCATION: 11509 Abercorn St.

Savannah, Chatham County, GA 31419

Latitude 31 ° 58 ' 52 " N Longitude 81 ° 08 ' 58 " W

ACREAGE PARCEL NUMBER

DATE LISTED

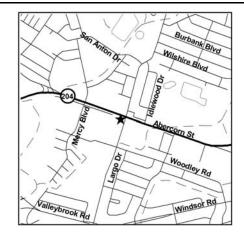
9/8/1999

LAST KNOWN PROPERTY OWNER:

Walgreen Co. PO Box 901

1.499

Deerfield, II 60015



## STATUS OF CLEANUP ACTIVITIES:

Hazardous Site Response Act cleanup levels have been met for source materials and soil. Cleanup activities are being conducted for groundwater.

CLEANUP PRIORITY: The Director has designated this site as a Class I

## GA EPD DIRECTOR'S DETERMINATION REGARDING CORRECTIVE ACTION:

The Director has determined that this site requires corrective action.

# REGULATED SUBSTANCES RELEASED, AND THREATS TO HUMAN HEALTH AND ENVIRONMENT POSED BY THE RELEASE:

This site has a known release of Tetrachloroethene in groundwater at levels exceeding the reportable quantity. No human exposure via drinking water is suspected from this release. The nearest drinking water well is between 0.5 and 1 miles from the area affected by the release.

Substance Name	GW Soil	Substance Name	GW Soil
Cis-1,2-Dichloroethene	<b>✓</b> ✓	Tetrachloroethene	<b>V V</b>
trans-1,2-Dichloroethene	<b>✓</b>	Trichloroethene	<b>✓ ✓</b>
Vinyl chloride	<b>✓</b>		

SITE NAME: Pavilion Cleaners, Riverdale Mall

**LOCATION:** 286 Hwy. 138

Riverdale, Clayton County, GA 30274

Latitude 33 ° 32 ' 34 " N Longitude 84 ° 24 ' 06 " W

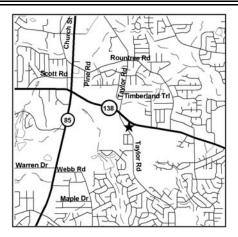
ACREAGE PARCEL NUMBER

DATE LISTED

7.242 13203D C003 10/5/1999

#### LAST KNOWN PROPERTY OWNER:

Frank B. Flanders, Jr. et al 448 Lees Lake Road Fayetteville, GA 30214



## STATUS OF CLEANUP ACTIVITIES:

Hazardous Site Response Act cleanup levels have been met for source materials and soil. Cleanup activities are being conducted for groundwater.

CLEANUP PRIORITY: The Director has designated this site as a Class V

## GA EPD DIRECTOR'S DETERMINATION REGARDING CORRECTIVE ACTION:

The Director has determined that this site requires corrective action.

# REGULATED SUBSTANCES RELEASED, AND THREATS TO HUMAN HEALTH AND ENVIRONMENT POSED BY THE RELEASE:

This site has a known release of Tetrachloroethene in groundwater at levels exceeding the reportable quantity. No human exposure via drinking water is suspected from this release. The nearest drinking water well is between 0.5 and 1 miles from the area affected by the release.

Substance Name	GW Soil	Substance Name	GW Soil
Dichlorobromomethane		Methyl chloride	
Tetrachloroethene	<b>✓</b>		
			_

SITE NAME: Brown Steel Contractors - Broad Street Facility

**LOCATION:** 57 East Broad Street

Newnan, Coweta County, GA 30263

Latitude 33 ° 22 ' 24 " N Longitude 84 ° 47 ' 51 " W

ACREAGE PARCEL NUMBER

DATE LISTED

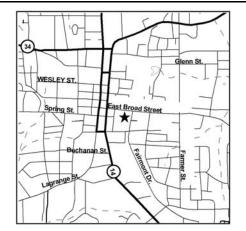
10/15/1999

LAST KNOWN PROPERTY OWNER:

N04 0010 006

Broad Street Forum Inc. 57 East Broad St. Newnan, GA 30263

5.5



## STATUS OF CLEANUP ACTIVITIES:

Cleanup activities are being conducted for source materials, soil, and groundwater.

CLEANUP PRIORITY: The Director has designated this site as a Class II

GA EPD DIRECTOR'S DETERMINATION REGARDING CORRECTIVE ACTION:

Pending

# REGULATED SUBSTANCES RELEASED, AND THREATS TO HUMAN HEALTH AND ENVIRONMENT POSED BY THE RELEASE:

This site has a known release of Benzo(a)pyrene in soil at levels exceeding the reportable quantity. This site has unlimited access. The nearest resident individual is between 301 and 1000 feet from the area affected by the release.

Substance Name	GW Soil	Substance Name	GW Soil
1,1,1-Trichloroethane		1,1-Dichloroethene	
Anthracene		Aroclor 1254	
Arsenic		Barium	
Benzo(a)anthracene		Benzo(a)pyrene	
Benzo(b)fluoranthene		Benzo(k)fluoranthene	
bis(2-Ethylhexyl) phthalate		Cadmium	
Carbon disulfide		Chrysene	
Ethylbenzene		Fluoranthene	ightharpoons
Lead		Naphthalene	
p-Cresol		Pentachlorophenol	<b>✓</b>
Phenanthrene		Phenol	$\checkmark$
Silver		Tetrachloroethene	<b>✓</b> □
Trichloroethene		Xylenes	<b>✓</b>

SITE NAME: STSE, Inc.

**LOCATION:** 1900 Second Street

Brunswick, Glynn County, GA 31520

Latitude 31 ° 10 ' 29 " N Longitude 81 ° 29 ' 28 " W

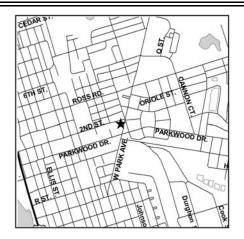
ACREAGE PARCEL NUMBER

DATE LISTED

12 01-5878 10/15/1999

#### LAST KNOWN PROPERTY OWNER:

STSE, Inc. c/o Mr. Dennard; Nigtingale, Lyles, Dennard & Carmichael 1528 Ellis Street Brunswick, GA 31521



#### STATUS OF CLEANUP ACTIVITIES:

Cleanup activities are being conducted for source materials, soil, and groundwater.

CLEANUP PRIORITY: The Director has designated this site as a Class II

## GA EPD DIRECTOR'S DETERMINATION REGARDING CORRECTIVE ACTION:

Pending

# REGULATED SUBSTANCES RELEASED, AND THREATS TO HUMAN HEALTH AND ENVIRONMENT POSED BY THE RELEASE:

This site has a known release of Benzene in groundwater at levels exceeding the reportable quantity. No human exposure via drinking water is suspected from this release. The nearest drinking water well is between 0.5 and 1 miles from the area affected by the release.

Substance Name	GW Soil	Substance Name	GW Soil
Benzene	<b>V</b>	Cis-1,2-Dichloroethene	
Trichloroethene	<b>✓</b>		
	·	<u> </u>	<u> </u>

SITE NAME: Central of Georgia Railroad Company - Battlefield Park

LOCATION: 650 W. Jones St.

Savannah, Chatham County, GA 31401

Latitude 32 ° 04 ' 33 " N Longitude 81 ° 06 ' 00 " W

ACREAGE PARCEL NUMBER

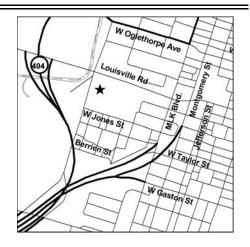
**DATE LISTED** 11/12/1999

2-0031-46-001A 11/12/199

#### LAST KNOWN PROPERTY OWNER:

City of Savannah P.O. Box 1027 Savannah, GA 31402

5.99



#### STATUS OF CLEANUP ACTIVITIES:

Hazardous Site Response Act cleanup levels have been met for source materials and soil. Cleanup activities are being conducted for groundwater.

CLEANUP PRIORITY: The Director has designated this site as a Class II

## GA EPD DIRECTOR'S DETERMINATION REGARDING CORRECTIVE ACTION:

Pending

# REGULATED SUBSTANCES RELEASED, AND THREATS TO HUMAN HEALTH AND ENVIRONMENT POSED BY THE RELEASE:

This site has a known release of Lead in groundwater at levels exceeding the reportable quantity. No human exposure via drinking water is suspected from this release. The nearest drinking water well is less than 0.5 miles from the area affected by the release.

Substance Name	GW Soil	Substance Name	GW Soil
Arsenic	<b>V V</b>	Lead	✓ ✓

SITE NAME: Southern Motors of Savannah, Inc.

**LOCATION:** 10300 Abercorn Extension

Savannah, Chatham County, GA 31402

Latitude 31 ° 59 ' 23 " N Longitude 81 ° 07 ' 47 " W

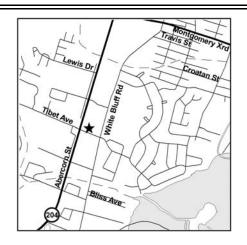
ACREAGE PARCEL NUMBER

**DATE LISTED** 12/10/1999 12/10/1999

2.57 2-0647-01-006 1.84 2-0647-01-005

### LAST KNOWN PROPERTY OWNER:

Southern Motors of Savannah Inc 10300 Abercorn Ext. Savannah, GA 31402



#### STATUS OF CLEANUP ACTIVITIES:

Cleanup activities are being conducted for source materials, soil, and groundwater.

CLEANUP PRIORITY: The Director has designated this site as a Class V

#### GA EPD DIRECTOR'S DETERMINATION REGARDING CORRECTIVE ACTION:

The Director has determined that this site requires corrective action.

# REGULATED SUBSTANCES RELEASED, AND THREATS TO HUMAN HEALTH AND ENVIRONMENT POSED BY THE RELEASE:

This site has a known release of Tetrachloroethene in groundwater at levels exceeding the reportable quantity. No human exposure via drinking water is suspected from this release. The nearest drinking water well is between 0.5 and 1 miles from the area affected by the release.

Substance Name	GW Soil	Substance Name	GW Soil
Benzene		Cis-1,2-Dichloroethene	
Naphthalene		Tetrachloroethene	
Toluene	<b>~</b>	Trichloroethene	<b>V</b>
Vinyl chloride	<b>✓</b>		

**SITE NAME:** Old National Shopping Center

13-125-LL075-6

LOCATION: 2555 Flat Shoals Road

College Park, Fulton County, GA 30349

Latitude 33 ° 35 ' 22 " N Longitude 84 ° 28 ' 15 " W

ACREAGE PARCEL NUMBER

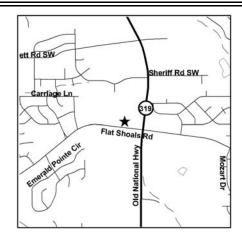
14.33

DATE LISTED

12/7/1999

LAST KNOWN PROPERTY OWNER:

Main Street South Fulton, LLC 5025-M Winters Chapel Road Atlanta, GA 30360



## STATUS OF CLEANUP ACTIVITIES:

Cleanup activities are being conducted for source materials, soil, and groundwater.

CLEANUP PRIORITY: The Director has designated this site as a Class V

#### GA EPD DIRECTOR'S DETERMINATION REGARDING CORRECTIVE ACTION:

The Director has determined that this site requires corrective action.

# REGULATED SUBSTANCES RELEASED, AND THREATS TO HUMAN HEALTH AND ENVIRONMENT POSED BY THE RELEASE:

This site has a known release of Tetrachloroethene in groundwater at levels exceeding the reportable quantity. No human exposure via drinking water is suspected from this release. The nearest drinking water well is between 0.5 and 1 miles from the area affected by the release.

Substance Name	GW Soil	Substance Name	GW Soil
Cis-1,2-Dichloroethene		Tetrachloroethene	<b>✓ ✓</b>
Trichloroethene			

SITE NAME: Trent Tube Division LOCATION: 141 Hammond Street

Carrollton, Carroll County, GA 30117

Latitude  $33^{\circ}35'24"N$  Longitude  $85^{\circ}05'39"W$ 

ACREAGE PARCEL NUMBER

36.25

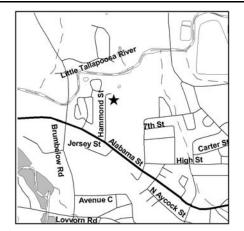
DATE LISTED

2/15/2000

#### LAST KNOWN PROPERTY OWNER:

BoMetals, Inc./BTR Properties, LLC 141 Hammond Street Carrollton, GA 30117

C02-043-0003



#### STATUS OF CLEANUP ACTIVITIES:

Hazardous Site Response Act cleanup levels have been met for source materials and soil. Cleanup activities are being conducted for groundwater.

CLEANUP PRIORITY: The Director has designated this site as a Class II

## GA EPD DIRECTOR'S DETERMINATION REGARDING CORRECTIVE ACTION:

Pending

# REGULATED SUBSTANCES RELEASED, AND THREATS TO HUMAN HEALTH AND ENVIRONMENT POSED BY THE RELEASE:

This site has a known release of Nickel in groundwater at levels exceeding the reportable quantity. No human exposure via drinking water is suspected from this release. The nearest drinking water well is between 0.5 and 1 miles from the area affected by the release.

Substance Name	GW Soil	Substance Name	GW Soil
Barium		Benzene	
Chromium	<b>✓ ✓</b>	Hydrofluoric acid	
Mercury	<b>✓</b> □	Nickel	
Nitric acid	<b>✓</b>	Toluene	
Trichloroethene	<b>✓</b> □		

SITE NAME: CSXT Depriest Signal Shop

**LOCATION:** 641 East Liberty

Savannah, Chatham County, GA 31401

Latitude 32 ° 04 ' 06 " N Longitude 81 ° 05 ' 06 " W

ACREAGE PARCEL NUMBER

DATE LISTED

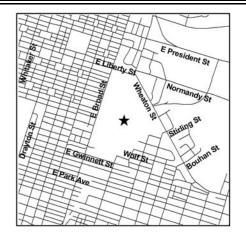
2/10/2000

LAST KNOWN PROPERTY OWNER:

2-0033-12-001

CSX Transportation, Inc. 500 Water Street
Jacksonville, FL 32202

13.37



## STATUS OF CLEANUP ACTIVITIES:

Cleanup activities are being conducted for source materials, soil, and groundwater.

CLEANUP PRIORITY: The Director has designated this site as a Class V

#### GA EPD DIRECTOR'S DETERMINATION REGARDING CORRECTIVE ACTION:

The Director has determined that this site requires corrective action.

# REGULATED SUBSTANCES RELEASED, AND THREATS TO HUMAN HEALTH AND ENVIRONMENT POSED BY THE RELEASE:

This site has a release of Lead that exceeds a reportable quantity because it has the potential to contaminate groundwater. The nearest drinking water well is between 0.5 and 1 miles from the area affected by the release. This site has a known release of Lead in soil at levels exceeding the reportable quantity. This site has limited access. The nearest resident individual is between 301 and 1000 feet from the area affected by the release.

Substance Name	GW Soi	I Substance Name	GW Soil
Antimony		Arsenic	
Barium		Benzo(a)pyrene	
Benzo(a)pyrene		Benzo(b)fluoranthene	
Benzo(k)fluoranthene		Cadmium	
Chromium		Chrysene	
Lead		Naphthalene	
Silver			

SITE NAME: Dettelbach Pesticide Warehouse Site

**LOCATION:** 1251 Park Avenue

Atlanta, Dekalb County, GA 30319

Latitude 33 ° 51 ' 44 " N Longitude 84 ° 20 ' 15 " W

ACREAGE PARCEL NUMBER

1.1

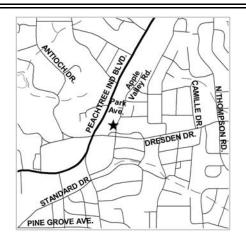
DATE LISTED

2/14/2000



1824105016

Rollins Continental, Inc. c/o Gary Rogers, Environmental Manager 2170 Piedmont Road, NE Atlanta, GA 30324



EPD received notification of a release to the following property(s), and determined on the indicated date that the property should be sublisted as part of this site.

PARCEL NAME ACREAGE PARCEL NUMBER DATE LISTED

Apple Valley Associates

1.8 D18-LL-241 Parcels 3, 5, 7, 1

2/28/2000

#### STATUS OF CLEANUP ACTIVITIES:

Cleanup activities are being conducted for source materials, soil, and groundwater.

CLEANUP PRIORITY: The Director has designated this site as a Class V

#### GA EPD DIRECTOR'S DETERMINATION REGARDING CORRECTIVE ACTION:

The Director has determined that this site requires corrective action.

# REGULATED SUBSTANCES RELEASED, AND THREATS TO HUMAN HEALTH AND ENVIRONMENT POSED BY THE RELEASE:

This site has a known release of Dieldrin in soil at levels exceeding the reportable quantity. This site has unlimited access. The nearest resident individual is between 301 and 1000 feet from the area affected by the release.

Substance Name	GW Soil	Substance Name	GW Soil
Aldrin		Chlordane	
DDD		Dieldrin	
Heptachlor		Heptachlor epoxide	

SITE NAME: Legion Industries 370 Mills Road LOCATION:

Waynesboro, Burke County, GA 30830

Latitude  $33^{\circ}06'07"N$ Longitude 82 ° 00 ' 27 " W

PARCEL NUMBER **ACREAGE** 

**DATE LISTED** 

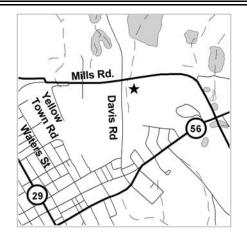
3/14/2000

073 022 LAST KNOWN PROPERTY OWNER:

> 370 Mills Road, Inc. P. O. Box 728

10.54

Waynesboro, GA 30830-0728



## STATUS OF CLEANUP ACTIVITIES:

Cleanup activities are being conducted for source materials, soil, and groundwater.

CLEANUP PRIORITY: The Director has designated this site as a Class V

#### GA EPD DIRECTOR'S DETERMINATION REGARDING CORRECTIVE ACTION:

The Director has determined that this site requires corrective action.

### REGULATED SUBSTANCES RELEASED, AND THREATS TO HUMAN HEALTH AND ENVIRONMENT POSED BY THE RELEASE:

This site has a known release of Vinyl chloride in groundwater at levels exceeding the reportable quantity. No human exposure via drinking water is suspected from this release. The nearest drinking water well is between 0.5 and 1 miles from the area affected by the release.

This site has a suspected release of Vinyl chloride in soil at levels exceeding the reportable quantity. This site has unlimited access. The nearest resident individual is between 1001 and 3000 feet from the area affected by the release.

Substance Name	GW Soil	Substance Name	GW Soil
1,1-Dichloroethane		1,1-Dichloroethene	<b>✓</b>
1,2,4-Trichlorobenzene		1,2-Dichlorobenzene	
Aldrin		alpha-Benzenehexachloride	<b>✓</b>
Barium		Benzene	
beta-Benzenehexachloride	<b>✓</b> ✓	Chlordane	<b>✓</b>
Chlorobenzene		Chlorobenzene	
Chromium		Cis-1,2-Dichloroethene	<b>✓</b>
Cumene		DDD	
DDE		DDT	<b>✓</b>
delta-Benzenehexachloride	<b>✓</b> ✓	Dichlorobenzene, N.O.S.	<b>✓</b>
Dichloromethane		Dieldrin	
Endrin		Ethylbenzene	
Heptachlor		Heptachlor epoxide	
Lead		Lindane	<b>✓</b>
p-Dichlorobenzene		Tetrachloroethene	<b>✓</b>
Toluene		Toxaphene	<b>✓</b>
trans-1,2-Dichloroethene		Trichloroethene	<b>✓</b>
Vinyl chloride		Xylenes	<b>✓ ✓</b>

SITE NAME: Cherokee Shopping Center LOCATION: 1966 Kissingbower Road

Augusta, Richmond County, GA 30904

Latitude 33 ° 26 ' 24 " N Longitude 82 ° 01 ' 26 " W

ACREAGE PARCEL NUMBER

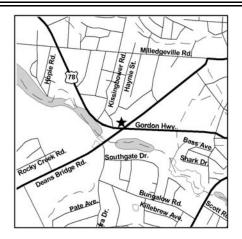
3.81

DATE LISTED

086-1-056-00-0 4/21/2000

## LAST KNOWN PROPERTY OWNER:

Cherokee Property Partners, LLC P.O. Box 14670 Savannah, GA 31416



## STATUS OF CLEANUP ACTIVITIES:

Cleanup activities are being conducted for source materials, soil, and groundwater.

CLEANUP PRIORITY: The Director has designated this site as a Class II

#### GA EPD DIRECTOR'S DETERMINATION REGARDING CORRECTIVE ACTION:

Pending

# REGULATED SUBSTANCES RELEASED, AND THREATS TO HUMAN HEALTH AND ENVIRONMENT POSED BY THE RELEASE:

This site has a known release of Vinyl chloride in groundwater at levels exceeding the reportable quantity. No human exposure via drinking water is suspected from this release. The nearest drinking water well is between 1 and 2 miles from the area affected by the release.

Substance Name	GW Soil	Substance Name	GW Soil
1,1-Dichloroethene	<b>✓</b>	Carbon disulfide	<b>✓</b> □
Chloroform	<b>✓</b>	Cis-1,2-Dichloroethene	
Tetrachloroethene	<b>✓</b>	trans-1,2-Dichloroethene	
Trichloroethene	<b>✓</b>	Vinyl chloride	<b>✓</b>

SITE NAME: Washington Manufacturing Company

**LOCATION:** 308 East Montgomery Street

Tennille, Washington County, GA 31089

Latitude 32 ° 56 ' 33 " N Longitude 82 ° 48 ' 18 " W

ACREAGE PARCEL NUMBER

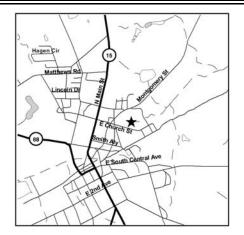
DATE LISTED

8.6 T11 012

5/5/2000

#### LAST KNOWN PROPERTY OWNER:

The Estate of Willie L. Langham c/o Ms. Beatrice Howell, Executrix 202 Thomas Drive, Eatonton, GA 31024



## STATUS OF CLEANUP ACTIVITIES:

Cleanup activities are being conducted for source materials, soil, and groundwater.

CLEANUP PRIORITY: The Director has designated this site as a Class I

#### GA EPD DIRECTOR'S DETERMINATION REGARDING CORRECTIVE ACTION:

The Director has determined that this site requires corrective action.

# REGULATED SUBSTANCES RELEASED, AND THREATS TO HUMAN HEALTH AND ENVIRONMENT POSED BY THE RELEASE:

This site has a known release of Lead in groundwater at levels exceeding the reportable quantity. No human exposure via drinking water is suspected from this release. The nearest drinking water well is less than 0.5 miles from the area affected by the release.

This site has a known release of Lead in soil at levels exceeding the reportable quantity. This site has limited access. The nearest resident individual is less than 300 feet from the area affected by the release.

Substance Name	GW Soil	Substance Name	GW Soil
Aroclor 1260		Arsenic	
Barium		Benzo(a)anthracene	
Benzo(a)anthracene		Benzo(a)pyrene	
Benzo(b)fluoranthene		Cadmium	
Chromium		Fluoranthene	
Lead	<b>✓</b>	Naphthalene	
Nickel		Pyrene	
Pyrene		Selenium	

**SITE NAME:** St. Regis Wood Treating Site (Former)

**LOCATION:** GA Hwy. 94

Fargo, Clinch County, GA 31631

Latitude 30 ° 41 ' 06 " N Longitude 82 ° 33 ' 54 " W

ACREAGE PARCEL NUMBER

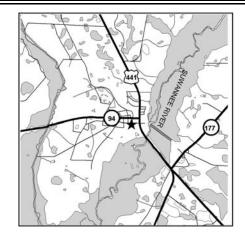
DATE LISTED

1.11 F03 005C

6/5/2000

#### LAST KNOWN PROPERTY OWNER:

International Paper P.O. Box 2118 Memphis, TN 38101-2118



### STATUS OF CLEANUP ACTIVITIES:

Hazardous Site Response Act cleanup levels have been met for source materials, soil, and groundwater through institutional and engineering controls to eliminate or reduce present and future threats to human health and the environment.

CLEANUP PRIORITY: The Director has designated this site as a Class III

#### GA EPD DIRECTOR'S DETERMINATION REGARDING CORRECTIVE ACTION:

The Director has determined that this site requires corrective action.

# REGULATED SUBSTANCES RELEASED, AND THREATS TO HUMAN HEALTH AND ENVIRONMENT POSED BY THE RELEASE:

This site has a known release of Pentachlorophenol in groundwater at levels exceeding the reportable quantity. No human exposure via drinking water is suspected from this release. The nearest drinking water well is less than 0.5 miles from the area affected by the release.

This site has a known release of Pentachlorophenol in soil at levels exceeding the reportable quantity. This site has unlimited access. The nearest resident individual is between 301 and 1000 feet from the area affected by the release.

Substance Name	GW Soil	Substance Name	GW Soil
1,2-Dichlorobenzene		Acenaphthene	
Benzene	<b>✓</b>	Chrysene	
Ethylbenzene	<b>✓</b>	Fluorene	
Naphthalene		Pentachlorophenol	
Phenanthrene		Pyrene	
Toluene	<b>✓</b>	Xylenes	<b>✓</b>

SITE NAME: Liberty Oil and Refining 312 East Yount Street

Moultrie, Colquitt County, GA 31768

Latitude 31 ° 07 ' 53 " N Longitude 83 ° 42 ' 18 " W

ACREAGE PARCEL NUMBER

4

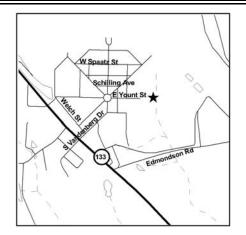
DATE LISTED

5/11/2000

#### LAST KNOWN PROPERTY OWNER:

M009 005

The Estate of Frances P. Toole 508 Aumond Road Augusta, GA 30909



## STATUS OF CLEANUP ACTIVITIES:

Cleanup activities are being conducted for source materials and soil. Investigations are being conducted to determine how much cleanup is necessary for groundwater.

CLEANUP PRIORITY: The Director has designated this site as a Class II

## GA EPD DIRECTOR'S DETERMINATION REGARDING CORRECTIVE ACTION:

Pending

# REGULATED SUBSTANCES RELEASED, AND THREATS TO HUMAN HEALTH AND ENVIRONMENT POSED BY THE RELEASE:

This site has a suspected release of Carbon disulfide in groundwater at levels exceeding the reportable quantity. No human exposure via drinking water is suspected from this release. The nearest drinking water well is less than 0.5 miles from the area affected by the release.

Substance Name	GW Soil	Substance Name	GW Soil
1,1-Dichloroethane	<b>✓</b>	1,1-Dichloroethene	
1,2-Dichloroethane		Benzene	
Carbon disulfide	<b>✓</b>	Cis-1,2-Dichloroethene	
Ethylbenzene		m-Xylene	
o-Xylene		p-Xylene	
Tetrachloroethene		Toluene	
Vinyl chloride	✓		

SITE NAME: Coastal Plains Treating Company

LOCATION: 812 E. Golden Road

Tifton, Tift County, GA 31794

Latitude 31 ° 25 ' 48 " N Longitude 83 ° 30 ' 14 " W

ACREAGE PARCEL NUMBER

DATE LISTED

6/23/2001



T061 012

Mr. George Sumner, Jr. 1508 W Golden Road Tifton, GA 31793

10.07



## STATUS OF CLEANUP ACTIVITIES:

Investigations are being conducted to determine how much cleanup is necessary for source materials, soil, and groundwater.

CLEANUP PRIORITY: The Director has designated this site as a Class II

## GA EPD DIRECTOR'S DETERMINATION REGARDING CORRECTIVE ACTION:

Pending

# REGULATED SUBSTANCES RELEASED, AND THREATS TO HUMAN HEALTH AND ENVIRONMENT POSED BY THE RELEASE:

This site has a known release of 2,4-Dichlorophenol in groundwater at levels exceeding the reportable quantity. No human exposure via drinking water is suspected from this release. The nearest drinking water well is less than 0.5 miles from the area affected by the release.

Substance Name	GW Soil	Substance Name	GW Soil
1,2,4-Trichlorobenzene		2,4-Dichlorophenol	<b>✓</b> □
2,4-Dimethylphenol		2-Chloronaphthalene	
Acenaphthene		Acenaphthylene	<b>✓</b> □
Anthracene		Arsenic	
Barium		Cadmium	
Chromium		Copper	
Dibutyl phthalate		Dioxin	
Fluoranthene		Fluorene	
Lead		Naphthalene	
o-Cresol		p-Cresol	
Pentachlorophenol		Phenanthrene	
Pyrene	<b>✓</b>		

SITE NAME: Del Cook Lumber Company

LOCATION: West 9th Street

Adel, Cook County, GA 31610

Latitude 31 ° 07 ' 41 " N Longitude 83 ° 25 ' 42 " W

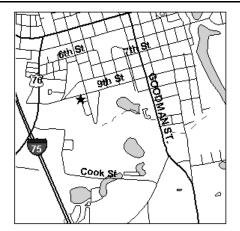
ACREAGE PARCEL NUMBER

86.38 0040D-004

9/19/2000

#### LAST KNOWN PROPERTY OWNER:

Del Cook Lumber Company 4370 Peachtree Road NE, 5th Floor Atlanta, GA 30319



### STATUS OF CLEANUP ACTIVITIES:

Hazardous Site Response Act cleanup levels have been met for source materials and soil. Cleanup activities are being conducted for groundwater.

CLEANUP PRIORITY: The Director has designated this site as a Class I

### GA EPD DIRECTOR'S DETERMINATION REGARDING CORRECTIVE ACTION:

The Director has determined that this site requires corrective action.

# REGULATED SUBSTANCES RELEASED, AND THREATS TO HUMAN HEALTH AND ENVIRONMENT POSED BY THE RELEASE:

This site has a known release of Pentachlorophenol in groundwater at levels exceeding the reportable quantity. No human exposure via drinking water is suspected from this release. The nearest drinking water well is between 0.5 and 1 miles from the area affected by the release.

Substance Name	GW Soil	Substance Name	GW Soil
Acetone		Benzene	<b>✓</b> □
Benzoic acid		Naphthalene	
Pentachlorophenol		Phenol	
Toluene	<b>~</b>		

SITE NAME: One Hour Martinizing 2070 Beaver Ruin Road LOCATION:

Norcross, Gwinnett County, GA 30071

Latitude 33 ° 56 ' 24 " N Longitude 84 ° 10 ' 48 " W

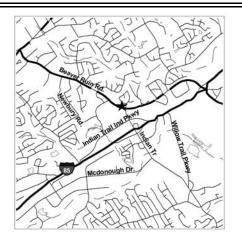
PARCEL NUMBER **ACREAGE** 

1

**DATE LISTED** 6213023 9/25/2000

#### LAST KNOWN PROPERTY OWNER:

RS Beaver Ruin Center, LLC 5995 Nelson Road Longmont, CO 80503



EPD received notification of a release to the following property(s), and determined on the indicated date that the property should be sublisted as part of this site.

ACREAGE PARCEL NUMBER **PARCEL NAME** DATE LISTED

Vacant Lot - 2078 Beaver Ruin Road

1.23 6213078

9/25/2000

STATUS OF CLEANUP ACTIVITIES:

Investigations are being conducted to determine how much cleanup is necessary for source materials, soil, and groundwater.

CLEANUP PRIORITY: The Director has designated this site as a Class II

## GA EPD DIRECTOR'S DETERMINATION REGARDING CORRECTIVE ACTION:

Pending

## REGULATED SUBSTANCES RELEASED, AND THREATS TO HUMAN HEALTH AND ENVIRONMENT POSED BY THE RELEASE:

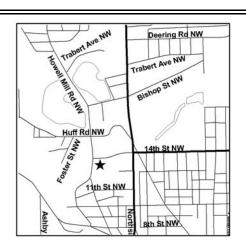
This site has a known release of Tetrachloroethene in groundwater at levels exceeding the reportable quantity. No human exposure via drinking water is suspected from this release. The nearest drinking water well is between 0.5 and 1 miles from the area affected by the release.

Substance Name	GW Soil Substance Name	GW Soil
Tetrachloroethene		

SITE NAME: Welcome Years, Inc. LOCATION: 1115 Howell Mill Road

Atlanta, Fulton County, GA 30318

	Latitude 33 47 06 N	Longitude 84 ° 24 ' 38 " W
ACREAGE	PARCEL NUMBER	DATE LISTED
0.2445	17-0150-0009-061-5	9/18/2000
0.8923	17-0150-0009-014-4	9/18/2000
0.905	17-0150-0009-071-4	9/18/2000
5.29	17-0150-0009-076-3	9/18/2000
0.7025	17-0150-0009-062-3	9/18/2000
1045	17-0150-0009-013-6	9/18/2000
3.21	17-0150-0009-064-9	9/18/2000



#### LAST KNOWN PROPERTY OWNER:

VLP2, LLC / c/o Anthony J. Zivalich, Jr. 213 Lyman Hall Atlanta, GA 30332-0257

## STATUS OF CLEANUP ACTIVITIES:

Cleanup activities are being conducted for source materials, soil, and groundwater.

CLEANUP PRIORITY: The Director has designated this site as a Class V

### GA EPD DIRECTOR'S DETERMINATION REGARDING CORRECTIVE ACTION:

The Director has determined that this site requires corrective action.

# REGULATED SUBSTANCES RELEASED, AND THREATS TO HUMAN HEALTH AND ENVIRONMENT POSED BY THE RELEASE:

This site has a known release of Lead in soil at levels exceeding the reportable quantity. This site has limited access. The nearest resident individual is between 301 and 1000 feet from the area affected by the release.

Substance Name	GW Soil	Substance Name	GW Soil
Arsenic		Barium	
Benzene		Cadmium	
Chromium		Ethylbenzene	
Lead		Naphthalene	
Tetrachloroethene	<b>~</b>	Toluene	
Xylenes	<b>✓</b>		

SITE NAME: Spalding Corners Shopping Center

06-0313 LL-009-1

**LOCATION:** 7700 Spalding Drive

Norcross, Fulton County, GA 30092

Latitude 33 ° 58 ' 03 " N Longitude 84 ° 15 ' 40 " W

ACREAGE PARCEL NUMBER

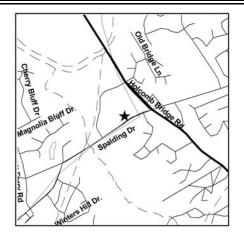
8.63

DATE LISTED

12/18/2000

#### LAST KNOWN PROPERTY OWNER:

Selig Enterprises, Inc. 1100 Spring Street, NW, Suite 550 Atlanta, GA 30309-2848



EPD received notification of a release to the following property(s), and determined on the indicated date that the property should be sublisted as part of this site.

PARCEL NAME ACREAGE PARCEL NUMBER DATE LISTED

Dunwoody Place Venture LLC (Jim Cowart Inc.)

6.68 06-0313-LL-034-9 4/12/2001

#### STATUS OF CLEANUP ACTIVITIES:

Hazardous Site Response Act cleanup levels have been met for source materials and soil. Cleanup activities are being conducted for groundwater.

CLEANUP PRIORITY: The Director has designated this site as a Class V

#### GA EPD DIRECTOR'S DETERMINATION REGARDING CORRECTIVE ACTION:

The Director has determined that this site requires corrective action.

# REGULATED SUBSTANCES RELEASED, AND THREATS TO HUMAN HEALTH AND ENVIRONMENT POSED BY THE RELEASE:

This site has a known release of Tetrachloroethene in groundwater at levels exceeding the reportable quantity. No human exposure via drinking water is suspected from this release. The nearest drinking water well is between 0.5 and 1 miles from the area affected by the release.

Substance Name	GW Soil	Substance Name	GW Soil
Chloroform	<b>✓</b>	Cis-1,2-Dichloroethene	
Tetrachloroethene	<b>✓</b>	Trichloroethene	<b>✓</b> □

SITE NAME: K & D Cleaners LOCATION: 2114 Lumpkin Road

Augusta, Richmond County, GA 30906

Latitude  $33^{\circ} 25' 07" N$  Longitude  $82^{\circ} 01' 27" W$ 

ACREAGE PARCEL NUMBER

DATE LISTED

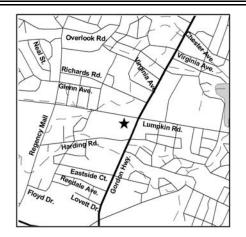
12/15/2000

LAST KNOWN PROPERTY OWNER:

110-1-028-01-0

Margaret Richards 2712 Fleming Drive Augusta, GA 30906

0.18



## STATUS OF CLEANUP ACTIVITIES:

Investigations are being conducted to determine how much cleanup is necessary for source materials, soil, and groundwater.

CLEANUP PRIORITY: The Director has designated this site as a Class II

## GA EPD DIRECTOR'S DETERMINATION REGARDING CORRECTIVE ACTION:

Pending

# REGULATED SUBSTANCES RELEASED, AND THREATS TO HUMAN HEALTH AND ENVIRONMENT POSED BY THE RELEASE:

This site has a known release of Tetrachloroethene in groundwater at levels exceeding the reportable quantity. This release has resulted in suspected human exposure.

Substance Name	GW Soil	Substance Name	GW Soil
Cis-1,2-Dichloroethene		Tetrachloroethene	<b>✓ ✓</b>
Trichloroethene	<b>✓</b> □		

**SITE NAME:** Tronox (fka Kerr McGee Pigments, Inc.)

LOCATION: 1 Kerr McGee Road

Savannah, Chatham County, GA 31402

Latitude 32 ° 05 ' 00 " N Longitude 81 ° 01 ' 21 " W

ACREAGE PARCEL NUMBER

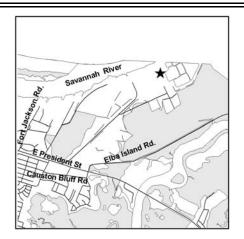
DATE LISTED

1459.74 1-0122-01-001

10/18/2000

#### LAST KNOWN PROPERTY OWNER:

Greenfield Environmental Savannah Trust 1928 Eagle Crest Drive Draper, UT 84020



## STATUS OF CLEANUP ACTIVITIES:

Cleanup activities are being conducted for source materials, soil, and groundwater.

CLEANUP PRIORITY: The Director has designated this site as a Class II

### GA EPD DIRECTOR'S DETERMINATION REGARDING CORRECTIVE ACTION:

Pending

# REGULATED SUBSTANCES RELEASED, AND THREATS TO HUMAN HEALTH AND ENVIRONMENT POSED BY THE RELEASE:

This site has a known release of Vinyl chloride in groundwater at levels exceeding the reportable quantity. No human exposure via drinking water is suspected from this release. The nearest drinking water well is between 1 and 2 miles from the area affected by the release.

Substance Name	GW Soil	Substance Name	GW Soil
1,1-Dichloroethane	<b>~</b>	1,1-Dichloroethene	<b>V</b>
Acenaphthene	<b>~</b>	Acetone	
Arsenic		Barium	
Cadmium	<b>~</b>	Chromium	
Cis-1,2-Dichloroethene	<b>~</b>	Copper	
Fluorene	<b>✓</b> □	Lead	
Naphthalene	<b>✓</b> □	Nickel	
Tetrachloroethene	<b>~</b>	trans-1,2-Dichloroethene	
Trichloroethene		Vinyl chloride	
Zinc			

SITE NAME: Bartow County - SR 294 Emerson Landfill

**LOCATION:** SR 294 (Allatoona Dam Road)

Emerson, Bartow County, GA 30137

Latitude 34 ° 08 ' 38 " N Longitude 84 ° 45 ' 46 " W

ACREAGE PARCEL NUMBER

DATE LISTED

295.31 0093-0690-001

1/24/2001

#### LAST KNOWN PROPERTY OWNER:

Bartow County 135 W. Cherokee Ave., Suite 251 Cartersville, GA 30120



## STATUS OF CLEANUP ACTIVITIES:

Cleanup activities are being conducted for source materials and groundwater.

CLEANUP PRIORITY: The Director has designated this site as a Class IV

#### GA EPD DIRECTOR'S DETERMINATION REGARDING CORRECTIVE ACTION:

The Director has determined that this site requires corrective action.

# REGULATED SUBSTANCES RELEASED, AND THREATS TO HUMAN HEALTH AND ENVIRONMENT POSED BY THE RELEASE:

This site has a known release of Vinyl chloride in groundwater at levels exceeding the reportable quantity. No human exposure via drinking water is suspected from this release. The nearest drinking water well is between 0.5 and 1 miles from the area affected by the release.

Substance Name	GW Soil	Substance Name	GW Soil
Barium	<b>~</b>	Mercury	
Vinyl chloride	<b>~</b>		

OM 0 - 11

SITE NAME: Berrien County Landfill

LOCATION: CR28 & CR48

Nashville, Berrien County, GA 31639

Latitude 31 ° 07 ' 40 " N Longitude 83 ° 14 ' 19 " W

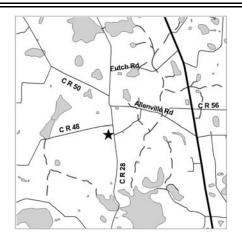
ACREAGE PARCEL NUMBER

DATE LISTED

57.13 057 31 001 1/24/2001

#### LAST KNOWN PROPERTY OWNER:

Berrien Co. Resource Recovery Dev. Authority 105 E. Washington Ave., P. O. Box 446 Nashville, GA 31639



## STATUS OF CLEANUP ACTIVITIES:

Cleanup activities are being conducted for source materials and groundwater.

CLEANUP PRIORITY: The Director has designated this site as a Class IV

#### GA EPD DIRECTOR'S DETERMINATION REGARDING CORRECTIVE ACTION:

The Director has determined that this site requires corrective action.

# REGULATED SUBSTANCES RELEASED, AND THREATS TO HUMAN HEALTH AND ENVIRONMENT POSED BY THE RELEASE:

This site has a known release of 1,1-Dichloroethane in groundwater at levels exceeding the reportable quantity. No human exposure via drinking water is suspected from this release. The nearest drinking water well is less than 0.5 miles from the area affected by the release.

CW Call

Substance Name	GW SOII	Substance Name	GW Soil
1,1-Dichloroethane	<b>✓</b>	Arsenic	
Barium	<b>✓</b>	Benzene	
Chlorobenzene	<b>✓</b>	Chloroethane	
Cis-1,2-Dichloroethene	<b>✓</b>	Lead	
p-Dichlorobenzene	<b>✓</b>	Zinc	

SITE NAME: Quitman - SR 333 Landfill

LOCATION: SR - 333

Quitman, Brooks County, GA 31643

Latitude  $30^{\circ} 45' 07"N$  Longitude  $83^{\circ} 32' 51"W$ 

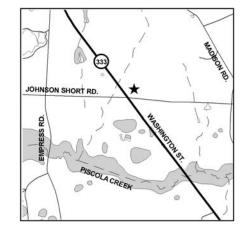
ACREAGE PARCEL NUMBER DATE LISTED

3.48 096 0001B 1/24/2001

16.5 096 0016 1/24/2001

5.5 096 0004A 1/24/2001

35 096 0003 1/24/2001



## LAST KNOWN PROPERTY OWNER:

Brooks County P. O. Box 272 Quitman, GA 31643

#### STATUS OF CLEANUP ACTIVITIES:

Cleanup activities are being conducted for source materials and groundwater.

CLEANUP PRIORITY: The Director has designated this site as a Class IV

### GA EPD DIRECTOR'S DETERMINATION REGARDING CORRECTIVE ACTION:

The Director has determined that this site requires corrective action.

# REGULATED SUBSTANCES RELEASED, AND THREATS TO HUMAN HEALTH AND ENVIRONMENT POSED BY THE RELEASE:

This site has a known release of Vinyl chloride in groundwater at levels exceeding the reportable quantity. No human exposure via drinking water is suspected from this release. The nearest drinking water well is less than 0.5 miles from the area affected by the release.

Substance Name	GW Soil	Substance Name	GW Soil
Acetone	<b>~</b>	Antimony	<b>V</b>
Barium	<b>~</b>	Benzene	<b>✓</b> □
Chlorobenzene	<b>~</b>	Chromium	
Cis-1,2-Dichloroethene	<b>~</b>	Diethyl phthalate	
Lead	<b>~</b>	Mercury	
Selenium		Tetrachloroethene	
Trichloroethene	<b>~</b>	Vinyl chloride	

SITE NAME: Bryan County - US 280 Mill Creek MSWLF

7392 E. Highway 280 LOCATION:

Pembroke, Bryan County, GA 31321

Latitude  $32^{\circ}09'12"N$ Longitude 81 ° 30 ' 35 " W

**ACREAGE** PARCEL NUMBER 0261 014

**DATE LISTED** 

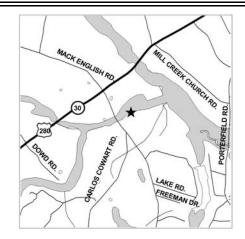
1/24/2001



**Bryan County** P. O. Box 430

26.97

Pembroke, GA 31321



## STATUS OF CLEANUP ACTIVITIES:

Cleanup activities are being conducted for source materials and groundwater.

CLEANUP PRIORITY: The Director has designated this site as a Class IV

#### GA EPD DIRECTOR'S DETERMINATION REGARDING CORRECTIVE ACTION:

The Director has determined that this site requires corrective action.

## REGULATED SUBSTANCES RELEASED, AND THREATS TO HUMAN HEALTH AND ENVIRONMENT POSED BY THE RELEASE:

This site has a known release of Lead in groundwater at levels exceeding the reportable quantity. No human exposure via drinking water is suspected from this release. The nearest drinking water well is less than 0.5 miles from the area affected by the release.

GW Soil	Substance Name	GW Soil
<b>✓</b>	Antimony	<b>✓</b>
<b>✓</b>	Cis-1,2-Dichloroethene	
<b>✓</b>	Lead	
<b>✓</b>	p-Dichlorobenzene	
<b>✓</b>		
	✓ □ ✓ □ ✓ □	✓ ☐ Antitanico Name  ✓ ☐ Cis-1,2-Dichloroethene  ✓ ☐ Lead  ✓ ☐ p-Dichlorobenzene

SITE NAME: Camden County Vacuna Road LF

LOCATION: Vacuna Road

Kingsland, Camden County, GA 31548

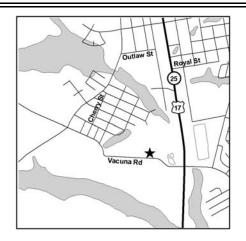
Latitude 30 ° 46 ' 52 " N Longitude 81 ° 41 ' 24 " W

ACREAGE PARCEL NUMBER

19.7 083 031A 1/24/2001

#### LAST KNOWN PROPERTY OWNER:

Camden County 200 East Fourth Street Woodbine, GA 31569



## STATUS OF CLEANUP ACTIVITIES:

Cleanup activities are being conducted for source materials and groundwater.

CLEANUP PRIORITY: The Director has designated this site as a Class IV

#### GA EPD DIRECTOR'S DETERMINATION REGARDING CORRECTIVE ACTION:

The Director has determined that this site requires corrective action.

# REGULATED SUBSTANCES RELEASED, AND THREATS TO HUMAN HEALTH AND ENVIRONMENT POSED BY THE RELEASE:

**DATE LISTED** 

This site has a known release of Vinyl chloride in groundwater at levels exceeding the reportable quantity. No human exposure via drinking water is suspected from this release. The nearest drinking water well is less than 0.5 miles from the area affected by the release.

Substance Name	GW Soil	Substance Name	GW Soil
Arsenic		Barium	
Benzene		Cadmium	
p-Dichlorobenzene		Vinyl chloride	<b>✓</b> □

SITE NAME: Carroll County / Carrollton SR 166 LF State Road 166 (Simonton Mill Road) LOCATION:

Carrollton, Carroll County, GA 30117

Latitude 33 ° 33 ' 04 " N Longitude 85 ° 09 ' 13 " W

**ACREAGE** PARCEL NUMBER

125.72

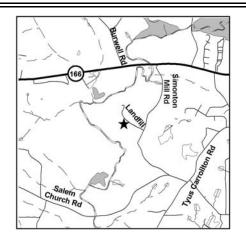
**DATE LISTED** 

1/24/2001

060-0113

LAST KNOWN PROPERTY OWNER:

Carroll County Solid Waste Management Authority 439 Simonton Mill Road Carrollton, GA 30117



#### STATUS OF CLEANUP ACTIVITIES:

Cleanup activities are being conducted for source materials and groundwater.

CLEANUP PRIORITY: The Director has designated this site as a Class IV

### GA EPD DIRECTOR'S DETERMINATION REGARDING CORRECTIVE ACTION:

The Director has determined that this site requires corrective action.

## REGULATED SUBSTANCES RELEASED, AND THREATS TO HUMAN HEALTH AND ENVIRONMENT POSED BY THE RELEASE:

This site has a known release of Cadmium in groundwater at levels exceeding the reportable quantity. No human exposure via drinking water is suspected from this release. The nearest drinking water well is between 1 and 2 miles from the area affected by the release.

Substance Name	GW Soil	Substance Name	GW Soil
1,1-Dichloroethane	<b>✓</b>	1,2-Dichloroethane	
Antimony	<b>✓</b>	Arsenic	
Barium		Benzene	
bis(2-Ethylhexyl) phthalate	<b>✓</b>	Cadmium	
Carbon disulfide	<b>✓</b>	Chlorobenzene	
Chloroethane		Cis-1,2-Dichloroethene	<b>~</b>
Cobalt {reference only, not regulated substance}		Dichlorodifluoromethane	
Dichloromethane		Mercury	
Methyl isobutyl ketone		Nickel	
p-Dichlorobenzene		Zinc	<b>✓</b> □

SITE NAME: Chatham County Landfill

**LOCATION:** Dean Forest Road

Savannah, Chatham County, GA 31405

Latitude 32 ° 03 ' 29 " N Longitude 81 ° 12 ' 53 " W

ACREAGE PARCEL NUMBER

457.3

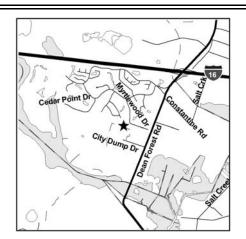
DATE LISTED

1/24/2001

LAST KNOWN PROPERTY OWNER:

City of Savannah 124 Bull Street, Suite 210, P. O. Box 8161 Savannah, GA 31412

2-0990-01-009A



## STATUS OF CLEANUP ACTIVITIES:

Cleanup activities are being conducted for source materials and groundwater.

CLEANUP PRIORITY: The Director has designated this site as a Class IV

#### GA EPD DIRECTOR'S DETERMINATION REGARDING CORRECTIVE ACTION:

The Director has determined that this site requires corrective action.

# REGULATED SUBSTANCES RELEASED, AND THREATS TO HUMAN HEALTH AND ENVIRONMENT POSED BY THE RELEASE:

This site has a known release of Cadmium in groundwater at levels exceeding the reportable quantity. No human exposure via drinking water is suspected from this release. The nearest drinking water well is less than 0.5 miles from the area affected by the release.

Substance Name	GW Soll	Substance Name	GW Soil
Antimony		Arsenic	
Barium	<b>✓</b> □	Beryllium	
Cadmium		Cobalt {reference only, not regulated substance}	
Lead	<b>~</b>	Nickel	

SITE NAME: Cherokee County - Blalock Road Landfill

LOCATION: Blalock Road

Holly Springs, Cherokee County, GA 30115

Latitude 34 ° 08 ' 56 " N Longitude 84 ° 29 ' 02 " W

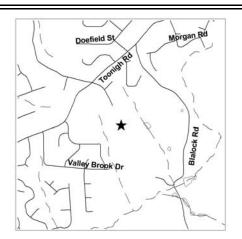
ACREAGE PARCEL NUMBER

DATE LISTED

220 15N21035 1/24/2001

#### LAST KNOWN PROPERTY OWNER:

Cherokee County 1130 Bluffs Parkway Canton, GA 30114



## STATUS OF CLEANUP ACTIVITIES:

Cleanup activities are being conducted for source materials and groundwater.

CLEANUP PRIORITY: The Director has designated this site as a Class IV

#### GA EPD DIRECTOR'S DETERMINATION REGARDING CORRECTIVE ACTION:

The Director has determined that this site requires corrective action.

# REGULATED SUBSTANCES RELEASED, AND THREATS TO HUMAN HEALTH AND ENVIRONMENT POSED BY THE RELEASE:

This site has a known release of Vinyl chloride in groundwater at levels exceeding the reportable quantity. This release has resulted in known human exposure greater than or equal to the MCL for Vinyl chloride.

Substance Name	GW SOII	Substance Name	GW Soil
1,1-Dichloroethane	<b>V</b>	1,1-Dichloroethene	
Benzene	<b>~</b>	Chloroethane	
Cis-1,2-Dichloroethene	<b>~</b>	Dichlorodifluoromethane	
Dichloromethane	<b>~</b>	Ethylbenzene	
Tetrachloroethene	<b>~</b>	Toluene	
Trichloroethene	<b>~</b> _	Trichlorofluoromethane	
Vinyl chloride		Xylenes	

SITE NAME: Coffee County Landfill

LOCATION: Landen Road (CR 129) and SR 206

Douglas, Coffee County, GA 31533

Latitude 31 ° 34 ' 21 " N Longitude 82 ° 53 ' 44 " W

ACREAGE PARCEL NUMBER

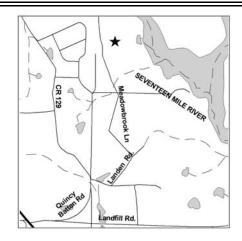
DATE LISTED

502.87 0095 072A

1/24/2001

#### LAST KNOWN PROPERTY OWNER:

Coffee County 109 S. Peterson Avenue Douglas, GA 31533



## STATUS OF CLEANUP ACTIVITIES:

Cleanup activities are being conducted for source materials and groundwater.

CLEANUP PRIORITY: The Director has designated this site as a Class IV

#### GA EPD DIRECTOR'S DETERMINATION REGARDING CORRECTIVE ACTION:

The Director has determined that this site requires corrective action.

# REGULATED SUBSTANCES RELEASED, AND THREATS TO HUMAN HEALTH AND ENVIRONMENT POSED BY THE RELEASE:

This site has a known release of Tetrachloroethene in groundwater at levels exceeding the reportable quantity. No human exposure via drinking water is suspected from this release. The nearest drinking water well is less than 0.5 miles from the area affected by the release.

Substance Name	GW Soil	Substance Name	GW Soil
1,1-Dichloroethane	<b>~</b>	Chlorobenzene	<b>~</b>
Cis-1,2-Dichloroethene	<b>~</b>	Tetrachloroethene	

SITE NAME: Columbia County - Baker Place Road MSWLF

**LOCATION:** 590 Baker Place Road

Grovetown, Columbia County, GA 30813

Latitude 33 ° 29 ' 21 " N Longitude 82 ° 13 ' 44 " W

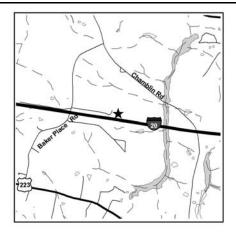
ACREAGE PARCEL NUMBER

DATE LISTED

154 051 001 1/24/2001

#### LAST KNOWN PROPERTY OWNER:

Columbia County P. O. Box 498 Evans, GA 30809



## STATUS OF CLEANUP ACTIVITIES:

Cleanup activities are being conducted for source materials and groundwater.

CLEANUP PRIORITY: The Director has designated this site as a Class IV

#### GA EPD DIRECTOR'S DETERMINATION REGARDING CORRECTIVE ACTION:

The Director has determined that this site requires corrective action.

# REGULATED SUBSTANCES RELEASED, AND THREATS TO HUMAN HEALTH AND ENVIRONMENT POSED BY THE RELEASE:

This site has a known release of Vinyl chloride in groundwater at levels exceeding the reportable quantity. No human exposure via drinking water is suspected from this release. The nearest drinking water well is between 1 and 2 miles from the area affected by the release.

Substance Name	GW Soil	Substance Name	GW Soil
1,1-Dichloroethane	<b>✓</b>	Barium	
Benzene	<b>~</b>	Cis-1,2-Dichloroethene	
Dichloromethane	<b>~</b>	Ethylbenzene	
Mercury	<b>~</b>	p-Dichlorobenzene	
Tetrachloroethene	<b>~</b>	Toluene	
Trichloroethene		Vinyl chloride	
Xylenes			

SITE NAME: Dawson County Shoal Hole Road MSWLF

LOCATION: 946 Burt Creek Road

Dawsonville, Dawson County, GA 30534

Latitude 34° 26 ' 19 " N Longitude 84° 07 ' 11 " W

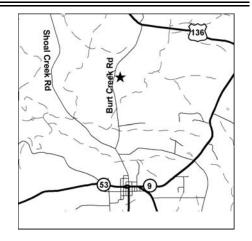
ACREAGE PARCEL NUMBER

DATE LISTED 1/24/2001 1/24/2001

33.25 092 001 002 26.92 091 057

LAST KNOWN PROPERTY OWNER:

Dawson County 78 Howard Avenue East, Suite 100 Dawsonville, GA 30534



#### STATUS OF CLEANUP ACTIVITIES:

Cleanup activities are being conducted for source materials and groundwater.

CLEANUP PRIORITY: The Director has designated this site as a Class IV

### GA EPD DIRECTOR'S DETERMINATION REGARDING CORRECTIVE ACTION:

The Director has determined that this site requires corrective action.

# REGULATED SUBSTANCES RELEASED, AND THREATS TO HUMAN HEALTH AND ENVIRONMENT POSED BY THE RELEASE:

This site has a known release of Tetrachloroethene in groundwater at levels exceeding the reportable quantity. No human exposure via drinking water is suspected from this release. The nearest drinking water well is less than 0.5 miles from the area affected by the release.

GW Soil	Substance Name	GW Soil
<b>✓</b>	Cis-1,2-Dichloroethene	
<b>✓</b>	Mercury	
<b>✓</b>	Trichloroethene	
<b>✓</b>		
	✓ □ ✓ □	Cis-1,2-Dichloroethene  Cis-1,2-Dichloroethene  Mercury  Trichloroethene

SITE NAME: Dooly County - CR 101 MSWLF

CR 101 LOCATION:

Vienna, Dooly County, GA 31092

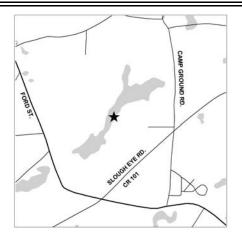
Latitude  $32^{\circ}07'32"N$ Longitude 83 ° 50 ' 50 " W

PARCEL NUMBER **ACREAGE** 

**DATE LISTED** 27.92 1/24/2001 44 20

#### LAST KNOWN PROPERTY OWNER:

**Dooly County Commissioners** P. O. Box 348 Vienna, GA 31092



## STATUS OF CLEANUP ACTIVITIES:

Cleanup activities are being conducted for source materials and groundwater.

CLEANUP PRIORITY: The Director has designated this site as a Class IV

#### GA EPD DIRECTOR'S DETERMINATION REGARDING CORRECTIVE ACTION:

The Director has determined that this site requires corrective action.

## REGULATED SUBSTANCES RELEASED, AND THREATS TO HUMAN HEALTH AND ENVIRONMENT POSED BY THE RELEASE:

This site has a known release of Nickel in groundwater at levels exceeding the reportable quantity. No human exposure via drinking water is suspected from this release. The nearest drinking water well is less than 0.5 miles from the area affected by the release.

Substance Name	GW Soil	Substance Name	GW Soil
Barium	<b>✓</b> □	Cis-1,2-Dichloroethene	
Nickel	<b>✓</b> □		

SITE NAME: Douglas County Landfill - Cedar Mt/Worthan Rd Phase 1

**LOCATION:** Cedar Mountain / Worthan Road

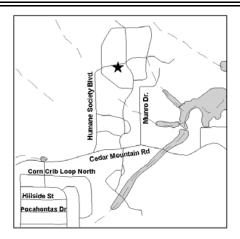
Douglasville, Douglas County, GA 30134

Latitude 33 ° 45 ' 56 " N Longitude 84 ° 48 ' 39 " W

ACREAGE PARCEL NUMBER DATE LISTED 155.464 02300250002 1/24/2001

#### LAST KNOWN PROPERTY OWNER:

Douglas County 8700 Hospital Drive Douglasville, GA 30134



## STATUS OF CLEANUP ACTIVITIES:

Cleanup activities are being conducted for source materials and groundwater.

CLEANUP PRIORITY: The Director has designated this site as a Class IV

#### GA EPD DIRECTOR'S DETERMINATION REGARDING CORRECTIVE ACTION:

The Director has determined that this site requires corrective action.

# REGULATED SUBSTANCES RELEASED, AND THREATS TO HUMAN HEALTH AND ENVIRONMENT POSED BY THE RELEASE:

This site has a known release of Tetrachloroethene in groundwater at levels exceeding the reportable quantity. No human exposure via drinking water is suspected from this release. The nearest drinking water well is between 0.5 and 1 miles from the area affected by the release.

Substance Name	GW Soil	Substance Name	GW Soil
1,1-Dichloroethane	<b>✓</b>	Barium	
Benzene		Chloroethane	
Chromium		Cis-1,2-Dichloroethene	
Dichloromethane		Mercury	
Tetrachloroethene		Toluene	
Trichloroethene		Vinyl chloride	
Xylenes	<b>~</b>	Zinc	<b>✓</b> □

SITE NAME: Blakely - Howell Street / Pit Road MSWLF

LOCATION: Corner of Howell Street and Pit Road

Blakely, Early County, GA 31723

Latitude 31 ° 24 ' 02 " N Longitude 84 ° 55 ' 44 " W

ACREAGE PARCEL NUMBER

DATE LISTED

1/24/2001



City of Blakely and Early County

B024A14003

P. O. Box 350

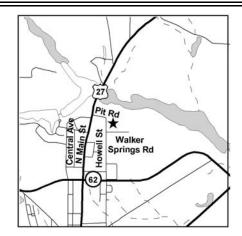
30.52

Blakely, GA 31723

Early County Board of Commissioners

17 McDonald Street, P. O. Box 693

Blakely, GA 39823



## STATUS OF CLEANUP ACTIVITIES:

Cleanup activities are being conducted for source materials and groundwater.

CLEANUP PRIORITY: The Director has designated this site as a Class IV

### GA EPD DIRECTOR'S DETERMINATION REGARDING CORRECTIVE ACTION:

The Director has determined that this site requires corrective action.

# REGULATED SUBSTANCES RELEASED, AND THREATS TO HUMAN HEALTH AND ENVIRONMENT POSED BY THE RELEASE:

This site has a known release of Vinyl chloride in groundwater at levels exceeding the reportable quantity. No human exposure via drinking water is suspected from this release. The nearest drinking water well is between 1 and 2 miles from the area affected by the release.

	GW Soil	Substance Name	GW	Soil
Arsenic	<b>✓</b>	Benzene	<b>✓</b>	
Cadmium		Chlorobenzene	<b>✓</b>	
Cobalt {reference only, not regulated substance}		Copper	<b>✓</b>	
Nickel	<b>✓</b>	Vanadium {reference only, not regulated substance}	<b>✓</b>	
Vinyl chloride	<b>✓</b>	Zinc	<b>✓</b>	

SITE NAME: Elbert County Landfill

**LOCATION:** 2188 Hulmes Chapel Road

Elberton, Elbert County, GA 30635

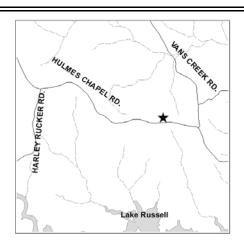
Latitude  $34^{\circ} 08' 06" N$  Longitude  $82^{\circ} 46' 51" W$ 

ACREAGE PARCEL NUMBER DATE LISTED

0 88.79 051 059 1/24/2001

## LAST KNOWN PROPERTY OWNER:

Elbert County 10 W. Church Street Elberton, GA 30635



## STATUS OF CLEANUP ACTIVITIES:

Cleanup activities are being conducted for source materials and groundwater.

CLEANUP PRIORITY: The Director has designated this site as a Class IV

### GA EPD DIRECTOR'S DETERMINATION REGARDING CORRECTIVE ACTION:

The Director has determined that this site requires corrective action.

# REGULATED SUBSTANCES RELEASED, AND THREATS TO HUMAN HEALTH AND ENVIRONMENT POSED BY THE RELEASE:

This site has a known release of Mercury in groundwater at levels exceeding the reportable quantity. No human exposure via drinking water is suspected from this release. The nearest drinking water well is between 0.5 and 1 miles from the area affected by the release.

Substance Name	GW Soil	Substance Name	GW Soil
1,1-Dichloroethane	<b>✓</b>	Benzene	<b>✓</b> □
Cis-1,2-Dichloroethene		Dichloromethane	<b>✓</b> □
Ethylbenzene		Mercury	<b>✓</b> □
p-Dichlorobenzene		Tetrachloroethene	
Trichloroethene		Vinyl chloride	
Xylenes		Zinc	

## GEORGIA ENVIRONMENTAL PROTECTION DIVISION HAZARDOUS SITE INVENTORY

Site Number

10660

SITE NAME: Emanuel Co. - SR 297 Swainsboro (SL)

LOCATION:

84

Swainsboro, Emanuel County, GA 30401

Latitude 32 ° 30 ' 59 " N Longitude 82 ° 19 ' 58 " W

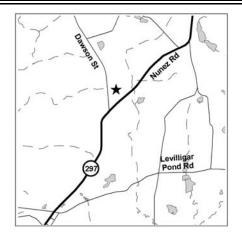
**ACREAGE** PARCEL NUMBER 079 003

**DATE LISTED** 

1/24/2001

#### LAST KNOWN PROPERTY OWNER:

**Emanuel County** 101 North Main Swainsboro, GA 30401



## STATUS OF CLEANUP ACTIVITIES:

Cleanup activities are being conducted for source materials and groundwater.

CLEANUP PRIORITY: The Director has designated this site as a Class IV

#### GA EPD DIRECTOR'S DETERMINATION REGARDING CORRECTIVE ACTION:

The Director has determined that this site requires corrective action.

## REGULATED SUBSTANCES RELEASED, AND THREATS TO HUMAN HEALTH AND ENVIRONMENT POSED BY THE RELEASE:

This site has a known release of Vinyl chloride in groundwater at levels exceeding the reportable quantity. No human exposure via drinking water is suspected from this release. The nearest drinking water well is between 1 and 2 miles from the area affected by the release.

Substance Name	GW Soi	I Substance Name	GW Soil
Barium	<b>✓</b>	Beryllium	
Vinyl chloride	<b>✓</b>	Zinc	
	·		

SITE NAME: Fannin County Landfill LOCATION: SR 5 and Tom Boyd Road

Blue Ridge, Fannin County, GA 30513

Latitude 34 ° 53 ' 55 " N Longitude 84 ° 20 ' 59 " W

ACREAGE PARCEL NUMBER

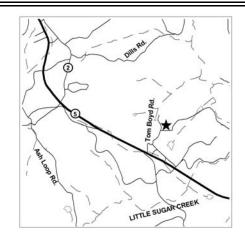
DATE LISTED

4.5 0051 106B 52.9 0051 106

1/24/2001

### LAST KNOWN PROPERTY OWNER:

Sheila & George W. Kyle 988 Marble City Road Mineral Bluff, GA 30559 Johnson Paving, LLC 302 Tom Boyd Road Blue Ridge, GA 30513



### STATUS OF CLEANUP ACTIVITIES:

Cleanup activities are being conducted for source materials and groundwater.

CLEANUP PRIORITY: The Director has designated this site as a Class IV

#### GA EPD DIRECTOR'S DETERMINATION REGARDING CORRECTIVE ACTION:

The Director has determined that this site requires corrective action.

# REGULATED SUBSTANCES RELEASED, AND THREATS TO HUMAN HEALTH AND ENVIRONMENT POSED BY THE RELEASE:

This site has a known release of Dichloromethane in groundwater at levels exceeding the reportable quantity. No human exposure via drinking water is suspected from this release. The nearest drinking water well is less than 0.5 miles from the area affected by the release.

Substance Name	GW Soil	Substance Name	GW Soil
1,1-Dichloroethane	<b>✓</b>	Acetone	
Barium		Benzene	
Beryllium	<b>✓</b>	Cis-1,2-Dichloroethene	
Cobalt {reference only, not regulated substance}		Dichloromethane	
Mercury		Nickel	
p-Dichlorobenzene		Vinyl chloride	
Zinc			

SITE NAME: Franklin County - Harrison Bridge Road MSWLF

Harrison Bridge Road LOCATION:

Carnesville, Franklin County, GA 30521

Latitude 34 ° 20 ' 31 " N Longitude 83 ° 13 ' 41 " W

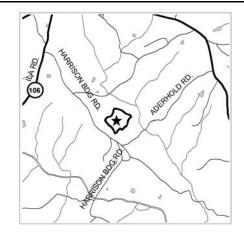
**ACREAGE PARCEL NUMBER**  **DATE LISTED** 1/24/2001

037 034A 13 037 046A 80.49

1/24/2001

## LAST KNOWN PROPERTY OWNER:

Franklin County 141 Athens Street, P. O. Box 159 Carnesville, GA 30521



#### STATUS OF CLEANUP ACTIVITIES:

Cleanup activities are being conducted for source materials and groundwater.

CLEANUP PRIORITY: The Director has designated this site as a Class IV

### GA EPD DIRECTOR'S DETERMINATION REGARDING CORRECTIVE ACTION:

The Director has determined that this site requires corrective action.

### REGULATED SUBSTANCES RELEASED, AND THREATS TO HUMAN HEALTH AND ENVIRONMENT POSED BY THE RELEASE:

This site has a known release of Dichloromethane in groundwater at levels exceeding the reportable quantity. No human exposure via drinking water is suspected from this release. The nearest drinking water well is less than 0.5 miles from the area affected by the release.

GW Soil	Substance Name	GW Soil
<b>✓</b>	1,1-Dichloroethene	<b>✓</b>
	2,4-Dichlorophenoxyacetic acid, salts and esters	
	Barium	
	Cadmium	
<b>✓</b>	Chloroethane	
<b>✓</b>	Cobalt {reference only, not regulated substance}	
	Dichloromethane	
	Tetrachloroethene	
	Trichlorofluoromethane	
	Zinc	
		1,1-Dichloroethene 2,4-Dichlorophenoxyacetic acid, salts and esters Barium Cadmium Chloroethane Cobalt {reference only, not regulated substance} Dichloromethane Tetrachloroethene Trichlorofluoromethane

SITE NAME: Fulton County Landfill LOCATION: Merk / Miles Road

Atlanta, Fulton County, GA 30349

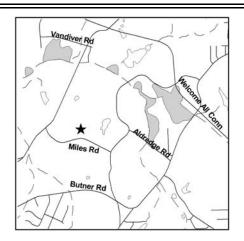
Latitude 33 ° 40 ' 09 " N Longitude 84 ° 33 ' 56 " W

ACREAGE PARCEL NUMBER DATE LISTED

153.32 14F-0102-LL-0037 1/24/2001

#### LAST KNOWN PROPERTY OWNER:

Fulton County 141 Pryor Street, Suite 7000 Atlanta, GA 30303



## STATUS OF CLEANUP ACTIVITIES:

Cleanup activities are being conducted for source materials and groundwater.

CLEANUP PRIORITY: The Director has designated this site as a Class IV

### GA EPD DIRECTOR'S DETERMINATION REGARDING CORRECTIVE ACTION:

The Director has determined that this site requires corrective action.

# REGULATED SUBSTANCES RELEASED, AND THREATS TO HUMAN HEALTH AND ENVIRONMENT POSED BY THE RELEASE:

This site has a known release of Vinyl chloride in groundwater at levels exceeding the reportable quantity. No human exposure via drinking water is suspected from this release. The nearest drinking water well is less than 0.5 miles from the area affected by the release.

Substance Name	GW Soil	Substance Name	GW Soil
1,1,1-Trichloroethane	<b>✓</b>	1,1-Dichloroethane	
1,1-Dichloroethene	<b>✓</b>	Barium	
Benzene	<b>✓</b>	Chloroethane	
Chloroform		Chromium	
Cis-1,2-Dichloroethene	<b>✓</b>	Copper	
Dichloromethane	<b>✓</b>	Tetrachloroethene	
Toluene	<b>✓</b>	Trichloroethene	
Vinyl chloride	<b>✓</b>	Xylenes	
Zinc			

SITE NAME: Gilmer County SR 52 - Tower Road MSWLF

**LOCATION:** Tower Road

Ellijay, Gilmer County, GA 30540

Latitude 34 ° 42 ' 50 " N Longitude 84 ° 29 ' 26 " W

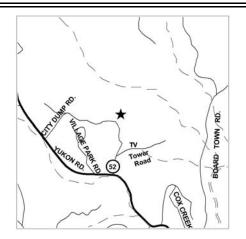
ACREAGE PARCEL NUMBER

DATE LISTED 1/24/2001

93 3065 175A

LAST KNOWN PROPERTY OWNER:

Gilmer County 1 Broad Street, Suite 106 Ellijay, GA 30540



## STATUS OF CLEANUP ACTIVITIES:

Cleanup activities are being conducted for source materials and groundwater.

CLEANUP PRIORITY: The Director has designated this site as a Class IV

#### GA EPD DIRECTOR'S DETERMINATION REGARDING CORRECTIVE ACTION:

The Director has determined that this site requires corrective action.

# REGULATED SUBSTANCES RELEASED, AND THREATS TO HUMAN HEALTH AND ENVIRONMENT POSED BY THE RELEASE:

This site has a known release of Vinyl chloride in groundwater at levels exceeding the reportable quantity. No human exposure via drinking water is suspected from this release. The nearest drinking water well is less than 0.5 miles from the area affected by the release.

Substance Name	GW Soil	Substance Name	GW Soil
Barium	<b>✓</b>	Chlorobenzene	<b>V</b>
Cis-1,2-Dichloroethene		Cobalt {reference only, not regulated substance}	
Dichloromethane		Mercury	
Tetrachloroethene	<b>✓</b>	Vinyl chloride	<b>✓</b>

SITE NAME: Glynn Co. - Cate Road C&D MSWLF

**LOCATION:** 1000 Pritchard Island Road

Brunswick, Glynn County, GA 31521

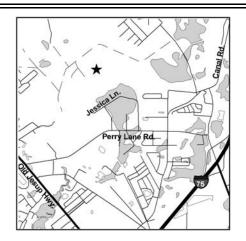
Latitude 31 ° 15 ' 31 " N Longitude 81 ° 31 ' 28 " W

 ACREAGE
 PARCEL NUMBER
 DATE LISTED

 140.98
 02-02215
 1/24/2001

#### LAST KNOWN PROPERTY OWNER:

Glynn County 701 G Street Brunswick, GA 31520



## STATUS OF CLEANUP ACTIVITIES:

Cleanup activities are being conducted for source materials and groundwater.

CLEANUP PRIORITY: The Director has designated this site as a Class IV

#### GA EPD DIRECTOR'S DETERMINATION REGARDING CORRECTIVE ACTION:

The Director has determined that this site requires corrective action.

# REGULATED SUBSTANCES RELEASED, AND THREATS TO HUMAN HEALTH AND ENVIRONMENT POSED BY THE RELEASE:

This site has a known release of Vinyl chloride in groundwater at levels exceeding the reportable quantity. No human exposure via drinking water is suspected from this release. The nearest drinking water well is less than 0.5 miles from the area affected by the release.

Substance Name	GW Soil	Substance Name	GW Soil
Barium		Chlorobenzene	
Cis-1,2-Dichloroethene		Nickel	
Vinyl chloride			

**SITE NAME:** Haralson County Landfill (US 78 Bremen)

LOCATION: Landfill Road

Bremen, Haralson County, GA 30110

Latitude 33 ° 41 ' 57 " N Longitude 85 ° 13 ' 46 " W

ACREAGE PARCEL NUMBER

DATE LISTED

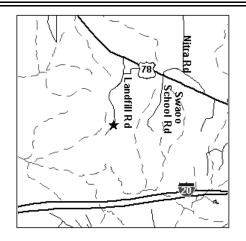
111 0067 0001 133.84 0067 0007 1/24/2001 1/24/2001

#### LAST KNOWN PROPERTY OWNER:

Haralson County Sollid Waste Management Authority

P. O. Box 489

Buchanan, GA 30113-0489



#### STATUS OF CLEANUP ACTIVITIES:

Cleanup activities are being conducted for source materials and groundwater.

CLEANUP PRIORITY: The Director has designated this site as a Class IV

### GA EPD DIRECTOR'S DETERMINATION REGARDING CORRECTIVE ACTION:

The Director has determined that this site requires corrective action.

# REGULATED SUBSTANCES RELEASED, AND THREATS TO HUMAN HEALTH AND ENVIRONMENT POSED BY THE RELEASE:

This site has a known release of Vinyl chloride in groundwater at levels exceeding the reportable quantity. No human exposure via drinking water is suspected from this release. The nearest drinking water well is less than 0.5 miles from the area affected by the release.

Substance Name	GW Soil	Substance Name	GW Soil
Barium	<b>✓</b>	Benzene	
Cadmium	<b>✓</b>	Chloroethane	
Chromium	<b>✓</b>	Cis-1,2-Dichloroethene	<b>✓</b> □
Cobalt {reference only, not regulated substance}	<b>✓</b>	Copper	
Dichloromethane	<b>✓</b>	Mercury	<b>✓</b> □
Nickel	<b>✓</b>	Tetrachloroethene	<b>✓</b> □
Trichloroethene	<b>✓</b>	Vanadium {reference only, not regulated substance}	<b>✓</b> □
Vinyl chloride	<b>✓</b>	Zinc	<b>✓</b> □

SITE NAME: Hart County Landfill

Landfill Road LOCATION:

Hartwell, Hart County, GA 30643

Latitude 34 ° 18 ' 50 " N Longitude 82 ° 56 ' 21 " W

**ACREAGE** PARCEL NUMBER **DATE LISTED** 

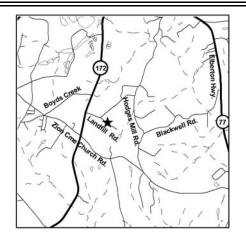
1/24/2001

C58D 076 LAST KNOWN PROPERTY OWNER:

> **Hart County** P. O. Box 279

192.45

Hartwell, GA 30643-0279



## STATUS OF CLEANUP ACTIVITIES:

Cleanup activities are being conducted for source materials and groundwater.

CLEANUP PRIORITY: The Director has designated this site as a Class IV

### GA EPD DIRECTOR'S DETERMINATION REGARDING CORRECTIVE ACTION:

The Director has determined that this site requires corrective action.

## REGULATED SUBSTANCES RELEASED, AND THREATS TO HUMAN HEALTH AND ENVIRONMENT POSED BY THE RELEASE:

This site has a known release of Mercury in groundwater at levels exceeding the reportable quantity. No human exposure via drinking water is suspected from this release. The nearest drinking water well is less than 0.5 miles from the area affected by the release.

Substance Name	GW Soil	Substance Name	GW Soil
1,1,1-Trichloroethane		1,1-Dichloroethane	
1,1-Dichloroethene		1,2,3-Trichloropropane	<b>✓</b> □
Antimony		Barium	
Benzene		Beryllium	<b>✓</b> □
bis(2-Ethylhexyl) phthalate		Cadmium	
Carbon tetrachloride		Chlorobenzene	<b>~</b>
Chloroethane		Cis-1,2-Dichloroethene	
Cobalt {reference only, not regulated substance}		Dichloromethane	
Mercury		Nickel	
p-Dichlorobenzene		Tetrachloroethene	
Thallium		Trichloroethene	<b>~</b>
Vinyl chloride		Xylenes	<b>~</b>
Zinc			

SITE NAME: West Asbury Road Phase II MSWLF

**LOCATION:** West Asbury Road

McDonough, Henry County, GA 30253

Latitude 33° 25 ' 56 " N Longitude 84° 10 ' 13 " W

ACREAGE PARCEL NUMBER

60.24

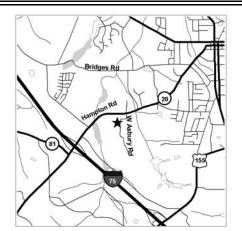
DATE LISTED

10/31/2000



Henry County Board of Commissioners 140 Henry Parkway McDonough, GA 30253

093-01007000



## STATUS OF CLEANUP ACTIVITIES:

Cleanup activities are being conducted for source materials and groundwater.

CLEANUP PRIORITY: The Director has designated this site as a Class IV

#### GA EPD DIRECTOR'S DETERMINATION REGARDING CORRECTIVE ACTION:

The Director has determined that this site requires corrective action.

# REGULATED SUBSTANCES RELEASED, AND THREATS TO HUMAN HEALTH AND ENVIRONMENT POSED BY THE RELEASE:

This site has a known release of Tetrachloroethene in groundwater at levels exceeding the reportable quantity. No human exposure via drinking water is suspected from this release. The nearest drinking water well is between 0.5 and 1 miles from the area affected by the release.

		GW Soil
<b>✓</b>	1,2-Dichloroethane	<b>✓</b> □
	Arsenic	
<b>✓</b>	Benzene	
	bis(2-Ethylhexyl) phthalate	
<b>✓</b>	Chromium	
<b>✓</b>	Copper	
<b>✓</b>	Lead	
	Naphthalene	
	p-Dichlorobenzene	
<b>✓</b>	Thallium	
	Trichloroethene	
	Xylenes	
<b>✓</b>		
		Benzene    Senzene     Senzene

SITE NAME: Jefferson County - US 1 (Avera Rd) MSWLF

LOCATION: 1159 Clarks Mill Road

Louisville, Jefferson County, GA 30434

Latitude  $33^{\circ}$  01 ' 51 " N Longitude  $82^{\circ}$  24 ' 34 " W

ACREAGE PARCEL NUMBER

DATE LISTED

1/24/2001

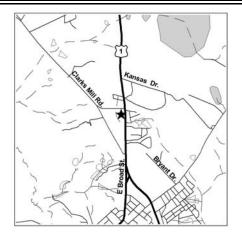
LAST KNOWN PROPERTY OWNER:

0072 036

Jefferson County Board of Commissioners P.O. Box 658

Louisville, GA 30434

155.01



## STATUS OF CLEANUP ACTIVITIES:

Cleanup activities are being conducted for source materials and groundwater.

CLEANUP PRIORITY: The Director has designated this site as a Class IV

#### GA EPD DIRECTOR'S DETERMINATION REGARDING CORRECTIVE ACTION:

The Director has determined that this site requires corrective action.

# REGULATED SUBSTANCES RELEASED, AND THREATS TO HUMAN HEALTH AND ENVIRONMENT POSED BY THE RELEASE:

This site has a known release of Cis-1,2 Dichloroethylene in groundwater at levels exceeding the reportable quantity. This release has resulted in known human exposure less than the MCL for Cis-1,2 Dichloroethylene.

Substance Name	GW Soil	Substance Name	GW Soil
Barium	<b>✓</b>	Cadmium	
Cis-1,2-Dichloroethene	<b>✓</b>	Cobalt {reference only, not regulated substance}	
Mercury	<b>✓</b>	Nickel	
Thallium	<b>✓</b>	Trichloroethene	
Vinyl chloride	<b>✓</b>		

SITE NAME: Lamar County - Grove Street Extension MSWLF

**LOCATION:** 172 Roger Brown Drive

Barnesville, Lamar County, GA 30204

Latitude 33 ° 05 ' 09 " N Longitude 84 ° 12 ' 30 " W

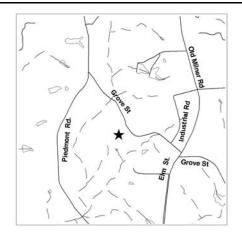
ACREAGE PARCEL NUMBER

DATE LISTED

132.2 022 004 1/24/2001

#### LAST KNOWN PROPERTY OWNER:

Lamar County Regional Solid Waste Management Authority 172 Roger Brown Dr. Barnesville, GA 30204



### STATUS OF CLEANUP ACTIVITIES:

Cleanup activities are being conducted for source materials and groundwater.

CLEANUP PRIORITY: The Director has designated this site as a Class IV

### GA EPD DIRECTOR'S DETERMINATION REGARDING CORRECTIVE ACTION:

The Director has determined that this site requires corrective action.

# REGULATED SUBSTANCES RELEASED, AND THREATS TO HUMAN HEALTH AND ENVIRONMENT POSED BY THE RELEASE:

This site has a known release of Vinyl chloride in groundwater at levels exceeding the reportable quantity. No human exposure via drinking water is suspected from this release. The nearest drinking water well is less than 0.5 miles from the area affected by the release.

Substance Name	GW Soil	Substance Name	GW Soil
1,1-Dichloroethane	<b>✓</b>	1,2-Dichloropropane	
Benzene	<b>✓</b>	Cis-1,2-Dichloroethene	<b>✓</b> □
Cobalt {reference only, not regulated substance}	<b>✓</b>	Dichloromethane	<b>✓</b> □
p-Dichlorobenzene	<b>✓</b>	Tetrachloroethene	<b>✓</b> □
Toluene	<b>✓</b>	Trichloroethene	<b>✓</b> □
Vinyl chloride	$\checkmark$	Xylenes	
			_

SITE NAME: Lee County - SR 32 MSWLF

LOCATION: SR 32 W

112.38

Leesburg, Lee County, GA 31763

Latitude 31 ° 43 ' 59 " N Longitude 84 ° 07 ' 13 " W

ACREAGE PARCEL NUMBER

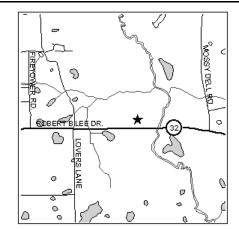
DATE LISTED

1/24/2001



Lee County Board of Commissioners 104 Leslie Highway / P. O. Box 889 Leesburg, GA 31763

115 051 005



## STATUS OF CLEANUP ACTIVITIES:

Cleanup activities are being conducted for source materials and groundwater.

CLEANUP PRIORITY: The Director has designated this site as a Class IV

#### GA EPD DIRECTOR'S DETERMINATION REGARDING CORRECTIVE ACTION:

The Director has determined that this site requires corrective action.

# REGULATED SUBSTANCES RELEASED, AND THREATS TO HUMAN HEALTH AND ENVIRONMENT POSED BY THE RELEASE:

This site has a known release of Vinyl chloride in groundwater at levels exceeding the reportable quantity. No human exposure via drinking water is suspected from this release. The nearest drinking water well is less than 0.5 miles from the area affected by the release.

Substance Name	GW Soil	Substance Name	GW Soil
Arsenic	<b>~</b>	Barium	
Benzene		Chlorobenzene	
Cis-1,2-Dichloroethene		Lead	
Mercury		Nickel	
p-Dichlorobenzene		Thallium	
Vinyl chloride			

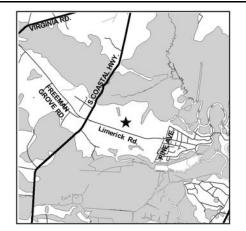
SITE NAME: Liberty County - Limerick Road MSWLF

LOCATION: Limerick Road

Limerick, Liberty County, GA 31313

Latitude 31 ° 50 ' 34 " N Longitude 81 ° 23 ' 46 " W

PARCEL NUMBER	DATE LISTED
237 041	1/24/2001
237 040	1/24/2001
237 039	1/24/2001
237 038	1/24/2001
	237 040 237 039



### LAST KNOWN PROPERTY OWNER:

Liberty County 112 North Main Street Hinesville, GA 31313

#### STATUS OF CLEANUP ACTIVITIES:

Cleanup activities are being conducted for source materials and groundwater.

CLEANUP PRIORITY: The Director has designated this site as a Class IV

### GA EPD DIRECTOR'S DETERMINATION REGARDING CORRECTIVE ACTION:

The Director has determined that this site requires corrective action.

# REGULATED SUBSTANCES RELEASED, AND THREATS TO HUMAN HEALTH AND ENVIRONMENT POSED BY THE RELEASE:

This site has a known release of Vinyl chloride in groundwater at levels exceeding the reportable quantity. No human exposure via drinking water is suspected from this release. The nearest drinking water well is less than 0.5 miles from the area affected by the release.

Substance Name	GW Soil	Substance Name	GW Soil
Arsenic		Barium	<b>✓</b> □
Benzene	<b>~</b>	Chlorobenzene	
Cis-1,2-Dichloroethene	<b>~</b>	Ethylbenzene	
Nickel		p-Dichlorobenzene	
Vinyl chloride	<b>~</b>		
			_

SITE NAME: Valdosta - Wetherington Lane SWLF

**LOCATION:** Wetherington Lane

Valdosta, Lowndes County, GA 31603

Latitude 30 ° 49 ' 26 " N Longitude 83 ° 21 ' 35 " W

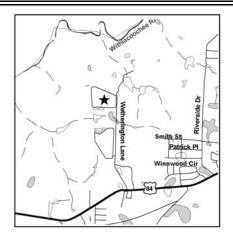
ACREAGE PARCEL NUMBER DATE LISTED

663.67 0058 002B 1/24/2001

### LAST KNOWN PROPERTY OWNER:

Advanced Disposal Services Evergreen Landfill Inc.

90 Fort Wade Road Ponte Verde, FL 32081



## STATUS OF CLEANUP ACTIVITIES:

Cleanup activities are being conducted for source materials and groundwater.

CLEANUP PRIORITY: The Director has designated this site as a Class IV

## GA EPD DIRECTOR'S DETERMINATION REGARDING CORRECTIVE ACTION:

The Director has determined that this site requires corrective action.

# REGULATED SUBSTANCES RELEASED, AND THREATS TO HUMAN HEALTH AND ENVIRONMENT POSED BY THE RELEASE:

This site has a known release of Tetrachloroethene in groundwater at levels exceeding the reportable quantity. No human exposure via drinking water is suspected from this release. The nearest drinking water well is less than 0.5 miles from the area affected by the release.

Substance Name	GW Soil	Substance Name	GW Soil
Ethylene dibromide		Mercury	
Tetrachloroethene	<b>✓</b>	Zinc	

SITE NAME: McIntosh County - King Road MSWLF

**LOCATION:** King Road

Eulonia, McIntosh County, GA 31305

Latitude 31 ° 30 ' 48 " N Longitude 81 ° 28 ' 57 " W

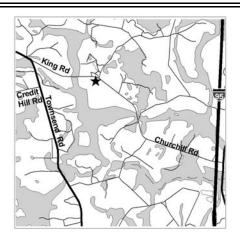
ACREAGE PARCEL NUMBER DATE LISTED

193.18 0037 00012EX 18.99 0037 00011EX 72.86 0037 0001

1/24/2001

### LAST KNOWN PROPERTY OWNER:

McIntosh County Board of Commissioners 310 Northway / P. O. Box 584 Darien, GA 31305



#### STATUS OF CLEANUP ACTIVITIES:

Cleanup activities are being conducted for source materials and groundwater.

CLEANUP PRIORITY: The Director has designated this site as a Class IV

#### GA EPD DIRECTOR'S DETERMINATION REGARDING CORRECTIVE ACTION:

The Director has determined that this site requires corrective action.

# REGULATED SUBSTANCES RELEASED, AND THREATS TO HUMAN HEALTH AND ENVIRONMENT POSED BY THE RELEASE:

This site has a known release of Vinyl chloride in groundwater at levels exceeding the reportable quantity. No human exposure via drinking water is suspected from this release. The nearest drinking water well is between 0.5 and 1 miles from the area affected by the release.

Substance Name	GW Soil	Substance Name	GW Soil
1,1-Dichloroethane		Arsenic	<b>✓</b> □
Benzene		Chlorobenzene	<b>✓</b> □
Cis-1,2-Dichloroethene	<b>✓</b> □	Lead	<b>✓</b> □
Mercury		Vinyl chloride	<b>✓</b> □

OM 0 - 11

SITE NAME: Mitchell County - SR 3A MSWLF

**LOCATION:** State Road 3

Pelham, Mitchell County, GA 31730

Latitude 31 ° 10 ' 07 " N Longitude 84 ° 10 ' 09 " W

ACREAGE PARCEL NUMBER

DATE LISTED

1/24/2001

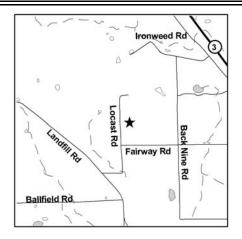
LAST KNOWN PROPERTY OWNER:

Mitchell County Board of Commissioners P. O. Box 187

01000-006-000

Camilla, GA 31730

20



## STATUS OF CLEANUP ACTIVITIES:

Cleanup activities are being conducted for source materials and groundwater.

CLEANUP PRIORITY: The Director has designated this site as a Class IV

#### GA EPD DIRECTOR'S DETERMINATION REGARDING CORRECTIVE ACTION:

The Director has determined that this site requires corrective action.

# REGULATED SUBSTANCES RELEASED, AND THREATS TO HUMAN HEALTH AND ENVIRONMENT POSED BY THE RELEASE:

This site has a known release of Vinyl chloride in groundwater at levels exceeding the reportable quantity. No human exposure via drinking water is suspected from this release. The nearest drinking water well is between 0.5 and 1 miles from the area affected by the release.

CW Call

Substance Name	GW Soil	Substance Name	GW Soil
Arsenic	<b>✓</b>	Barium	<b>✓</b> □
Benzene	<b>✓</b>	Cadmium	
Chlorobenzene	<b>✓</b>	Chromium	<b>✓</b> □
Cis-1,2-Dichloroethene	<b>✓</b> □	Copper	<b>✓</b> □
Cyanides (soluble salts and complexes) n.o.s.	<b>✓</b> □	Dichloromethane	<b>~</b>
Lead	<b>✓</b>	Mercury	
p-Dichlorobenzene	<b>✓</b>	Selenium	
Tetrachloroethene	<b>✓</b>	Thallium	
Trichloroethene	<b>✓</b>	Vinyl chloride	
Zinc	<b>✓</b>		

SITE NAME: Murray County - US 411 Westside MSWLF

LOCATION: US 411 Westside

Ramhurst, Murray County, GA 30705

Latitude 34 ° 40 ' 50 " N Longitude 84 ° 43 ' 50 " W

ACREAGE PARCEL NUMBER

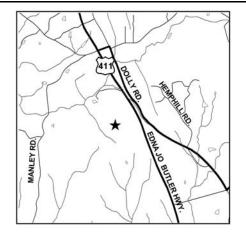
**DATE LISTED** 1/24/2001

104.05 0070 187 60 0071 055

1/24/2001 1/24/2001

## LAST KNOWN PROPERTY OWNER:

Murray County
P. O. Box 1129
Chatsworth, GA 30705



#### STATUS OF CLEANUP ACTIVITIES:

Cleanup activities are being conducted for source materials and groundwater.

CLEANUP PRIORITY: The Director has designated this site as a Class IV

## GA EPD DIRECTOR'S DETERMINATION REGARDING CORRECTIVE ACTION:

The Director has determined that this site requires corrective action.

# REGULATED SUBSTANCES RELEASED, AND THREATS TO HUMAN HEALTH AND ENVIRONMENT POSED BY THE RELEASE:

This site has a known release of 1,1-Dichloroethane in groundwater at levels exceeding the reportable quantity. No human exposure via drinking water is suspected from this release. The nearest drinking water well is less than 0.5 miles from the area affected by the release.

Substance Name	GW Soil	Substance Name	GW Soil
1,1-Dichloroethane	<b>✓</b>	Arsenic	<b>~</b>
Barium	<b>✓</b>	Chloroethane	
Copper		Lead	
Vinyl chloride	<b>✓</b>	Zinc	<b>V</b>

SITE NAME: Newton County - Lower River Road MSWLF

LOCATION: 205 Lower River Road

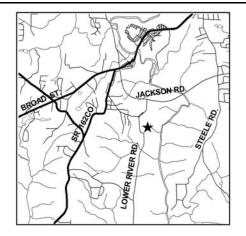
Porterdale, Newton County, GA 30209

Latitude 33 ° 33 ' 05 " N Longitude 83 ° 53 ' 43 " W

ACREAGE PARCEL NUMBER DATE LISTED 272.31 00460-00000-040-000 1/24/2001

#### LAST KNOWN PROPERTY OWNER:

Newton County 1113 Usher Street, N. E. Covington, GA 30014



## STATUS OF CLEANUP ACTIVITIES:

Cleanup activities are being conducted for source materials and groundwater.

CLEANUP PRIORITY: The Director has designated this site as a Class IV

### GA EPD DIRECTOR'S DETERMINATION REGARDING CORRECTIVE ACTION:

The Director has determined that this site requires corrective action.

# REGULATED SUBSTANCES RELEASED, AND THREATS TO HUMAN HEALTH AND ENVIRONMENT POSED BY THE RELEASE:

This site has a known release of Vinyl chloride in groundwater at levels exceeding the reportable quantity. No human exposure via drinking water is suspected from this release. The nearest drinking water well is between 1 and 2 miles from the area affected by the release.

Substance Name	GW Soil	Substance Name	GW Soil
1,1,1-Trichloroethane	<b>~</b>	1,1-Dichloroethane	
1,1-Dichloroethane	<b>~</b>	1,1-Dichloroethene	
1,2-Dichloroethane		Acetone	
Barium		Benzene	
Chloroethane		Chromium	<b>✓</b> □
Cis-1,2-Dichloroethene		Dichloromethane	
Ethylbenzene		Nickel	
p-Dichlorobenzene	<b>~</b>	Tetrachloroethene	
Toluene	<b>~</b>	Trichloroethene	
Vinyl chloride		Xylenes	<b>✓</b> □
Zinc	<b>✓</b> □	•	

SITE NAME: Pickens Co. - Jones Mountain Road Westside MSWLF

Jones Mountain Road LOCATION:

Talking Rock, Pickens County, GA 30175

Latitude 34° 32' 30" N Longitude 84 ° 28 ' 31 " W

PARCEL NUMBER **ACREAGE** 

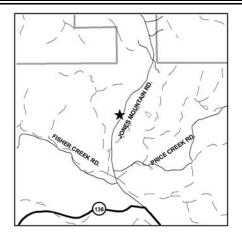
**DATE LISTED** 

1/24/2001

010-024 LAST KNOWN PROPERTY OWNER:

> **Pickens County** 1266 East Church St. Jasper, GA 30143

53.63



## STATUS OF CLEANUP ACTIVITIES:

Cleanup activities are being conducted for source materials and groundwater.

CLEANUP PRIORITY: The Director has designated this site as a Class IV

#### GA EPD DIRECTOR'S DETERMINATION REGARDING CORRECTIVE ACTION:

The Director has determined that this site requires corrective action.

## REGULATED SUBSTANCES RELEASED. AND THREATS TO HUMAN HEALTH AND ENVIRONMENT POSED BY THE RELEASE:

This site has a known release of Arsenic in groundwater at levels exceeding the reportable quantity. No human exposure via drinking water is suspected from this release. The nearest drinking water well is less than 0.5 miles from the area affected by the release.

Substance Name	GW Soil	Substance Name	GW Soil
1,1-Dichloroethane	<b>~</b>	Arsenic	
Chloroethane		Cis-1,2-Dichloroethene	
p-Dichlorobenzene	<b>~</b>	Vinyl chloride	
			_

SITE NAME: Pierce County - SR 121 MSWLF SR 121 / County Farm Road LOCATION:

Blackshear, Pierce County, GA 31516

Latitude 31 ° 20 ' 57 " N Longitude 82 ° 12 ' 45 " W

PARCEL NUMBER **ACREAGE** 

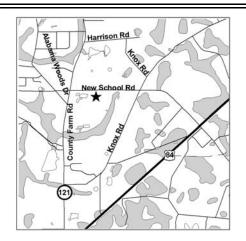
209

**DATE LISTED** 

1/24/2001

## 045 033 LAST KNOWN PROPERTY OWNER:

Pierce County Post Office Box 679 / 312 Nichols Street Blackshear, GA 31516-0679



## STATUS OF CLEANUP ACTIVITIES:

Cleanup activities are being conducted for source materials and groundwater.

CLEANUP PRIORITY: The Director has designated this site as a Class IV

### GA EPD DIRECTOR'S DETERMINATION REGARDING CORRECTIVE ACTION:

The Director has determined that this site requires corrective action.

## REGULATED SUBSTANCES RELEASED. AND THREATS TO HUMAN HEALTH AND ENVIRONMENT POSED BY THE RELEASE:

This site has a known release of Vinyl chloride in groundwater at levels exceeding the reportable quantity. No human exposure via drinking water is suspected from this release. The nearest drinking water well is less than 0.5 miles from the area affected by the release.

Substance Name	GW Soil S	ubstance Name	GW Soil
Barium		Chlorobenzene	
Vinyl chloride	lacksquare		

SITE NAME: Terrell County - U. S. 82 MSWLF

LOCATION: U. S. Highway 82

Dawson, Terrell County, GA 31742

Latitude 31 ° 44 ' 29 " N Longitude 84 ° 25 ' 10 " W

ACREAGE PARCEL NUMBER

DATE LISTED

50.64 042 016 1/24/2001

#### LAST KNOWN PROPERTY OWNER:

Terrell County

Post Office Box 525, 955 Forrester Road

Dawson, GA 31742



## STATUS OF CLEANUP ACTIVITIES:

Cleanup activities are being conducted for source materials and groundwater.

CLEANUP PRIORITY: The Director has designated this site as a Class IV

#### GA EPD DIRECTOR'S DETERMINATION REGARDING CORRECTIVE ACTION:

The Director has determined that this site requires corrective action.

# REGULATED SUBSTANCES RELEASED, AND THREATS TO HUMAN HEALTH AND ENVIRONMENT POSED BY THE RELEASE:

This site has a known release of Vinyl chloride in groundwater at levels exceeding the reportable quantity. No human exposure via drinking water is suspected from this release. The nearest drinking water well is between 1 and 2 miles from the area affected by the release.

Substance Name	GW Soil	Substance Name	GW Soil
Barium	<b>✓</b>	Cadmium	<b>✓</b> □
Chlorobenzene	<b>✓</b>	Cobalt {reference only, not regulated substance}	
Lead	<b>✓</b>	Nickel	
Thallium	<b>✓</b>	Vinyl chloride	<b>V</b>

SITE NAME: Tifton - Omega / Eldorado Road MSWLF

LOCATION: Omega - Eldorado Road

Tifton, Tift County, GA 31793

Latitude 31 ° 21 ' 27 " N Longitude 83 ° 32 ' 12 " W

ACREAGE PARCEL NUMBER

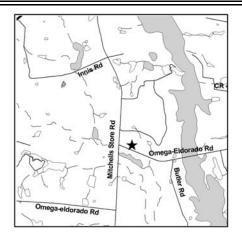
DATE LISTED

112.4 0051 022

1/21/2001

#### LAST KNOWN PROPERTY OWNER:

City of Tifton 800 Armour Road/ Post Office Box 229 Tifton, GA 31793



## STATUS OF CLEANUP ACTIVITIES:

Cleanup activities are being conducted for source materials and groundwater.

CLEANUP PRIORITY: The Director has designated this site as a Class IV

### GA EPD DIRECTOR'S DETERMINATION REGARDING CORRECTIVE ACTION:

The Director has determined that this site requires corrective action.

# REGULATED SUBSTANCES RELEASED, AND THREATS TO HUMAN HEALTH AND ENVIRONMENT POSED BY THE RELEASE:

This site has a known release of Vinyl chloride in groundwater at levels exceeding the reportable quantity. No human exposure via drinking water is suspected from this release. The nearest drinking water well is less than 0.5 miles from the area affected by the release.

Substance Name	GW Soil	Substance Name	GW Soil
1,1-Dichloroethane	<b>~</b>	Acetone	
Barium	<b>~</b>	Benzene	
Chlorobenzenes	<b>~</b>	Chromium	
Cis-1,2-Dichloroethene	<b>✓</b> □	Copper	
Dichlorodifluoromethane	<b>✓</b> □	p-Chloroaniline	
p-Dichlorobenzene	<b>~</b>	Tetrachloroethene	
Trichloroethene		Vinyl chloride	
Zinc			

SITE NAME: Towns County - SR 288 MSWLF

LOCATION: S. R. 288

Hiawassee, Towns County, GA 30546

Latitude 34 ° 55 ' 38 " N Longitude 83 ° 44 ' 47 " W

ACREAGE PARCEL NUMBER

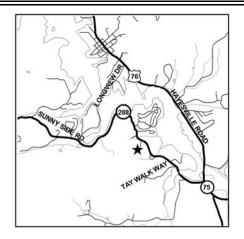
DATE LISTED

29.92 0045 010

1/24/2001

#### LAST KNOWN PROPERTY OWNER:

Towns County 48 River Street, Suite B Hiawassee, GA 30546



## STATUS OF CLEANUP ACTIVITIES:

Cleanup activities are being conducted for source materials and groundwater.

CLEANUP PRIORITY: The Director has designated this site as a Class IV

### GA EPD DIRECTOR'S DETERMINATION REGARDING CORRECTIVE ACTION:

The Director has determined that this site requires corrective action.

# REGULATED SUBSTANCES RELEASED, AND THREATS TO HUMAN HEALTH AND ENVIRONMENT POSED BY THE RELEASE:

This site has a known release of Dichloromethane in groundwater at levels exceeding the reportable quantity. No human exposure via drinking water is suspected from this release. The nearest drinking water well is less than 0.5 miles from the area affected by the release.

Substance Name	GW Soil	Substance Name	GW Soil
Chromium	<b>~</b>	Cis-1,2-Dichloroethene	<b>~</b>
Dichloromethane	<b>✓</b> □		

SITE NAME: Upson County - Zorn Street Phase 2, 3 MSWLF

**LOCATION:** Department of Transportation Drive

Thomaston, Upson County, GA 30286

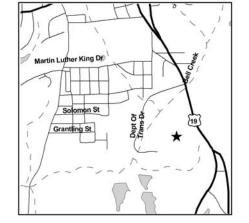
Latitude  $32^{\circ}51'49"N$  Longitude  $84^{\circ}19'28"W$ 

ACREAGE PARCEL NUMBER DATE LISTED

 5.7
 T27 060
 1/24/2001

 44.68
 046 051
 1/24/2001

 62.1
 046 052
 1/24/2001



### LAST KNOWN PROPERTY OWNER:

City of Thomaston / Upson County (Joint Service)

106 East Lee Street

Thomaston, GA 30286

## STATUS OF CLEANUP ACTIVITIES:

Cleanup activities are being conducted for source materials and groundwater.

CLEANUP PRIORITY: The Director has designated this site as a Class IV

#### GA EPD DIRECTOR'S DETERMINATION REGARDING CORRECTIVE ACTION:

The Director has determined that this site requires corrective action.

# REGULATED SUBSTANCES RELEASED, AND THREATS TO HUMAN HEALTH AND ENVIRONMENT POSED BY THE RELEASE:

This site has a known release of Vinyl chloride in groundwater at levels exceeding the reportable quantity. No human exposure via drinking water is suspected from this release. The nearest drinking water well is between 0.5 and 1 miles from the area affected by the release.

Substance Name	GW Soil	Substance Name	GW Soil
1,1,1-Trichloroethane	<b>✓</b> □	1,1-Dichloroethane	<b>✓</b> □
1,1-Dichloroethene	<b>✓</b> □	Benzene	<b>✓</b> □
Cadmium		Chlorobenzene	<b>✓</b> □
Chloroethane		Cis-1,2-Dichloroethene	<b>✓</b> □
Dichloromethane		p-Dichlorobenzene	
Trichloroethene	<b>✓</b> □	Vinyl chloride	

SITE NAME: Wayne County - Goose Creek Phase 1 MSWLF

**LOCATION:** Highway 169 N

Jesup, Wayne County, GA 31545

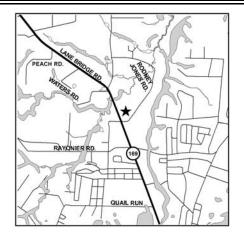
Latitude 31 ° 39 ' 52 " N Longitude 81 ° 54 ' 56 " W

ACREAGE PARCEL NUMBER DATE LISTED

34.9 84-93 1/24/2001 53 84-92 1/24/2001

## LAST KNOWN PROPERTY OWNER:

Wayne County Post Office Box 270 Jesup, GA 31598



## STATUS OF CLEANUP ACTIVITIES:

Cleanup activities are being conducted for source materials and groundwater.

CLEANUP PRIORITY: The Director has designated this site as a Class IV

## GA EPD DIRECTOR'S DETERMINATION REGARDING CORRECTIVE ACTION:

The Director has determined that this site requires corrective action.

# REGULATED SUBSTANCES RELEASED, AND THREATS TO HUMAN HEALTH AND ENVIRONMENT POSED BY THE RELEASE:

This site has a known release of Vinyl chloride in groundwater at levels exceeding the reportable quantity. No human exposure via drinking water is suspected from this release. The nearest drinking water well is less than 0.5 miles from the area affected by the release.

Substance Name	GW Soil	Substance Name	GW Soil
1,1-Dichloroethane	<b>V</b>	Antimony	<b>✓</b> □
Arsenic	<b>~</b>	Barium	<b>✓</b> □
Benzene		Beryllium	
Chlorobenzene	<b>~</b>	Chloroethane	
Cis-1,2-Dichloroethene		Lead	
p-Dichlorobenzene		Vinyl chloride	<b>✓</b> □
Zinc			

SITE NAME: Whitfield Co. / Dalton - Old Dixie HWY Phases 2, 4 and 5

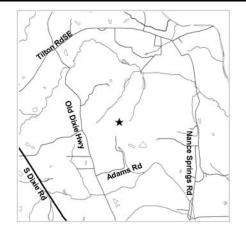
LOCATION: Old Dixie Road

Dalton, Whitfield County, GA 30722

Latitude 34 ° 39 ' 05 " N Longitude 84 ° 57 ' 01 " W

ACREAGE PARCEL NUMBER DATE LISTED

35 13-156-11-000 1/24/2001
61.3 13-157-02-000 1/24/2001
69 13-169-03-000 1/24/2001



## LAST KNOWN PROPERTY OWNER:

Dalton - Whitfield Regional Solid Waste Management Authority 4189 Old Dixie Highway Dalton, GA 30721

## STATUS OF CLEANUP ACTIVITIES:

Cleanup activities are being conducted for source materials and groundwater.

CLEANUP PRIORITY: The Director has designated this site as a Class IV

#### GA EPD DIRECTOR'S DETERMINATION REGARDING CORRECTIVE ACTION:

The Director has determined that this site requires corrective action.

# REGULATED SUBSTANCES RELEASED, AND THREATS TO HUMAN HEALTH AND ENVIRONMENT POSED BY THE RELEASE:

This site has a known release of Vinyl chloride in groundwater at levels exceeding the reportable quantity. No human exposure via drinking water is suspected from this release. The nearest drinking water well is between 1 and 2 miles from the area affected by the release.

Substance Name	GW Soil	Substance Name	GW Soil
1,1-Dichloroethane	<b>✓</b>	Benzene	
Chlorobenzene		Chloroethane	
Cis-1,2-Dichloroethene	<b>✓</b>	Nickel	
Trichloroethene		Vinyl chloride	

SITE NAME: Wilkinson Co. - Hwy. 57 Public Works Camp MSWLF

**LOCATION:** State Highway 57

Irwinton, Wilkinson County, GA 31042

Latitude 32 ° 50 ' 00 " N Longitude 83 ° 15 ' 51 " W

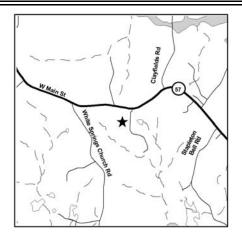
ACREAGE PARCEL NUMBER

DATE LISTED

340 037 054 1/24/2001

## LAST KNOWN PROPERTY OWNER:

Wilkinson County
Post Office Box 161 / 100 Bacon Street
Irwinton, GA 31042



## STATUS OF CLEANUP ACTIVITIES:

Cleanup activities are being conducted for source materials and groundwater.

CLEANUP PRIORITY: The Director has designated this site as a Class IV

### GA EPD DIRECTOR'S DETERMINATION REGARDING CORRECTIVE ACTION:

The Director has determined that this site requires corrective action.

# REGULATED SUBSTANCES RELEASED, AND THREATS TO HUMAN HEALTH AND ENVIRONMENT POSED BY THE RELEASE:

This site has a known release of Mercury in groundwater at levels exceeding the reportable quantity. No human exposure via drinking water is suspected from this release. The nearest drinking water well is less than 0.5 miles from the area affected by the release.

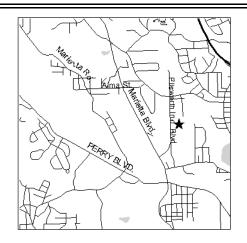
GW Soil	Substance Name	GW Soil
<b>✓</b>	1,1-Dichloroethane	<b>~</b>
<b>✓</b>	Benzene	
<b>✓</b>	Cis-1,2-Dichloroethene	
<b>✓</b>	Dieldrin	
<b>✓</b>	Mercury	
<b>✓</b>	Zinc	
		✓

SITE NAME: Woodall Creek Site

**LOCATION:** 1400 Block of Ellsworth Industrial Blvd.

Atlanta, Fulton County, GA 30318

	Latitude 33 47 46 N	Longitude 84 ° 25 ' 30 " W
ACREAGE	PARCEL NUMBER	DATE LISTED
2.631	17 0191-LL1465	11/17/2000
0.482	17-191-LL-1473	11/17/2000
11.2	17-187-LL-0687	11/17/2000
3.89	17-187-LL-0703	11/17/2000
3.59	17-187-LL-0695	11/17/2000
4.78	17-18800010163	11/17/2000
5	17-18800010155	11/17/2000
2.09	17-191-LL-0798	11/17/2000



#### LAST KNOWN PROPERTY OWNER:

Southern Metals Finishing Company 1591 Huber Street, NW Atlanta, Georgia 30318-7701

## STATUS OF CLEANUP ACTIVITIES:

Cleanup activities are being conducted for source materials, soil, and groundwater.

CLEANUP PRIORITY: The Director has designated this site as a Class I

## GA EPD DIRECTOR'S DETERMINATION REGARDING CORRECTIVE ACTION:

The Director has determined that this site requires corrective action.

# REGULATED SUBSTANCES RELEASED, AND THREATS TO HUMAN HEALTH AND ENVIRONMENT POSED BY THE RELEASE:

The Director has determined that a release of regulated substances from groundwater to a water of the state has resulted in an exceedance of state water quality standards.

Substance Name	GW Soil	Substance Name	GW Soil
1,1-Dichloroethene	<b>~</b>	Cis-1,2-Dichloroethene	
Tetrachloroethene	✓ 🗌	Vinyl chloride	

SITE NAME: Imperial Cleaners (Former)
LOCATION: 1201 Alpharetta Street

Roswell, Fulton County, GA 30075

Latitude 34 ° 01 ' 54 " N Longitude 84 ° 21 ' 01 " W

ACREAGE PARCEL NUMBER

9.11

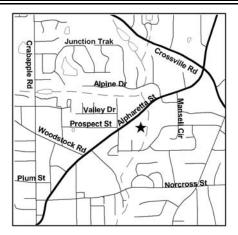
DATE LISTED

1/5/2001

LAST KNOWN PROPERTY OWNER:

Fulton County Board of Education 786 Cleveland Ave.
Atlanta, GA 30315

12199304500635



## STATUS OF CLEANUP ACTIVITIES:

Cleanup activities are being conducted for source materials, soil, and groundwater.

CLEANUP PRIORITY: The Director has designated this site as a Class V

### GA EPD DIRECTOR'S DETERMINATION REGARDING CORRECTIVE ACTION:

The Director has determined that this site requires corrective action.

# REGULATED SUBSTANCES RELEASED, AND THREATS TO HUMAN HEALTH AND ENVIRONMENT POSED BY THE RELEASE:

This site has a known release of Vinyl chloride in groundwater at levels exceeding the reportable quantity. No human exposure via drinking water is suspected from this release. The nearest drinking water well is between 1 and 2 miles from the area affected by the release.

This site has a known release of Tetrachloroethene in soil at levels exceeding the reportable quantity. This site has unlimited access. The nearest resident individual is less than 300 feet from the area affected by the release.

Substance Name	GW Soil	Substance Name	GW Soil
Cis-1,2-Dichloroethene	<b>✓</b>	Tetrachloroethene	<b>✓ ✓</b>
trans-1,2-Dichloroethene	<b>✓</b>	Trichloroethene	
Vinyl chloride	<b>✓</b>		

SITE NAME: Basket Creek Drum Disposal Site

LOCATION: 7840 Basket Creek Road

Douglasville, Douglas County, GA 30135

Latitude 33 ° 35 ' 27 " N Longitude 84 ° 48 ' 59 " W

ACREAGE PARCEL NUMBER

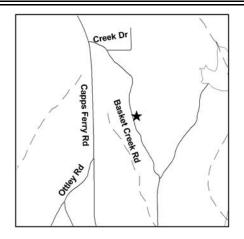
DATE LISTED

48-3-5-27 1/18/2001

## LAST KNOWN PROPERTY OWNER:

5.2

Estate of Harriett Foster c/o L. Cleaton, Executor 2704 Bonaire Terrace
Marietta, GA 30066



## STATUS OF CLEANUP ACTIVITIES:

Cleanup activities are being conducted for source materials, soil, and groundwater.

CLEANUP PRIORITY: The Director has designated this site as a Class I

### GA EPD DIRECTOR'S DETERMINATION REGARDING CORRECTIVE ACTION:

The Director has determined that this site requires corrective action.

# REGULATED SUBSTANCES RELEASED, AND THREATS TO HUMAN HEALTH AND ENVIRONMENT POSED BY THE RELEASE:

This site has a known release of Arsenic in soil at levels exceeding the reportable quantity. This site has unlimited access. The nearest resident individual is less than 300 feet from the area affected by the release.

Substance Name	GW Soil	Substance Name	GW Soil
Aroclor 1248		Arsenic	

SITE NAME: Junction Cleaners

**LOCATION:** 2635 Sandy Plains Road

Marietta, Cobb County, GA 30066

Latitude 34 ° 00 ' 54 " N Longitude 84 ° 29 ' 43 " W

ACREAGE PARCEL NUMBER

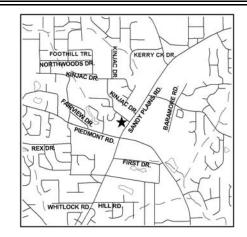
DATE LISTED

2/28/2001

1.53 16059500160

#### LAST KNOWN PROPERTY OWNER:

Sandy Plains Junction of Marietta LLC 2783 Rolling View Drive Jonesboro, GA 30236



## STATUS OF CLEANUP ACTIVITIES:

Hazardous Site Response Act cleanup levels have been met for source materials and soil. Cleanup activities are being conducted for groundwater.

CLEANUP PRIORITY: The Director has designated this site as a Class I

## GA EPD DIRECTOR'S DETERMINATION REGARDING CORRECTIVE ACTION:

The Director has determined that this site requires corrective action.

# REGULATED SUBSTANCES RELEASED, AND THREATS TO HUMAN HEALTH AND ENVIRONMENT POSED BY THE RELEASE:

This site has a known release of Tetrachloroethene in groundwater at levels exceeding the reportable quantity. This release has resulted in known human exposure greater than or equal to the MCL for Tetrachloroethene.

Substance Name	GW Soil	Substance Name	GW Soil
Acetone	<b>~</b>	Chloroform	<b>V</b>
Cis-1,2-Dichloroethene		Methyl ethyl ketone	
Methyl isobutyl ketone		Tetrachloroethene	
Trichloroethene			
			_

**SITE NAME:** Hercules, Inc.

13.34

7.8

LOCATION: 3000 Louisville Road

Savannah, Chatham County, GA 31415

Latitude 32 ° 05 ' 17 " N Longitude 81 ° 08 ' 52 " W

ACREAGE PARCEL NUMBER

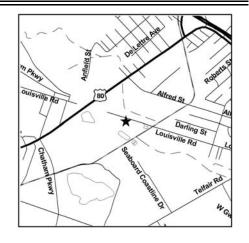
DATE LISTED 3/22/2001 3/22/2001



2-0734-01-001

2-0734-03-001

Solenis LLC 3000 Louisville Rd Savannah, GA 31415



#### STATUS OF CLEANUP ACTIVITIES:

Cleanup activities are being conducted for source materials, soil, and groundwater.

CLEANUP PRIORITY: The Director has designated this site as a Class V

## GA EPD DIRECTOR'S DETERMINATION REGARDING CORRECTIVE ACTION:

The Director has determined that this site requires corrective action.

# REGULATED SUBSTANCES RELEASED, AND THREATS TO HUMAN HEALTH AND ENVIRONMENT POSED BY THE RELEASE:

This site has a known release of Acrolein in groundwater at levels exceeding the reportable quantity. No human exposure via drinking water is suspected from this release. The nearest drinking water well is less than 0.5 miles from the area affected by the release.

This site has a known release of Cyanides (soluble salts and complexes) n.o.s. in soil at levels exceeding the reportable quantity. This site has limited access. The nearest resident individual is between 301 and 1000 feet from the area affected by the release.

Substance Name	GW Soil	Substance Name	GW Soil
1,2-Dichloropropane	<b>~</b>	1,4-Dioxane	<b>✓</b>
Acenaphthene	<b>~</b>	Acetone	
Acetone cyanohydrin		Acrolein	<b>✓</b>
Aniline		Aroclor 1254	
Asbestos		Benzene	
Benzo(a)anthracene		Benzo(a)pyrene	
Benzo(b)fluoranthene		Benzo(k)fluoranthene	
bis(2-Ethylhexyl) phthalate		Carbon disulfide	
Chrysene		Cyanides (soluble salts and complexes) n.o.s.	
DDT		Dioxin	
Endrin aldehyde		Ethylbenzene	<b>✓</b>
Fluoranthene		Formaldehyde	<b>✓</b>
Isobutyl alcohol		Lead	
Methyl ethyl ketone		Naphthalene	
N-Nitrosodimethylamine		N-Nitrosodi-n-butylamine	
Parathion		Phenanthrene	
Pyrene		Toluene	
Xylenes			

SITE NAME: Norfolk Southern - Natrochem, Inc., Site LOCATION: Dillard Road (former Cinder Street)

Savannah, Chatham County, GA 31498

Latitude 32 ° 05 ' 06 " N Longitude 81 ° 06 ' 32 " W

ACREAGE PARCEL NUMBER

3.43

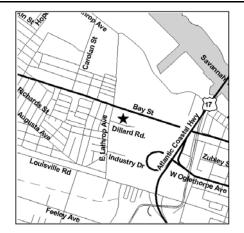
DATE LISTED

3/20/2001

LAST KNOWN PROPERTY OWNER:

2-0018-01-008

Exley Land Holdings, LLC P.O. Box 1205 Savannah, GA 31402



## STATUS OF CLEANUP ACTIVITIES:

Cleanup activities are being conducted for source materials and soil. Investigations are being conducted to determine how much cleanup is necessary for groundwater.

CLEANUP PRIORITY: The Director has designated this site as a Class II

## GA EPD DIRECTOR'S DETERMINATION REGARDING CORRECTIVE ACTION:

Pending

# REGULATED SUBSTANCES RELEASED, AND THREATS TO HUMAN HEALTH AND ENVIRONMENT POSED BY THE RELEASE:

This site has a known release of Benzene in groundwater at levels exceeding the reportable quantity. No human exposure via drinking water is suspected from this release. The nearest drinking water well is between 0.5 and 1 miles from the area affected by the release.

This site has a known release of Benzo(a)pyrene in soil at levels exceeding the reportable quantity. This site has unlimited access. The nearest resident individual is between 1001 and 3000 feet from the area affected by the release.

Substance Name	GW	Soil	Substance Name	GW Soil
Acenaphthene	✓		Acenaphthylene	
Acetone		<b>✓</b>	Benzene	
Benzo(a)anthracene		<b>✓</b>	Benzo(a)pyrene	
Benzo(b)fluoranthene		<b>✓</b>	Benzo(k)fluoranthene	
Chrysene		<b>✓</b>	Dibenzo(a,h)anthracene	
Ethylbenzene	✓	<b>✓</b>	Fluoranthene	
Fluorene	✓		Indeno(1,2,3-cd)pyrene	
Naphthalene	✓	<b>✓</b>	Phenanthrene	
Pyrene		<b>✓</b>	Toluene	
Xylenes	<b>✓</b>	<b>✓</b>		

SITE NAME: Alternate Energy Resources

LOCATION: 2736 Walden Drive

Augusta, Richmond County, GA 30904

Latitude 33 ° 27 ' 15 " N Longitude 82 ° 02 ' 14 " W

ACREAGE PARCEL NUMBER

2.64

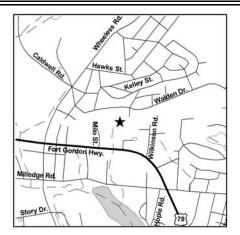
DATE LISTED

8/16/2001

LAST KNOWN PROPERTY OWNER:

056-4-163-01-0

Alternate Energy Resources 2736 Walden Drive Augusta, GA 30904



## STATUS OF CLEANUP ACTIVITIES:

Investigations are being conducted to determine how much cleanup is necessary for soil and groundwater. Cleanup activities are being conducted for source materials.

CLEANUP PRIORITY: The Director has designated this site as a Class II

## GA EPD DIRECTOR'S DETERMINATION REGARDING CORRECTIVE ACTION:

Pending

# REGULATED SUBSTANCES RELEASED, AND THREATS TO HUMAN HEALTH AND ENVIRONMENT POSED BY THE RELEASE:

This site has a known release of Vinyl chloride in groundwater at levels exceeding the reportable quantity. No human exposure via drinking water is suspected from this release. The nearest drinking water well is between 0.5 and 1 miles from the area affected by the release.

Substance Name	GW Soil	Substance Name	GW Soil
1,1,1-Trichloroethane	<b>✓</b>	1,1,2,2-Tetrachloroethane	
1,1,2-Trichloroethane	<b>✓</b>	1,1-Dichloroethane	
1,1-Dichloroethene	<b>✓</b>	1,2-Dichloroethane	
1,2-Dichloropropane	<b>✓</b>	Acetone	
Arsenic		Benzene	
Benzo(a)anthracene		Benzo(a)pyrene	
Carbon tetrachloride	<b>✓</b>	Chloroethane	
Chloroform	<b>✓</b>	Cis-1,2-Dichloroethene	
Dibenzo(a,h)anthracene		Dichloromethane	
Ethylbenzene		Indeno(1,2,3-cd)pyrene	
Methyl ethyl ketone	<b>✓</b>	Tetrachloroethene	
Tetrahydrofuran	<b>✓</b>	Toluene	
Trichloroethene	<b>✓</b>	Vinyl chloride	
Xylenes			

SITE NAME: Thermo King Corporation LOCATION: 1430 Highway 24 East

Louisville, Jefferson County, GA 30434

Latitude 33 ° 00 ' 09 " N Longitude 82 ° 23 ' 19 " W

ACREAGE PARCEL NUMBER

110

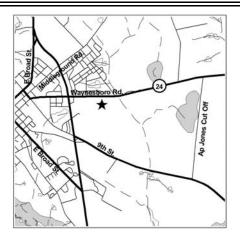
DATE LISTED

7/19/2001

#### LAST KNOWN PROPERTY OWNER:

0090-024

Thermo King Corporation 314 West 90th Street Minneapolis, MN 55420



## STATUS OF CLEANUP ACTIVITIES:

Cleanup activities are being conducted for source materials, soil, and groundwater.

CLEANUP PRIORITY: The Director has designated this site as a Class V

### GA EPD DIRECTOR'S DETERMINATION REGARDING CORRECTIVE ACTION:

The Director has determined that this site requires corrective action.

# REGULATED SUBSTANCES RELEASED, AND THREATS TO HUMAN HEALTH AND ENVIRONMENT POSED BY THE RELEASE:

This site has a known release of 1,1-Dichloroethene in groundwater at levels exceeding the reportable quantity. No human exposure via drinking water is suspected from this release. The nearest drinking water well is less than 0.5 miles from the area affected by the release.

This site has a known release of Cis-1,2 Dichloroethylene in soil at levels exceeding the reportable quantity. This site has unlimited access. The nearest resident individual is less than 300 feet from the area affected by the release.

Substance Name	GW Soil	Substance Name	GW Soil
1,1,1-Trichloroethane	<b>~</b>	1,1-Dichloroethene	<b>V V</b>
Chloroform		Cis-1,2-Dichloroethene	
p-Dioxane	<b>✓</b>	Tetrachloroethene	
Toluene	<b>✓</b> □	Trichloroethene	
Vinyl chloride			
-			

**SITE NAME:** Swainsboro Electro Plating, Inc.

**LOCATION:** Intersection of Hwy 4 and Empire Expressway

P.O. Box 710

Swainsboro, Emanuel County, GA 30401

Latitude  $32^{\circ}33'32"N$  Longitude  $82^{\circ}20'13"W$ 

ACREAGE PARCEL NUMBER

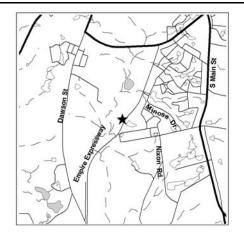
5

DATE LISTED

077 014 9/24/2001

## LAST KNOWN PROPERTY OWNER:

Swainsboro Electro Plating Inc. 170 Wanda Lane Swainsboro, GA 30401



## STATUS OF CLEANUP ACTIVITIES:

Cleanup activities are being conducted for source materials and soil. Investigations are being conducted to determine how much cleanup is necessary for groundwater.

CLEANUP PRIORITY: The Director has designated this site as a Class I

## GA EPD DIRECTOR'S DETERMINATION REGARDING CORRECTIVE ACTION:

The Director has determined that this site requires corrective action.

# REGULATED SUBSTANCES RELEASED, AND THREATS TO HUMAN HEALTH AND ENVIRONMENT POSED BY THE RELEASE:

This site has a known release of Cadmium in groundwater at levels exceeding the reportable quantity. No human exposure via drinking water is suspected from this release. The nearest drinking water well is less than 0.5 miles from the area affected by the release.

Substance Name	GW Soil	Substance Name	GW Soil
Antimony		Cadmium	<b>✓ ✓</b>
Chromium		Lead	
Nickel	<b>✓ ✓</b>	Zinc	<b>V V</b>

SITE NAME: Wolfskin Subdivision 1623 Athens Road LOCATION:

Arnoldsville, Oglethorpe County, GA 30619

Latitude  $33^{\circ}53'24"N$ Longitude 83 ° 11 ' 38 " W

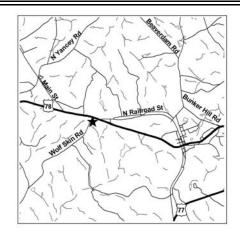
**ACREAGE** PARCEL NUMBER **DATE LISTED** 

4/22/2001

052 025 LAST KNOWN PROPERTY OWNER:

> Eugene W Spray 59 Onnie Colquitt Rd Crawford, GA 30630

1.18



## STATUS OF CLEANUP ACTIVITIES:

Cleanup activities are being conducted for source materials, soil, and groundwater.

CLEANUP PRIORITY: The Director has designated this site as a Class I

### GA EPD DIRECTOR'S DETERMINATION REGARDING CORRECTIVE ACTION:

The Director has determined that this site requires corrective action.

## REGULATED SUBSTANCES RELEASED, AND THREATS TO HUMAN HEALTH AND ENVIRONMENT POSED BY THE RELEASE:

This site has a known release of Tetrachloroethene in groundwater at levels exceeding the reportable quantity. This release has resulted in known human exposure greater than or equal to the MCL for Tetrachloroethene.

Substance Name	GW Soil	Substance Name	GW Soil
Acetic acid		Acetone	
Carbon disulfide		Methyl ethyl ketone	
p-Dichlorobenzene		Tetrachloroethene	
Toluene	<b>V</b>		

SITE NAME: Specialty Stampings, L.L.C.

LOCATION: 423 North Mill Street

Adel, Cook County, GA 31620

Latitude  $31^{\circ}$  08 '  $31^{\circ}$  N Longitude  $83^{\circ}$  25 ' 40 " W

ACREAGE	PARCEL NUMBER	DATE LISTED
0.27	A006 137	11/16/2001
2.54	A006 136	11/16/2001
1.6	A006 138	11/16/2001
6.63	A006 070	11/16/2001



#### LAST KNOWN PROPERTY OWNER:

Machine Tech, Inc.

c/o Joseph Bell, 415 North Hutchinson Avenue

Adel, GA 31620

R & D Finishing, Inc.

c/o Ronnie Sumner, PO Box 509

Adel, Georgia 31620

### STATUS OF CLEANUP ACTIVITIES:

Cleanup activities are being conducted for source materials, soil, and groundwater.

CLEANUP PRIORITY: The Director has designated this site as a Class V

### GA EPD DIRECTOR'S DETERMINATION REGARDING CORRECTIVE ACTION:

The Director has determined that this site requires corrective action.

# REGULATED SUBSTANCES RELEASED, AND THREATS TO HUMAN HEALTH AND ENVIRONMENT POSED BY THE RELEASE:

This site has a known release of Vinyl chloride in groundwater at levels exceeding the reportable quantity. No human exposure via drinking water is suspected from this release. The nearest drinking water well is less than 0.5 miles from the area affected by the release.

Substance Name	GW Soil	Substance Name	GW Soil
1,1,1-Trichloroethane	<b>✓</b>	1,1-Dichloroethane	
1,1-Dichloroethene		1,2-Dichloroethane	
Benzene		Cis-1,2-Dichloroethene	
Ethylbenzene		Lead	
Naphthalene	<b>~</b>	Nickel	
p-Dioxane	<b>~</b>	Tetrachloroethene	
Thallium		Toluene	
Trichloroethene		Vinyl chloride	
Xylenes			

SITE NAME: Busby Cleaners

LOCATION: 302 W. Memorial Drive

Hinesville, Liberty County, GA 31313

Latitude 31 ° 51 ' 07 " N Longitude 81 ° 36 ' 00 " W

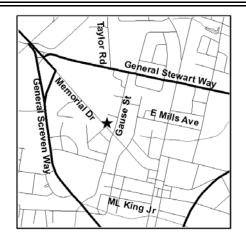
ACREAGE PARCEL NUMBER

DATE LISTED

0.59 055C 141 12/3/2001

## LAST KNOWN PROPERTY OWNER:

Liberty Prayer Chapel, Inc. 302 W. Memorial Drive Hinesville, GA 31313



## STATUS OF CLEANUP ACTIVITIES:

Cleanup activities are being conducted for source materials, soil, and groundwater.

CLEANUP PRIORITY: The Director has designated this site as a Class I

### GA EPD DIRECTOR'S DETERMINATION REGARDING CORRECTIVE ACTION:

The Director has determined that this site requires corrective action.

# REGULATED SUBSTANCES RELEASED, AND THREATS TO HUMAN HEALTH AND ENVIRONMENT POSED BY THE RELEASE:

This site has a known release of Tetrachloroethene in groundwater at levels exceeding the reportable quantity. No human exposure via drinking water is suspected from this release. The nearest drinking water well is less than 0.5 miles from the area affected by the release.

This site has a known release of Tetrachloroethene in soil at levels exceeding the reportable quantity. This site has unlimited access. The nearest resident individual is less than 300 feet from the area affected by the release.

Substance Name	GW Soil	Substance Name	GW Soil
1,1,2,2-Tetrachloroethane		Cis-1,2-Dichloroethene	
Tetrachloroethene	<b>✓</b>	trans-1,2-Dichloroethene	
Trichloroethene	<b>✓</b>		

SITE NAME: Birdsong Peanut (fka Farmers Fertilizer & Milling Co)

LOCATION: 608 East Main Street

Colquitt, Miller County, GA 31737

Latitude 31 ° 10 ' 21 " N Longitude 84 ° 43 ' 18 " W

ACREAGE PARCEL NUMBER

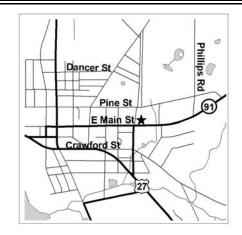
DATE LISTED

10.89 C014 027000

12/17/2001

#### LAST KNOWN PROPERTY OWNER:

Birdsong Corporation (fka Farmers Fertilizer & Milling Co.)
Post Office Box 565
Colquitt, GA 39837



### STATUS OF CLEANUP ACTIVITIES:

Hazardous Site Response Act cleanup levels have been met for source materials and soil. Cleanup activities are being conducted for groundwater.

CLEANUP PRIORITY: The Director has designated this site as a Class V

### GA EPD DIRECTOR'S DETERMINATION REGARDING CORRECTIVE ACTION:

The Director has determined that this site requires corrective action.

# REGULATED SUBSTANCES RELEASED, AND THREATS TO HUMAN HEALTH AND ENVIRONMENT POSED BY THE RELEASE:

This site has a known release of Tetrachloroethene in groundwater at levels exceeding the reportable quantity. No human exposure via drinking water is suspected from this release. The nearest drinking water well is less than 0.5 miles from the area affected by the release.

This site has a known release of Tetrachloroethene in soil at levels exceeding the reportable quantity. This site has unlimited access. The nearest resident individual is less than 300 feet from the area affected by the release.

Substance Name	GW Soil	Substance Name	GW Soil
Chromium		Selenium	<b>~</b>
Tetrachloroethene	<b>✓</b>		

SITE NAME: Candler County S.R. 121 Metter # 021-001D(SL)

LOCATION: 705 N Lewis Street

Metter, Candler County, GA 30439

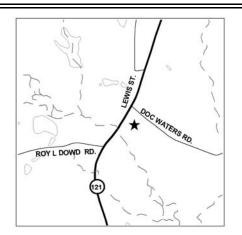
Latitude  $32^{\circ} 27' 28"N$  Longitude  $82^{\circ} 04' 03"W$ 

ACREAGE PARCEL NUMBER DATE LISTED

138.61 035-019 12/31/2001

### LAST KNOWN PROPERTY OWNER:

Candler County Board of Commissioners 705 North Lewis Street Metter, GA 30439



## STATUS OF CLEANUP ACTIVITIES:

Cleanup activities are being conducted for source materials and groundwater.

CLEANUP PRIORITY: The Director has designated this site as a Class IV

### GA EPD DIRECTOR'S DETERMINATION REGARDING CORRECTIVE ACTION:

The Director has determined that this site requires corrective action.

# REGULATED SUBSTANCES RELEASED, AND THREATS TO HUMAN HEALTH AND ENVIRONMENT POSED BY THE RELEASE:

This site has a known release of beta-Benzenehexachloride in groundwater at levels exceeding the reportable quantity. No human exposure via drinking water is suspected from this release. The nearest drinking water well is less than 0.5 miles from the area affected by the release.

Substance Name	GW Soil	Substance Name	GW Soil
Barium	<b>✓</b>	Benzene	<b>~</b>
beta-Benzenehexachloride	<b>✓</b>	Chlorobenzene	
Cis-1,2-Dichloroethene		Ethylbenzene	
Naphthalene	<b>✓</b>	p-Dichlorobenzene	<b>✓</b> □

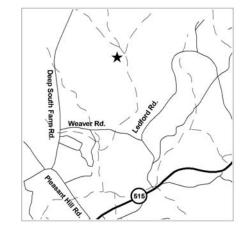
SITE NAME: Union County MSW Landfill Deep South Farm Road LOCATION:

Blairsville, Union County, GA 30512

Latitude 34 ° 53 ' 36 " N Longitude 83 ° 57 ' 35 " W

PARCEL NUMBER **ACREAGE** 8.0

**DATE LISTED** 085 002A 12/31/2001 085 011A 12/31/2001 085 011 12/31/2001



### LAST KNOWN PROPERTY OWNER:

1.4

24

**Union County** 114 Courthouse Street, Suite 1 Blairsville, GA 30512

#### STATUS OF CLEANUP ACTIVITIES:

Cleanup activities are being conducted for source materials and groundwater.

CLEANUP PRIORITY: The Director has designated this site as a Class IV

#### GA EPD DIRECTOR'S DETERMINATION REGARDING CORRECTIVE ACTION:

The Director has determined that this site requires corrective action.

## REGULATED SUBSTANCES RELEASED, AND THREATS TO HUMAN HEALTH AND ENVIRONMENT POSED BY THE RELEASE:

This site has a known release of Chromium in groundwater at levels exceeding the reportable quantity. No human exposure via drinking water is suspected from this release. The nearest drinking water well is less than 0.5 miles from the area affected by the release.

Substance Name	GW Soil	Substance Name	GW Soil
Barium	<b>V</b>	Beryllium	<b>✓</b>
Cadmium	<b>✓</b> □	Chromium	<b>✓</b>
Cis-1,2-Dichloroethene		Cobalt {reference only, not regulated substance}	<b>✓</b>
Copper		Dichlorodifluoromethane	
Dichloromethane	<b>✓</b> □	Lead	
Nickel		Thallium	<b>✓</b>
Zinc			

SITE NAME: Effingham County - SR 17 MSWLF

**LOCATION:** Watts Road

45

Guyton, Effingham County, GA 31312

Latitude 32 ° 18 ' 22 " N Longitude 81 ° 24 ' 13 " W

ACREAGE PARCEL NUMBER

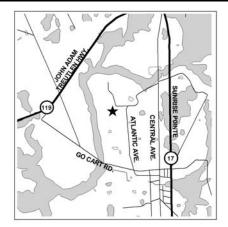
DATE LISTED

12/31/2001

LAST KNOWN PROPERTY OWNER:

0296 0009

Effingham County 601 North Laurel Street Springfield, GA 31329



## STATUS OF CLEANUP ACTIVITIES:

Cleanup activities are being conducted for source materials and groundwater.

CLEANUP PRIORITY: The Director has designated this site as a Class IV

### GA EPD DIRECTOR'S DETERMINATION REGARDING CORRECTIVE ACTION:

The Director has determined that this site requires corrective action.

# REGULATED SUBSTANCES RELEASED, AND THREATS TO HUMAN HEALTH AND ENVIRONMENT POSED BY THE RELEASE:

This site has a known release of Benzene in groundwater at levels exceeding the reportable quantity. No human exposure via drinking water is suspected from this release. The nearest drinking water well is less than 0.5 miles from the area affected by the release.

Substance Name	GW Soil	Substance Name	GW Soil
Acetone	<b>~</b>	Arsenic	
Barium		Benzene	
Carbon disulfide		Chlorobenzene	
Dibromochloropropane	<b>~</b>	Dichloromethane	
Ethylene dibromide	<b>~</b>	Methyl bromide	
Methyl ethyl ketone		Nickel	
Tetrachloroethene	<b>~</b>	Toluene	
Vanadium pentoxide		Zinc	

SITE NAME: Turner County - SR 112 Ashburn Phase 3 MSWLF

LOCATION: S. R. 112

Ashburn, Turner County, GA 31714

Latitude 31 ° 44 ' 09 " N Longitude 83 ° 34 ' 30 " W

ACREAGE PARCEL NUMBER

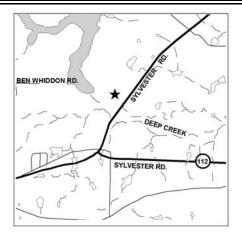
DATE LISTED

59 047 008

1/4/2002

#### LAST KNOWN PROPERTY OWNER:

Turner County 208 E. College Avenue / P. O. Box 191 Ashburn, GA 31714-0191



## STATUS OF CLEANUP ACTIVITIES:

Cleanup activities are being conducted for source materials and groundwater.

CLEANUP PRIORITY: The Director has designated this site as a Class IV

### GA EPD DIRECTOR'S DETERMINATION REGARDING CORRECTIVE ACTION:

The Director has determined that this site requires corrective action.

# REGULATED SUBSTANCES RELEASED, AND THREATS TO HUMAN HEALTH AND ENVIRONMENT POSED BY THE RELEASE:

This site has a known release of Benzene in groundwater at levels exceeding the reportable quantity. No human exposure via drinking water is suspected from this release. The nearest drinking water well is less than 0.5 miles from the area affected by the release.

Substance Name	GW Soil	Substance Name	GW Soil
Antimony		Arsenic	
Barium	<b>✓</b>	Benzene	
Beryllium	<b>✓</b>	Chlorobenzene	
Chromium	<b>✓</b>	Cobalt {reference only, not regulated substance}	
Copper	<b>✓</b>	Lead	
Mercury	$\checkmark$	Naphthalene	
Nickel	<b>✓</b>	Thallium	
Vanadium {reference only, not regulated substance}	<b>✓</b>	Zinc	

SITE NAME: Durand MSW Landfill

LOCATION: Ogletree Road

Durand, Meriwether County, GA 30222

Latitude 32 ° 57 ' 57 " N Longitude 84 ° 46 ' 50 " W

ACREAGE PARCEL NUMBER

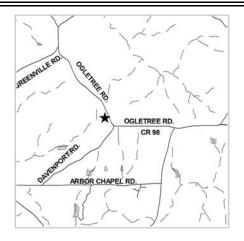
DATE LISTED

84.2 060 003 001 1/4/2002

### LAST KNOWN PROPERTY OWNER:

Meriwether County P. O. Box 428

Greenville, GA 30222-0428



## STATUS OF CLEANUP ACTIVITIES:

Cleanup activities are being conducted for source materials and groundwater.

CLEANUP PRIORITY: The Director has designated this site as a Class IV

### GA EPD DIRECTOR'S DETERMINATION REGARDING CORRECTIVE ACTION:

The Director has determined that this site requires corrective action.

# REGULATED SUBSTANCES RELEASED, AND THREATS TO HUMAN HEALTH AND ENVIRONMENT POSED BY THE RELEASE:

This site has a known release of Tetrachloroethene in groundwater at levels exceeding the reportable quantity. No human exposure via drinking water is suspected from this release. The nearest drinking water well is less than 0.5 miles from the area affected by the release.

Substance Name	GW Soil	Substance Name	GW Soil
1,1-Dichloroethane	<b>✓</b>	Acetone	<b>~</b>
Barium		Benzene	
Beryllium		Cadmium	
Chromium		Cis-1,2-Dichloroethene	
Cobalt {reference only, not regulated substance}		Copper	
Dibromochloropropane		Dichloromethane	
Diethyl phthalate		Ethylene dibromide	
Lead	<b>✓</b>	Methyl chloride	
Methyl ethyl ketone	<b>✓</b>	Nickel	
p-Dichlorobenzene	<b>✓</b>	Tetrachloroethene	
Trichloroethene		Zinc	

SITE NAME: Buford - McEver Road MSWLF

**LOCATION:** Peachtree Industrial Blvd. / McEver Road

Buford, Gwinnett County, GA 30518

Latitude 34 ° 07 ' 42 " N Longitude 84 ° 00 ' 59 " W

ACREAGE PARCEL NUMBER

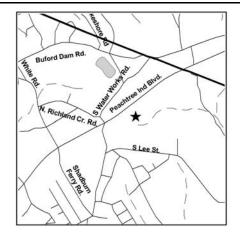
DATE LISTED

1/4/2002

102.99 R7303 003

LAST KNOWN PROPERTY OWNER:

City of Buford 95 Scott Street Buford, GA 30518



## STATUS OF CLEANUP ACTIVITIES:

Cleanup activities are being conducted for source materials and groundwater.

CLEANUP PRIORITY: The Director has designated this site as a Class IV

#### GA EPD DIRECTOR'S DETERMINATION REGARDING CORRECTIVE ACTION:

The Director has determined that this site requires corrective action.

# REGULATED SUBSTANCES RELEASED, AND THREATS TO HUMAN HEALTH AND ENVIRONMENT POSED BY THE RELEASE:

This site has a known release of Vinyl chloride in groundwater at levels exceeding the reportable quantity. No human exposure via drinking water is suspected from this release. The nearest drinking water well is between 1 and 2 miles from the area affected by the release.

Substance Name	GW Soil	Substance Name	GW Soil
1,1-Dichloroethane	<b>~</b>	1,2-Dichloroethane	<b>✓</b> □
Acetone	<b>~</b>	Benzene	<b>✓</b> □
Beryllium	<b>~</b>	Chlorobenzene	
Chloroform	<b>~</b>	Cis-1,2-Dichloroethene	<b>✓</b> □
Dichloromethane	<b>~</b>	Lead	
Mercury	<b>~</b>	Nickel	
p-Dichlorobenzene	<b>~</b>	Tetrachloroethene	
Trichloroethene		Vinyl chloride	
Xylenes	<b>~</b>		

SITE NAME: Sugar Hill - Appling Road MSWLF

LOCATION: Appling Road

Sugar Hill, Gwinnett County, GA 30518

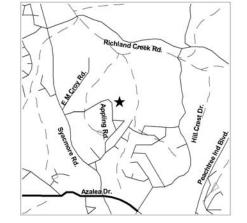
Latitude  $34^{\circ} 07' 15" N$  Longitude  $84^{\circ} 02' 16" W$ 

ACREAGE PARCEL NUMBER DATE LISTED

 27.7
 R7323 003
 1/4/2002

 6.58
 R7323 024
 1/4/2002

 6.2
 R7323 026
 1/4/2002



### LAST KNOWN PROPERTY OWNER:

Town of Sugar Hill 4988 W. Broad Street Sugar Hill, GA 30518

### STATUS OF CLEANUP ACTIVITIES:

Cleanup activities are being conducted for source materials and groundwater.

CLEANUP PRIORITY: The Director has designated this site as a Class IV

#### GA EPD DIRECTOR'S DETERMINATION REGARDING CORRECTIVE ACTION:

The Director has determined that this site requires corrective action.

# REGULATED SUBSTANCES RELEASED, AND THREATS TO HUMAN HEALTH AND ENVIRONMENT POSED BY THE RELEASE:

This site has a known release of Vinyl chloride in groundwater at levels exceeding the reportable quantity. No human exposure via drinking water is suspected from this release. The nearest drinking water well is between 0.5 and 1 miles from the area affected by the release.

Substance Name	GW Soil	Substance Name	GW Soil
1,1-Dichloroethane	<b>~</b>	Arsenic	
Benzene	<b>~</b>	Cadmium	
Chlorobenzene	<b>~</b>	Chloroethane	
Cis-1,2-Dichloroethene	<b>~</b>	Ethylbenzene	
p-Dichlorobenzene	<b>~</b>	Tetrachloroethene	
Toluene		Trichloroethene	
Vinyl chloride	<b>~</b>	Xylenes	

SITE NAME: Crawford County - SR 341 / Hopewell Road MSWLF

LOCATION: Fairplay Hill Road

Musella, Crawford County, GA 31050

Latitude 32 ° 46 ' 35 " N Longitude 84 ° 00 ' 06 " W

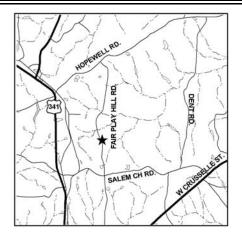
ACREAGE PARCEL NUMBER

DATE LISTED

55.35 C052 027 1/7/2002

#### LAST KNOWN PROPERTY OWNER:

Crawford County
P. O. Box 1059
Roberta, GA 31078



## STATUS OF CLEANUP ACTIVITIES:

Cleanup activities are being conducted for source materials and groundwater.

CLEANUP PRIORITY: The Director has designated this site as a Class IV

### GA EPD DIRECTOR'S DETERMINATION REGARDING CORRECTIVE ACTION:

The Director has determined that this site requires corrective action.

# REGULATED SUBSTANCES RELEASED, AND THREATS TO HUMAN HEALTH AND ENVIRONMENT POSED BY THE RELEASE:

This site has a known release of Tetrachloroethene in groundwater at levels exceeding the reportable quantity. No human exposure via drinking water is suspected from this release. The nearest drinking water well is between 0.5 and 1 miles from the area affected by the release.

Substance Name	GW Soil	Substance Name	GW Soil
1,1,1-Trichloroethane		1,1-Dichloroethane	<b>V</b>
1,1-Dichloroethene	<b>✓</b>	Acetone	<b>~</b>
Benzene	<b>✓</b>	Chloroethane	<b>~</b>
Cobalt {reference only, not regulated substance}	<b>✓</b>	Dichloromethane	
Lead	<b>✓</b>	Nickel	
p-Dichlorobenzene	<b>✓</b>	Tetrachloroethene	<b>✓</b> □
Trichloroethene	<b>✓</b>	Trichlorofluoromethane	
Vanadium {reference only, not regulated substance}	<b>✓</b>	Xylenes	
Zinc	<b>✓</b>		

SITE NAME: Alma - Radio Station Road MSWLF

**LOCATION:** Radio Station Road

Alma, Bacon County, GA 31510

Latitude  $31^{\circ}31'13"N$  Longitude  $82^{\circ}26'05"W$ 

ACREAGE PARCEL NUMBER

DATE LISTED

1/1/2002

LAST KNOWN PROPERTY OWNER:

043237006

City of Alma P. O. Box 429 Alma, GA 31510

17.89



## STATUS OF CLEANUP ACTIVITIES:

Cleanup activities are being conducted for source materials and groundwater.

CLEANUP PRIORITY: The Director has designated this site as a Class IV

### GA EPD DIRECTOR'S DETERMINATION REGARDING CORRECTIVE ACTION:

The Director has determined that this site requires corrective action.

# REGULATED SUBSTANCES RELEASED, AND THREATS TO HUMAN HEALTH AND ENVIRONMENT POSED BY THE RELEASE:

This site has a known release of Vinyl chloride in groundwater at levels exceeding the reportable quantity. No human exposure via drinking water is suspected from this release. The nearest drinking water well is between 0.5 and 1 miles from the area affected by the release.

Substance Name	GW Soil	Substance Name	GW Soil
Arsenic	<b>✓</b> □	Barium	<b>✓</b> □
Cadmium	<b>✓</b> □	Carbon disulfide	<b>✓</b> □
Chlorobenzene	<b>~</b>	Ethylene dibromide	<b>✓</b> □
Lead	<b>✓</b> □	p-Dichlorobenzene	
Vinyl chloride	<b>✓</b> □	Xylenes	
Zinc	<b>✓</b> □		

SITE NAME: Cairo - 6th Avenue (SL) MSWLF

LOCATION: 6th Avenue

Cairo, Grady County, GA 31728

Latitude 30 ° 52 ' 55 " N Longitude 84 ° 13 ' 42 " W

ACREAGE PARCEL NUMBER

DATE LISTED

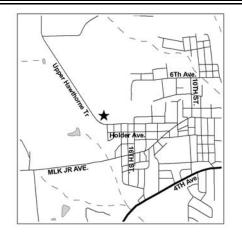
1/7/2002

LAST KNOWN PROPERTY OWNER:

00530011

City of Cairo P. O. Box 29 Cairo, GA 31728

139.25



## STATUS OF CLEANUP ACTIVITIES:

Cleanup activities are being conducted for source materials and groundwater.

CLEANUP PRIORITY: The Director has designated this site as a Class IV

### GA EPD DIRECTOR'S DETERMINATION REGARDING CORRECTIVE ACTION:

The Director has determined that this site requires corrective action.

# REGULATED SUBSTANCES RELEASED, AND THREATS TO HUMAN HEALTH AND ENVIRONMENT POSED BY THE RELEASE:

This site has a known release of Vinyl chloride in groundwater at levels exceeding the reportable quantity. No human exposure via drinking water is suspected from this release. The nearest drinking water well is between 2 and 3 miles from the area affected by the release.

Substance Name	GW Soil	Substance Name	GW Soil
alpha-Benzenehexachloride	<b>✓</b>	Arsenic	
Barium		Benzene	
Beryllium		Cadmium	
Chromium		Cis-1,2-Dichloroethene	
Dichloromethane		Ethylbenzene	
Lead		Mercury	
Nickel		p-Dichlorobenzene	
Tetrachloroethene		trans-1,2-Dichloroethene	
Trichloroethene		Vinyl chloride	
Xylenes		Zinc	

# GEORGIA ENVIRONMENTAL PROTECTION DIVISION HAZARDOUS SITE INVENTORY

Site Number

10722

SITE NAME: Johnson County - SR 15 Wrightsville Ph 2 (SL) MSWLF

LOCATION: SR 15

Wrightsville, Johnson County, GA 31096

Latitude 32 ° 40 ' 55 " N Longitude 82 ° 42 ' 36 " W

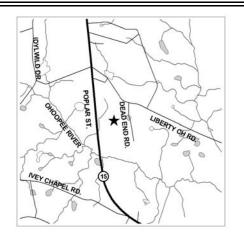
ACREAGE PARCEL NUMBER DATE LISTED

 39.76
 026 122
 1/7/2002

 36
 026 038
 1/7/2002

### LAST KNOWN PROPERTY OWNER:

Johnson County
P. O. Box 269
Wrightsville, GA 31096



### STATUS OF CLEANUP ACTIVITIES:

Cleanup activities are being conducted for source materials and groundwater.

CLEANUP PRIORITY: The Director has designated this site as a Class IV

## GA EPD DIRECTOR'S DETERMINATION REGARDING CORRECTIVE ACTION:

The Director has determined that this site requires corrective action.

# REGULATED SUBSTANCES RELEASED, AND THREATS TO HUMAN HEALTH AND ENVIRONMENT POSED BY THE RELEASE:

This site has a known release of Vinyl chloride in groundwater at levels exceeding the reportable quantity. No human exposure via drinking water is suspected from this release. The nearest drinking water well is less than 0.5 miles from the area affected by the release.

Substance Name	GW Soil	Substance Name	GW Soil
Benzene	<b>✓</b>	Chlorobenzenes	
Cis-1,2-Dichloroethene		Vinyl chloride	

SITE NAME: Sumter County Landfill LOCATION: 324 McMath Mill Road

Americus, Sumter County, GA 31709

Latitude 32 ° 03 ' 55 " N Longitude 84 ° 16 ' 40 " W

ACREAGE PARCEL NUMBER

605.71

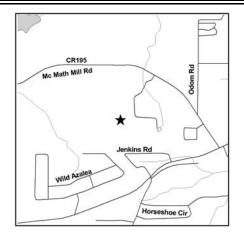
DATE LISTED

1/11/2002

LAST KNOWN PROPERTY OWNER:

Sumter County 605 Spring Street / P. O. Box 295 Americus, GA 31709

2704 151 3



## STATUS OF CLEANUP ACTIVITIES:

Cleanup activities are being conducted for source materials and groundwater.

CLEANUP PRIORITY: The Director has designated this site as a Class IV

### GA EPD DIRECTOR'S DETERMINATION REGARDING CORRECTIVE ACTION:

The Director has determined that this site requires corrective action.

# REGULATED SUBSTANCES RELEASED, AND THREATS TO HUMAN HEALTH AND ENVIRONMENT POSED BY THE RELEASE:

This site has a known release of Mercury in groundwater at levels exceeding the reportable quantity. No human exposure via drinking water is suspected from this release. The nearest drinking water well is less than 0.5 miles from the area affected by the release.

Substance Name	GW Soil	Substance Name	GW Soil
1,1-Dichloroethane	<b>✓</b>	Barium	
Benzene		Cadmium	
Dichloromethane		Ethylene dibromide	
Lead		Mercury	
Nickel		Selenium	
Tetrachloroethene		Thallium	
Trichloroethene		Vinyl chloride	
Xylenes	<b>✓</b>	Zinc	<b>V</b>

SITE NAME: Taylor's Dry Cleaning LOCATION: 2708 Peach Orchard Road

Augusta, Richmond County, GA 30906

Latitude 33° 25 ' 13 " N Longitude 82° 01 ' 10 " W

ACREAGE PARCEL NUMBER

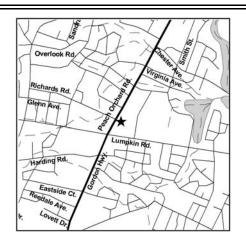
DATE LISTED

13.3 098-3-245-00-0

1/7/2002

#### LAST KNOWN PROPERTY OWNER:

Consolidated Investment LP c/o Brookside Properties 2002 Richard Jones Road, Suite 200-C Nashville, TN 37215



### STATUS OF CLEANUP ACTIVITIES:

Investigations are being conducted to determine how much cleanup is necessary for source materials, soil, and groundwater.

CLEANUP PRIORITY: The Director has designated this site as a Class II

## GA EPD DIRECTOR'S DETERMINATION REGARDING CORRECTIVE ACTION:

Pending

# REGULATED SUBSTANCES RELEASED, AND THREATS TO HUMAN HEALTH AND ENVIRONMENT POSED BY THE RELEASE:

This site has a suspected release of Tetrachloroethene in groundwater at levels exceeding the reportable quantity. This release has resulted in suspected human exposure.

Substance Name	GW Soil	Substance Name	GW Soil
1,1,1-Trichloroethane	<b>✓</b>	Cis-1,2-Dichloroethene	
Tetrachloroethene	<b>✓</b>	Trichloroethene	<b>~</b>

SITE NAME: Isdell's Used Car Lot LOCATION: 2522 Peach Orchard Road

Augusta, Richmond County, GA 30906

Latitude 33 ° 25 ' 39 " N Longitude 82 ° 00 ' 58 " W

ACREAGE PARCEL NUMBER

0.52

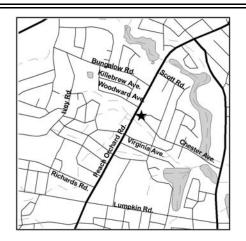
DATE LISTED

1/22/2002



098-2-098-00-0

Michael Isdell 2532 Peach Orchard Road Augusta, GA 30906



## STATUS OF CLEANUP ACTIVITIES:

Investigations are being conducted to determine how much cleanup is necessary for source materials, soil, and groundwater.

CLEANUP PRIORITY: The Director has designated this site as a Class II

## GA EPD DIRECTOR'S DETERMINATION REGARDING CORRECTIVE ACTION:

Pending

# REGULATED SUBSTANCES RELEASED, AND THREATS TO HUMAN HEALTH AND ENVIRONMENT POSED BY THE RELEASE:

This site has a known release of Tetrachloroethene in groundwater at levels exceeding the reportable quantity. This release has resulted in suspected human exposure.

Substance Name	GW Soil	Substance Name	GW Soil
Benzene	<b>✓ ✓</b>	Carbon disulfide	
Cis-1,2-Dichloroethene	<b>✓</b>	Dichloromethane	
Tetrachloroethene	<b>✓</b>	Toluene	
Trichloroethene	<b>✓</b>	Trichlorofluoromethane	

SITE NAME: One-Hour Cleanerizing LOCATION: 2618 Peach Orchard Road

Augusta, Richmond County, GA 30904

Latitude  $33^{\circ} 25' 26" N$  Longitude  $82^{\circ} 01' 08" W$ 

ACREAGE PARCEL NUMBER

DATE LISTED

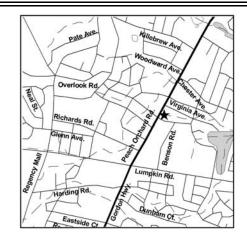
2/25/2002

### LAST KNOWN PROPERTY OWNER:

098-4-040-00-0

Mr. John Force 2356 Washington Road Augusta, GA 30904

1.11



## STATUS OF CLEANUP ACTIVITIES:

Investigations are being conducted to determine how much cleanup is necessary for source materials, soil, and groundwater.

CLEANUP PRIORITY: The Director has designated this site as a Class II

## GA EPD DIRECTOR'S DETERMINATION REGARDING CORRECTIVE ACTION:

Pending

# REGULATED SUBSTANCES RELEASED, AND THREATS TO HUMAN HEALTH AND ENVIRONMENT POSED BY THE RELEASE:

This site has a known release of Tetrachloroethene in groundwater at levels exceeding the reportable quantity. This release has resulted in suspected human exposure.

Substance Name	GW Soil	Substance Name	GW Soil
Acetone		Carbon disulfide	
Cis-1,2-Dichloroethene	<b>✓</b>	Dichloromethane	
Tetrachloroethene	<b>✓</b>	Trichloroethene	
Trichlorofluoromethane		Vinyl chloride	<b>✓</b> □

SITE NAME: BWAY Drum Site

LOCATION: corner of Highway 84 West and

Charley Smith (aka Woodlake) Dr. Homerville, Clinch County, GA 31634

Latitude 31 ° 01 ' 55 " N Longitude 82 ° 46 ' 26 " W

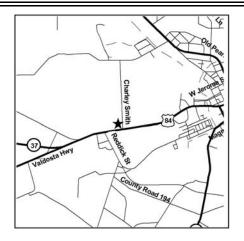
ACREAGE PARCEL NUMBER

DATE LISTED

29.55 063 026 3/1/2002

## LAST KNOWN PROPERTY OWNER:

Brockway Standard 8607 Roberts Drive Atlanta, GA 30350



## STATUS OF CLEANUP ACTIVITIES:

Cleanup activities are being conducted for source materials, soil, and groundwater.

CLEANUP PRIORITY: The Director has designated this site as a Class V

### GA EPD DIRECTOR'S DETERMINATION REGARDING CORRECTIVE ACTION:

The Director has determined that this site requires corrective action.

# REGULATED SUBSTANCES RELEASED, AND THREATS TO HUMAN HEALTH AND ENVIRONMENT POSED BY THE RELEASE:

This site has a known release of Methyl ethyl ketone in groundwater at levels exceeding the reportable quantity. No human exposure via drinking water is suspected from this release. The nearest drinking water well is less than 0.5 miles from the area affected by the release.

Substance Name	GW Soil	Substance Name	GW Soil
1,1,1-Trichloroethane		1,1-Dichloroethene	<b>~</b>
Chloroethane		Cumene	
Ethylbenzene		Methyl ethyl ketone	<b>✓ ✓</b>
Naphthalene		Toluene	<b>✓</b> □
Vinyl chloride	<b>~</b>	Xylenes	

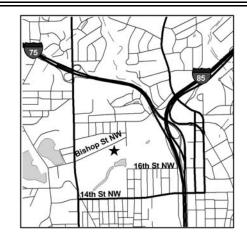
SITE NAME: National Smelting and Refining

**LOCATION:** 400 & 430 Bishop Street

Atlanta, Fulton County, GA 30318

Latitude	33 ° 47	' 34 " N	Longitude	84 ° 24 '	07 " W

ACREAGE	PARCEL NUMBER	DATE LISTED
2.31	17-0148-LL-0065	10/8/2009
0.4729	17-0148-0003-022-8	3/5/2002
1	17-0148-LL-0099	3/5/2002
2.48	17-0148-LL-040-4	3/5/2002
1.1305	17-0148-LL-007-3	3/5/2002
2.0357	17-0148-LL-008-1	3/5/2002



### LAST KNOWN PROPERTY OWNER:

Atlanta Forge & Foundry Co.; c/o Harry Jenkins

640 Angier Ave

Atlanta, GA 30308

Norfolk Southern Railway Company c/o F.

Kennedy Hall, Registered Agent

577 Mulberry St. 1500 Chtr Med

Macon, GA 31201

#### STATUS OF CLEANUP ACTIVITIES:

Cleanup activities are being conducted for source materials and soil. Investigations are being conducted to determine how much cleanup is necessary for groundwater.

CLEANUP PRIORITY: The Director has designated this site as a Class II

### GA EPD DIRECTOR'S DETERMINATION REGARDING CORRECTIVE ACTION:

Pending

# REGULATED SUBSTANCES RELEASED, AND THREATS TO HUMAN HEALTH AND ENVIRONMENT POSED BY THE RELEASE:

This site has a known release of Lead in soil at levels exceeding the reportable quantity. This site has limited access. The nearest resident individual is less than 300 feet from the area affected by the release.

Substance Name	GW Soil	Substance Name	GW Soil
Antimony		Aroclor 1254	
Arsenic		Barium	
Benzene		Benzo(a)pyrene	
Cadmium	<b>✓ ✓</b>	Chromium	
Copper		Ethylbenzene	
Lead	<b>✓ ✓</b>	Manganese, tricarbonyl methylcyclopentadienyl	
Mercury		Naphthalene	
Nickel		Selenium	
Silver		Thallium	
Toluene		Xylenes	
Zinc			

SITE NAME: C & D Technologies, Inc. 1835 Industrial Boulevard LOCATION:

Convers, Rockdale County, GA 30012

Latitude  $33^{\circ}40'33"N$ Longitude 84 ° 02 ' 49 " W

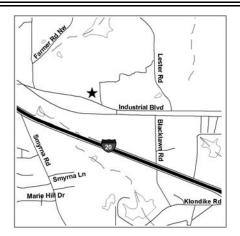
**ACREAGE** PARCEL NUMBER

8.27

**DATE LISTED** 3/27/2002 0220010023

#### LAST KNOWN PROPERTY OWNER:

C & D Power Systems, Inc. 1400 Union Meeting Road Blue Bell, PA 19422



EPD received notification of a release to the following property(s), and determined on the indicated date that the property should be sublisted as part of this site.

**PARCEL NAME** ACREAGE PARCEL NUMBER DATE LISTED

Rockdale Ind Blvd / Sigman Rd / 67 Ac

65.54 0220010024 & 0220010022

9/17/2003

## STATUS OF CLEANUP ACTIVITIES:

Cleanup activities are being conducted for source materials and groundwater. Hazardous Site Response Act cleanup levels have been met for soil.

CLEANUP PRIORITY: The Director has designated this site as a Class V

## GA EPD DIRECTOR'S DETERMINATION REGARDING CORRECTIVE ACTION:

The Director has determined that this site requires corrective action.

## REGULATED SUBSTANCES RELEASED, AND THREATS TO HUMAN HEALTH AND ENVIRONMENT POSED BY THE RELEASE:

This site has a known release of Lead in groundwater at levels exceeding the reportable quantity. No human exposure via drinking water is suspected from this release. The nearest drinking water well is between 0.5 and 1 miles from the area affected by the release.

Substance Name	GW Soil	Substance Name	GW Soil
Dichloroethylene, N.O.S.	<b>✓</b>	Lead	
Tetrachloroethene	<b>✓</b>	Trichloroethene	<b>~</b>

014/ 0-11

SITE NAME: Albany MGP, Former

N. Front Street at W. Society Avenue LOCATION:

Albany, Dougherty County, GA 31701

Latitude 31 ° 35 ' 11 " N Longitude 84 ° 08 ' 52 " W

**ACREAGE** PARCEL NUMBER

**DATE LISTED** Book 7 Page 346 Map KK

6/24/2002

LAST KNOWN PROPERTY OWNER:

City of Albany P.O. Box 447 Albany, GA 31702

12



## STATUS OF CLEANUP ACTIVITIES:

Cleanup activities are being conducted for source materials, soil, and groundwater.

CLEANUP PRIORITY: The Director has designated this site as a Class II

### GA EPD DIRECTOR'S DETERMINATION REGARDING CORRECTIVE ACTION:

Pending

## REGULATED SUBSTANCES RELEASED, AND THREATS TO HUMAN HEALTH AND ENVIRONMENT POSED BY THE RELEASE:

This site has a known release of Beryllium in groundwater at levels exceeding the reportable quantity. No human exposure via drinking water is suspected from this release. The nearest drinking water well is less than 0.5 miles from the area affected by the release.

CW Call

Substance Name	GW	Soil	Substance Name	GW	Soil
Acenaphthene	<b>✓</b>	<b>✓</b>	Acenaphthylene	<b>✓</b>	
Anthracene		<b>✓</b>	Aroclor 1260		<b>✓</b>
Arsenic		<b>✓</b>	Barium	<b>✓</b>	✓
Benzene	<b>✓</b>	<b>✓</b>	Benzo(a)anthracene		<b>✓</b>
Benzo(a)pyrene		<b>✓</b>	Benzo(b)fluoranthene		<b>✓</b>
Benzo(ghi)perylene		<b>✓</b>	Benzo(k)fluoranthene		<b>✓</b>
Beryllium	<b>✓</b>		Cadmium	<b>✓</b>	
Chromium	<b>✓</b>		Chrysene		✓
Cis-1,2-Dichloroethene	<b>✓</b>		Copper	<b>✓</b>	<b>✓</b>
Cumene	<b>✓</b>		Cyanides (soluble salts and complexes) n.o.s.	<b>✓</b>	
Endosulfan-II		<b>✓</b>	Endrin		<b>✓</b>
Ethylbenzene	<b>✓</b>		Fluoranthene		<b>✓</b>
Fluorene	<b>✓</b>	<b>✓</b>	Heptachlor epoxide		<b>✓</b>
Indeno(1,2,3-cd)pyrene		<b>✓</b>	Lead		✓
Manganese, tricarbonyl methylcyclopentadienyl	<b>✓</b>	<b>✓</b>	Mercury	<b>✓</b>	
Naphthalene	<b>✓</b>	<b>✓</b>	Nickel	<b>✓</b>	
Phenanthrene	<b>✓</b>	<b>✓</b>	Pyrene		<b>✓</b>
Silver	<b>✓</b>		Styrene	<b>✓</b>	
Tetrachloroethene	<b>✓</b>		Toluene	<b>✓</b>	✓
Trichloroethene	<b>✓</b>		Vinyl chloride	<b>✓</b>	
Xylenes	<b>✓</b>		Zinc	<b>✓</b>	<b>✓</b>

SITE NAME: Atlantic Cotton Mills LOCATION: 2486 Mailey Ave

Macon, Bibb County, GA 31208

Latitude 32 ° 50 ' 31 " N Longitude 83 ° 39 ' 25 " W

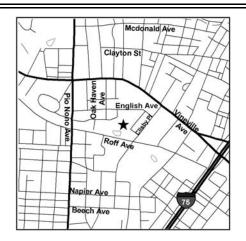
ACREAGE PARCEL NUMBER

DATE LISTED

8.5 P073-0016 5/22/2002

#### LAST KNOWN PROPERTY OWNER:

Corporation of Mercer University, c/o William G. Solomon, IV, Registered Agent 1400 Coleman Ave Macon, GA 31201



#### STATUS OF CLEANUP ACTIVITIES:

Cleanup activities are being conducted for source materials, soil, and groundwater.

CLEANUP PRIORITY: The Director has designated this site as a Class V

## GA EPD DIRECTOR'S DETERMINATION REGARDING CORRECTIVE ACTION:

The Director has determined that this site requires corrective action.

## REGULATED SUBSTANCES RELEASED, AND THREATS TO HUMAN HEALTH AND ENVIRONMENT POSED BY THE RELEASE:

This site has a known release of Lead in groundwater at levels exceeding the reportable quantity. No human exposure via drinking water is suspected from this release. The nearest drinking water well is between 1 and 2 miles from the area affected by the release.

This site has a known release of Arsenic in soil at levels exceeding the reportable quantity. This site has unlimited access. The nearest resident individual is less than 300 feet from the area affected by the release.

Substance Name	GW Soil	Substance Name	GW Soil
1,1,1-Trichloroethane		Acetone	
Arsenic	<b>✓</b>	Barium	<b>✓ ✓</b>
Benzene	<b>✓</b>	Cadmium	<b>✓</b>
Chromium	<b>✓</b>	Ethylbenzene	
Lead		Mercury	
Naphthalene		Selenium	<b>✓</b> □
Tetrachloroethene	<b>✓</b>	Toluene	
Xylenes			

SITE NAME: O'Neill Manufacturing, Inc. LOCATION: 102 Anderson Street

Rome, Floyd County, GA 30161

Latitude 34 ° 16 ' 10 " N Longitude 85 ° 09 ' 20 " W

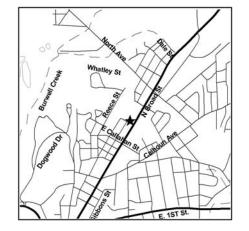
Latitude 34 16 10 N Longitude 65 09 20 W

 ACREAGE
 PARCEL NUMBER
 DATE LISTED

 1.74
 1242
 7/30/2002

 7.35
 1241
 7/30/2002

 0.79
 1211
 7/30/2002



### LAST KNOWN PROPERTY OWNER:

O'Neill Manufacturing, Inc. C/O J. Bryant Durham Jr.

711 Broad Street Rome, GA 30161

#### STATUS OF CLEANUP ACTIVITIES:

Investigations are being conducted to determine how much cleanup is necessary for source materials, soil, and groundwater.

CLEANUP PRIORITY: The Director has designated this site as a Class II

#### GA EPD DIRECTOR'S DETERMINATION REGARDING CORRECTIVE ACTION:

Pending

# REGULATED SUBSTANCES RELEASED, AND THREATS TO HUMAN HEALTH AND ENVIRONMENT POSED BY THE RELEASE:

This site has a known release of Arsenic in groundwater at levels exceeding the reportable quantity. No human exposure via drinking water is suspected from this release. The nearest drinking water well is between 1 and 2 miles from the area affected by the release.

Substance Name	GW Soil	Substance Name	GW Soil
Acetone		Arsenic	<b>V</b>
Barium		Benzene	
bis(2-Ethylhexyl) phthalate		Butyl benzyl phthalate	
Chloroethane		Chloroform	
Chromium		Cumene	
Dibromochloromethane		Dichlorobromomethane	
Dioxin		Ethylbenzene	
Lead		Mercury	
Methyl chloride		Naphthalene	
Pentachlorophenol		Pyrene	
Selenium		Silver	
Tetrachloroethene		Toluene	
Trichloroethene		Xylenes	

**SITE NAME:** Daniel Measurement and Control, Inc.

LOCATION: 19267 Highway 301 North

Statesboro, Bulloch County, GA 30458

Latitude 32°29' 13"N Longitude 81°43' 44"W

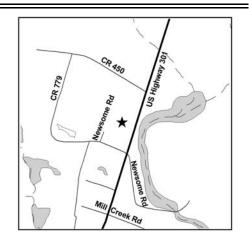
ACREAGE PARCEL NUMBER

DATE LISTED

6.59 MS79000002 000 33 MS79000001 000 7/31/2002 7/31/2002

## LAST KNOWN PROPERTY OWNER:

Brodie Meter Co LLC P O Box 450 Statesboro, GA 30459



### STATUS OF CLEANUP ACTIVITIES:

Hazardous Site Response Act cleanup levels have been met for source materials and soil. Cleanup activities are being conducted for groundwater.

CLEANUP PRIORITY: The Director has designated this site as a Class V

## GA EPD DIRECTOR'S DETERMINATION REGARDING CORRECTIVE ACTION:

The Director has determined that this site requires corrective action.

# REGULATED SUBSTANCES RELEASED, AND THREATS TO HUMAN HEALTH AND ENVIRONMENT POSED BY THE RELEASE:

This site has a known release of Benzene in groundwater at levels exceeding the reportable quantity. No human exposure via drinking water is suspected from this release. The nearest drinking water well is less than 0.5 miles from the area affected by the release.

Substance Name	GW Soil	Substance Name	GW Soil
1,1,1-Trichloroethane	<b>✓</b>	1,1-Dichloroethane	
Acetone		Benzene	
Ethylbenzene	<b>✓</b>	Toluene	
Trichloroethene		Xylenes	

**SITE NAME:** Unitog Company Facility (Former)

14F - 0084 - LL019

LOCATION: 25-C Enterprise Blvd. SW

Atlanta, Fulton County, GA 30336

Latitude 33 ° 45 ' 18 " N Longitude 84 ° 33 ' 03 " W

ACREAGE PARCEL NUMBER

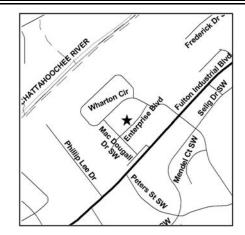
4.56

DATE LISTED

9/19/2002

LAST KNOWN PROPERTY OWNER:

Selig Enterprises, Inc. 1100 Spring Street, NW, Suite 550 Atlanta, GA 30309



## STATUS OF CLEANUP ACTIVITIES:

Cleanup activities are being conducted for source materials, soil, and groundwater.

CLEANUP PRIORITY: The Director has designated this site as a Class V

### GA EPD DIRECTOR'S DETERMINATION REGARDING CORRECTIVE ACTION:

The Director has determined that this site requires corrective action.

# REGULATED SUBSTANCES RELEASED, AND THREATS TO HUMAN HEALTH AND ENVIRONMENT POSED BY THE RELEASE:

This site has a known release of Vinyl chloride in groundwater at levels exceeding the reportable quantity. No human exposure via drinking water is suspected from this release. The nearest drinking water well is between 2 and 3 miles from the area affected by the release.

Substance Name	GW Soil	Substance Name	GW Soil
Acetone	<b>✓ ✓</b>	Benzene	<b>✓</b> □
Carbon disulfide		Chlorobenzene	
Chloroform	<b>~</b>	Cis-1,2-Dichloroethene	<b>✓ ✓</b>
Dichloromethane	<b>~</b>	Tetrachloroethene	<b>~</b>
Toluene	<b>~</b>	Trichloroethene	
Vinyl chloride	<b>✓</b> □	Xylenes	

SITE NAME: Chem-Am

1.53

**LOCATION:** 3562 Hogansville Road (Highway 29)

LaGrange, Troup County, GA 30241

Latitude 33 ° 03 ' 36 " N Longitude 84 ° 58 ' 26 " W

ACREAGE PARCEL NUMBER

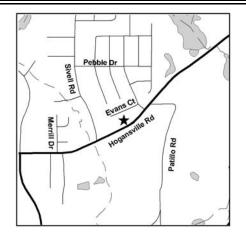
DATE LISTED

9/23/2002

LAST KNOWN PROPERTY OWNER:

039-2A-000-031

Mingledorffs, Inc. 6675 Jones Mill Court Norcross, GA 30092



## STATUS OF CLEANUP ACTIVITIES:

Investigations are being conducted to determine how much cleanup is necessary for source materials, soil, and groundwater.

CLEANUP PRIORITY: The Director has designated this site as a Class I

## GA EPD DIRECTOR'S DETERMINATION REGARDING CORRECTIVE ACTION:

The Director has determined that this site requires corrective action.

# REGULATED SUBSTANCES RELEASED, AND THREATS TO HUMAN HEALTH AND ENVIRONMENT POSED BY THE RELEASE:

This site has a known release of Tetrachloroethene in groundwater at levels exceeding the reportable quantity. This release has resulted in known human exposure greater than or equal to the MCL for Tetrachloroethene.

This site has a known release of Tetrachloroethene in soil at levels exceeding the reportable quantity. This site has unlimited access. The nearest resident individual is between 301 and 1000 feet from the area affected by the release.

Substance Name	GW Soil	Substance Name	GW Soil
1,1-Dichloroethane	<b>✓</b>	1,2-Dichloroethane	
Acetone	<b>✓</b>	Benzene	
Carbon tetrachloride	<b>✓</b>	Chloroethane	
Chloroform	<b>✓</b>	Ethylbenzene	
Methyl chloride	<b>✓</b>	Methyl ethyl ketone	
Methyl isobutyl ketone	<b>✓</b>	Styrene	
Tetrachloroethene	<b>✓</b>	Toluene	
Trichloroethene	<b>✓ ✓</b>	Xylenes	<b>V</b>

**SITE NAME:** GA DOT Jesup District Office Complex

**LOCATION:** 204 North Highway 301

Jesup, Wayne County, GA 31546

Latitude 31 ° 35 ' 42 " N Longitude 81 ° 52 ' 04 " W

ACREAGE PARCEL NUMBER

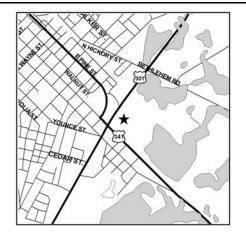
DATE LISTED

55.13 112-6

10/10/2002

#### LAST KNOWN PROPERTY OWNER:

Wayne State Prison P.O. Box 219 Odum, GA 31555



## STATUS OF CLEANUP ACTIVITIES:

Cleanup activities are being conducted for source materials, soil, and groundwater.

CLEANUP PRIORITY: The Director has designated this site as a Class II

### GA EPD DIRECTOR'S DETERMINATION REGARDING CORRECTIVE ACTION:

Pending

# REGULATED SUBSTANCES RELEASED, AND THREATS TO HUMAN HEALTH AND ENVIRONMENT POSED BY THE RELEASE:

This site has a known release of 1,1,2-Trichloroethane in groundwater at levels exceeding the reportable quantity. No human exposure via drinking water is suspected from this release. The nearest drinking water well is less than 0.5 miles from the area affected by the release.

This site has a known release of 1,1,1-Trichloroethane in soil at levels exceeding the reportable quantity. This site has unlimited access. The nearest resident individual is less than 300 feet from the area affected by the release.

Substance Name	GW Soil	Substance Name	GW Soil
1,1,1-Trichloroethane	<b>V</b>	1,1,2-Trichloroethane	
1,1-Dichloroethane		1,1-Dichloroethene	
Acetone	<b>✓</b>	Carbon tetrachloride	
Chloroform		Cis-1,2-Dichloroethene	
Dichlorobromomethane		Methyl ethyl ketone	
Trichloroethene	<b>✓</b>		
			<del>-</del>

SITE NAME: Linda's Cleaners LOCATION: 2137 Candler Road

Decatur, DeKalb County, GA 30032

Latitude 33 ° 43 ' 41 " N Longitude 84 ° 16 ' 50 " W

ACREAGE PARCEL NUMBER

DATE LISTED

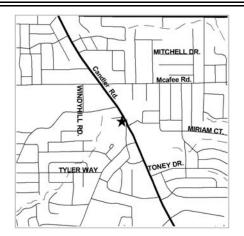
10/1/2002



15-151-09-008

Mr. James Peek 2605 Hogan Rd East Point, GA 30344

0.4



EPD received notification of a release to the following property(s), and determined on the indicated date that the property should be sublisted as part of this site.

PARCEL NAME	ACREAGE	PARCEL NUMBER	DATE LISTED
2648 Candler Parkway	17 3	15-151-09-051	10/28/2002

#### STATUS OF CLEANUP ACTIVITIES:

Hazardous Site Response Act cleanup levels have been met for source materials and soil. Cleanup activities are being conducted for groundwater.

CLEANUP PRIORITY: The Director has designated this site as a Class V

#### GA EPD DIRECTOR'S DETERMINATION REGARDING CORRECTIVE ACTION:

The Director has determined that this site requires corrective action.

# REGULATED SUBSTANCES RELEASED, AND THREATS TO HUMAN HEALTH AND ENVIRONMENT POSED BY THE RELEASE:

This site has a known release of Tetrachloroethene in soil at levels exceeding the reportable quantity. This site has unlimited access. The nearest resident individual is between 301 and 1000 feet from the area affected by the release.

Substance Name	GW Soil	Substance Name	GW Soil
1,1-Dichloroethene		Benzene	<b>V V</b>
Cis-1,2-Dichloroethene		Dichloromethane	
Ethylbenzene		Methyl isobutyl ketone	<b>✓ ✓</b>
Naphthalene		Tetrachloroethene	
Toluene		trans-1,2-Dichloroethene	
Trichloroethene		Vinyl chloride	
Xylenes			

SITE NAME: Klemic Property

**LOCATION:** 1775 Essie McIntyre Blvd. (Government Road)

Augusta, Richmond County, GA 30904-6007

Latitude 33 ° 27 ' 36 " N Longitude 82 ° 00 ' 07 " W

ACREAGE PARCEL NUMBER

DATE LISTED

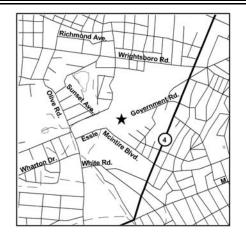
14.16 058-1-143-01

10/3/2002

LAST KNOWN PROPERTY OWNER:

Mr. James Klemic P. O. Box 1097

Charlottesville, VA 22902



## STATUS OF CLEANUP ACTIVITIES:

Investigations are being conducted to determine how much cleanup is necessary for source materials, soil, and groundwater.

CLEANUP PRIORITY: The Director has designated this site as a Class II

## GA EPD DIRECTOR'S DETERMINATION REGARDING CORRECTIVE ACTION:

Pending

## REGULATED SUBSTANCES RELEASED, AND THREATS TO HUMAN HEALTH AND ENVIRONMENT POSED BY THE RELEASE:

This site has a known release of Lead in groundwater at levels exceeding the reportable quantity. No human exposure via drinking water is suspected from this release. The nearest drinking water well is between 2 and 3 miles from the area affected by the release.

This site has a known release of Lead in soil at levels exceeding the reportable quantity. This site has limited access. The nearest resident individual is less than 300 feet from the area affected by the release.

Substance Name	GW Soil	Substance Name	GW Soil
Barium		Benzene	
Cadmium	<b>✓</b>	Chromium	<b>✓ ✓</b>
Lead	<b>✓</b>	Mercury	
Trichloroethene	<b>✓</b>		

SITE NAME: Simmons Plating Works

409 and 395 Whitehall Street, S.W. LOCATION:

Atlanta, Fulton County, GA 30303

Latitude 33 o 44 ' 43 " N Longitude 84 ° 24 ' 04 " W

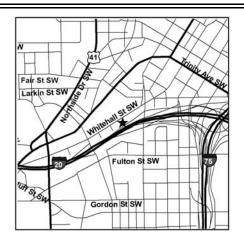
PARCEL NUMBER **ACREAGE** 

0.6479 0.6887

**DATE LISTED** 14-0085-0002-034-6 11/7/2002 14-0085-0002-018-9 11/7/2002

## LAST KNOWN PROPERTY OWNER:

Linda Luann Cofield et al 35 Bay Branch Blvd Favetteville, GA 30214



### STATUS OF CLEANUP ACTIVITIES:

Investigations are being conducted to determine how much cleanup is necessary for soil and groundwater. Hazardous Site Response Act cleanup levels have been met for source materials.

CLEANUP PRIORITY: The Director has designated this site as a Class II

## GA EPD DIRECTOR'S DETERMINATION REGARDING CORRECTIVE ACTION:

Pending

## REGULATED SUBSTANCES RELEASED, AND THREATS TO HUMAN HEALTH AND ENVIRONMENT POSED BY THE RELEASE:

This site has a known release of Chromium in soil at levels exceeding the reportable quantity. This site has unlimited access. The nearest resident individual is less than 300 feet from the area affected by the release.

Substance Name	GW Soil	Substance Name	GW Soil
Chromium	<b>✓</b>	Cyanides (soluble salts and complexes) n.o.s.	
Lead		Nickel	
Zinc			

SITE NAME: Shakerag Cleaners LOCATION: 1781 Panola Road

Ellenwood, Henry County, GA 30294

Latitude  $33^{\circ}37'15"N$  Longitude  $84^{\circ}14'06"W$ 

ACREAGE PARCEL NUMBER

0.56

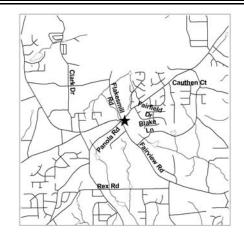
DATE LISTED

11/14/2002

#### LAST KNOWN PROPERTY OWNER:

044-01064000

Leroy Finch 4015 Bouldercrest Road Ellenwood, GA 30294



EPD received notification of a release to the following property(s), and determined on the indicated date that the property should be sublisted as part of this site.

PARCEL NAME ACREAGE PARCEL NUMBER DATE LISTED

Unimproved Fairview Site

3.62 044-01064011

9/7/2004

## STATUS OF CLEANUP ACTIVITIES:

Investigations are being conducted to determine how much cleanup is necessary for source materials, soil, and groundwater.

CLEANUP PRIORITY: The Director has designated this site as a Class II

## GA EPD DIRECTOR'S DETERMINATION REGARDING CORRECTIVE ACTION:

Pending

# REGULATED SUBSTANCES RELEASED, AND THREATS TO HUMAN HEALTH AND ENVIRONMENT POSED BY THE RELEASE:

This site has a known release of Tetrachloroethene in groundwater at levels exceeding the reportable quantity. No human exposure via drinking water is suspected from this release. The nearest drinking water well is less than 0.5 miles from the area affected by the release.

Substance Name	GW Soil Substance Name	GW Soil
Tetrachloroethene		

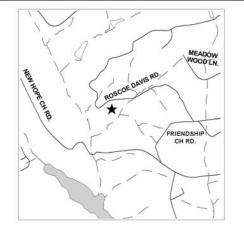
SITE NAME: Walton County Landfill

LOCATION: SR 11 / Roscoe Davis Road

Monroe, Walton County, GA 30655

Latitude 33 ° 50 ' 06 " N Longitude 83 ° 45 ' 00 " W

6.41 C0870 - 008 - A00 12/4/2002 42.07 C0870 - 008 - 000 12/4/2002



## LAST KNOWN PROPERTY OWNER:

Hugh Glidewell 565 Huntwock Place Roswell, GA 30075

Jonathan Krieger Little Johns Provision Co. Inc.

2230 Olde Hickory Pl Monroe, GA 30656 2230 Olde Hickory Pl Monroe, GA 30656

Doug Cheek Pata Ky Richard
PO Box 10 1217 Roscoe Road
Homer, GA 30547 Monroe, Georgia 30656

EPD received notification of a release to the following property(s), and determined on the indicated date that the property should be sublisted as part of this site.

PARCEL NAME ACREAGE PARCEL NUMBER DATE LISTED

Roscoe Davis Rd Motorcross Property

14.94 C0870 - 009 - 000

12/4/2002

## STATUS OF CLEANUP ACTIVITIES:

Investigations are being conducted to determine how much cleanup is necessary for source materials and groundwater.

CLEANUP PRIORITY: The Director has designated this site as a Class II

## GA EPD DIRECTOR'S DETERMINATION REGARDING CORRECTIVE ACTION:

Pending

# REGULATED SUBSTANCES RELEASED, AND THREATS TO HUMAN HEALTH AND ENVIRONMENT POSED BY THE RELEASE:

This site has a known release of Vinyl chloride in groundwater at levels exceeding the reportable quantity. No human exposure via drinking water is suspected from this release. The nearest drinking water well is less than 0.5 miles from the area affected by the release.

Substance Name	GW Soil	Substance Name	GW Soil
1,2-Dichloropropane		Benzene	
Dichlorodifluoromethane	<b>~</b>	Methyl chloride	
Tetrachloroethene		Trichloroethene	
Trichlorofluoromethane	<b>~</b>	Vinyl chloride	
Xylenes	<b>✓</b>		

SITE NAME: Vienna Street Dump

LOCATION: Vienna Street

Fort Valley, Peach County, GA 31030

Latitude 32 ° 33 ' 36 " N Longitude 83 ° 52 ' 26 " W

ACREAGE PARCEL NUMBER

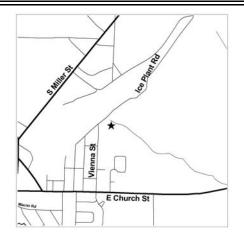
DATE LISTED

30.5 020-024

1/7/2003

#### LAST KNOWN PROPERTY OWNER:

City of Fort Valley
P. O. Box 956
Fort Valley, GA 31030



## STATUS OF CLEANUP ACTIVITIES:

Investigations are being conducted to determine how much cleanup is necessary for source materials and groundwater.

CLEANUP PRIORITY: The Director has designated this site as a Class II

## GA EPD DIRECTOR'S DETERMINATION REGARDING CORRECTIVE ACTION:

Pending

## REGULATED SUBSTANCES RELEASED, AND THREATS TO HUMAN HEALTH AND ENVIRONMENT POSED BY THE RELEASE:

This site has a known release of Arsenic in groundwater at levels exceeding the reportable quantity. No human exposure via drinking water is suspected from this release. The nearest drinking water well is between 1 and 2 miles from the area affected by the release.

This site has a known release of Arsenic in soil at levels exceeding the reportable quantity. This site has unlimited access. The nearest resident individual is less than 300 feet from the area affected by the release.

Substance Name	GW Soil	Substance Name	GW Soil
Aldrin		alpha-Benzenehexachloride	
Arsenic	<b>✓ ✓</b>	beta-Benzenehexachloride	
Chlordane		DDD	
DDE		DDT	
Dieldrin		Endrin	
Endrin aldehyde		Heptachlor	
Heptachlor epoxide		Lead	
Lindane		Vanadium sulfate	
Zinc			

SITE NAME: Lanier County-Studstill Road MSWLF

LOCATION: Studstill Road

21.39

Lakeland, Lanier County, GA 31635

Latitude 31 ° 04 ' 01 " N Longitude 83 ° 04 ' 41 " W

ACREAGE PARCEL NUMBER

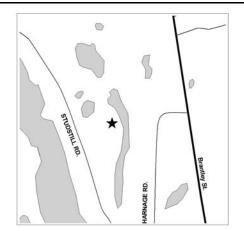
DATE LISTED

1/10/2003



020 0005B

Lanier County Board of Comissioners 100 Main Street, Suite 190. Lakeland, GA 31605



## STATUS OF CLEANUP ACTIVITIES:

Cleanup activities are being conducted for source materials and groundwater.

CLEANUP PRIORITY: The Director has designated this site as a Class IV

### GA EPD DIRECTOR'S DETERMINATION REGARDING CORRECTIVE ACTION:

The Director has determined that this site requires corrective action.

# REGULATED SUBSTANCES RELEASED, AND THREATS TO HUMAN HEALTH AND ENVIRONMENT POSED BY THE RELEASE:

This site has a known release of Benzene in groundwater at levels exceeding the reportable quantity. No human exposure via drinking water is suspected from this release. The nearest drinking water well is between 0.5 and 1 miles from the area affected by the release.

Substance Name	GW Soil	Substance Name	GW Soil
Arsenic	<b>✓</b> □	Barium	<b>~</b>
Benzene	<b>✓</b> □	Cadmium	
Chlorobenzene	<b>~</b>	Chloroethane	
Chloroform	<b>✓</b> □	Cis-1,2-Dichloroethene	
Lead	<b>~</b>	Toluene	
Vinyl chloride	<b>✓</b> □		

SITE NAME: Jeff Davis - CR 20 MSWLF

**LOCATION:** Intersection of CR 20 and Pat Dixon Road

Hazlehurst, Jeff Davis County, GA 31539

Latitude 31 ° 51 ' 38 " N Longitude 82 ° 41 ' 13 " W

ACREAGE PARCEL NUMBER

DATE LISTED

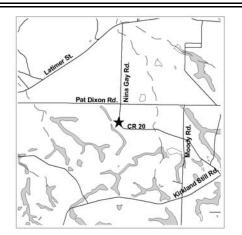
1/10/2003

#### LAST KNOWN PROPERTY OWNER:

0032017

153.17

Jeff Davis County Board of Commissioners 14 Davis Street Rm. 101 Post Office Box 609 Hazlehurst, GA 31539-0602



## STATUS OF CLEANUP ACTIVITIES:

Cleanup activities are being conducted for source materials and groundwater.

CLEANUP PRIORITY: The Director has designated this site as a Class IV

### GA EPD DIRECTOR'S DETERMINATION REGARDING CORRECTIVE ACTION:

The Director has determined that this site requires corrective action.

# REGULATED SUBSTANCES RELEASED, AND THREATS TO HUMAN HEALTH AND ENVIRONMENT POSED BY THE RELEASE:

This site has a known release of Vinyl chloride in groundwater at levels exceeding the reportable quantity. No human exposure via drinking water is suspected from this release. The nearest drinking water well is between 0.5 and 1 miles from the area affected by the release.

Substance Name	GW Soil	Substance Name	GW Soil
Barium		Vinyl chloride	<b>~</b>
			<u> </u>

SITE NAME: I. Schneid Facility
LOCATION: 1429 Fairmont Avenue

Atlanta, Fulton County, GA 30318

Latitude 33 ° 47 ' 34 " N Longitude 84 ° 25 ' 19 " W

ACREAGE PARCEL NUMBER

3.09

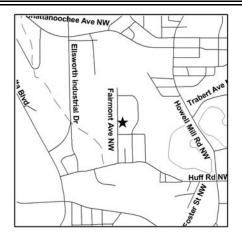
DATE LISTED

2/3/2003

LAST KNOWN PROPERTY OWNER:

17-0188-0002-017-0

Fairmont Flats LLC 1819 Peachtree Road, Suite 575 Atlanta, GA 30309



## STATUS OF CLEANUP ACTIVITIES:

Cleanup activities are being conducted for source materials, soil, and groundwater.

CLEANUP PRIORITY: The Director has designated this site as a Class V

### GA EPD DIRECTOR'S DETERMINATION REGARDING CORRECTIVE ACTION:

The Director has determined that this site requires corrective action.

# REGULATED SUBSTANCES RELEASED, AND THREATS TO HUMAN HEALTH AND ENVIRONMENT POSED BY THE RELEASE:

This site has a known release of Naphthalene in soil at levels exceeding the reportable quantity. This site has unlimited access. The nearest resident individual is between 301 and 1000 feet from the area affected by the release.

Substance Name	GW Soil	Substance Name	GW Soil
1,1,1-Trichloroethane	<b>V</b>	1,1-Dichloroethane	<b>~</b>
1,2-Dichlorobenzene	<b>✓</b>	2,4-Dichlorophenol	<b>✓</b> □
2,4-Dichlorophenoxyacetic acid, salts and esters		2-Chlorophenol	
Acenaphthene	<b>✓</b> ✓	Acetone	
Benzene		Chlorobenzene	
Chloroethane		Chloroform	
Cis-1,2-Dichloroethene		Dichloromethane	
Ethylbenzene	<b>✓</b> ✓	Naphthalene	
p-Dichlorobenzene	<b>✓</b> ✓	Pentachlorophenol	
Silvex	<b>✓</b>	Toluene	
Xylenes	<b>✓</b>		

SITE NAME: Danfoss Maneurop Ltd. LOCATION: 1775-G MacLeod Drive

Lawrenceville, Gwinnett County, GA 30043

Latitude 33 ° 57 ' 54 " N Longitude 84 ° 3 ' 44 " W

ACREAGE PARCEL NUMBER

DATE LISTED

3/11/2003

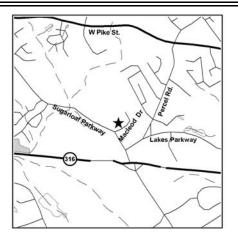
LAST KNOWN PROPERTY OWNER:

7044-211

Gwinnett Industries Inc. P. O. Box 67

Tucker, GA 30085

10.02



## STATUS OF CLEANUP ACTIVITIES:

Cleanup activities are being conducted for source materials, soil, and groundwater.

CLEANUP PRIORITY: The Director has designated this site as a Class II

### GA EPD DIRECTOR'S DETERMINATION REGARDING CORRECTIVE ACTION:

Pending

# REGULATED SUBSTANCES RELEASED, AND THREATS TO HUMAN HEALTH AND ENVIRONMENT POSED BY THE RELEASE:

This site has a known release of 1,1-Dichloroethene in groundwater at levels exceeding the reportable quantity. No human exposure via drinking water is suspected from this release. The nearest drinking water well is less than 0.5 miles from the area affected by the release.

Substance Name	GW Soil	Substance Name	GW Soil
1,1,1-Trichloroethane	<b>~</b>	1,1-Dichloroethene	
Benzene		Methyl ethyl ketone	
Toluene	<b>~</b>	Trichloroethene	

**SITE NAME:** Huntridge Shopping Center

LOCATION: 8540 Roswell Road

Atlanta, Fulton County, GA 30350

Latitude 33 ° 59 ' 12 " N Longitude 84 ° 21 ' 05 " W

ACREAGE PARCEL NUMBER

2.05

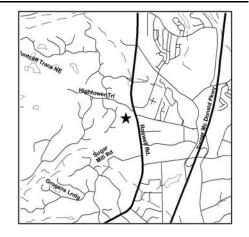
DATE LISTED

3/19/2003



Alray, Inc. 1900 The Exchange SE, Suite 360 Atlanta, GA 30339

17-0026-LL-068-2



EPD received notification of a release to the following property(s), and determined on the indicated date that the property should be sublisted as part of this site.

PARCEL NAME ACREAGE PARCEL NUMBER DATE LISTED

Sunrise Huntcliff Assisted Living Facility

6.49 17-0026-LL-077-3 3/27/2003

### STATUS OF CLEANUP ACTIVITIES:

Investigations are being conducted to determine how much cleanup is necessary for source materials, soil, and groundwater.

CLEANUP PRIORITY: The Director has designated this site as a Class II

GA EPD DIRECTOR'S DETERMINATION REGARDING CORRECTIVE ACTION:

Pending

# REGULATED SUBSTANCES RELEASED, AND THREATS TO HUMAN HEALTH AND ENVIRONMENT POSED BY THE RELEASE:

This site has a known release of Vinyl chloride in groundwater at levels exceeding the reportable quantity. No human exposure via drinking water is suspected from this release. The nearest drinking water well is between 1 and 2 miles from the area affected by the release.

Substance Name	GW Soil	Substance Name	GW Soil
Cis-1,2-Dichloroethene	<b>~</b>	Trichloroethene	<b>✓</b> □
Vinyl chloride	<b>✓</b>		
	·	<u> </u>	

**SITE NAME:** Gainesville District Office Complex

**LOCATION:** 2505 Athens Highway

Gainesville, Hall County, GA 30507

Latitude 34 ° 15 ' 36 " N Longitude 83 ° 45 ' 54 " W

ACREAGE PARCEL NUMBER

41.19

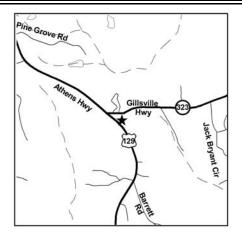
DATE LISTED

5/15/2003



Georgia Department of Transportation 15 Kennedy Drive Forest Park, GA 30297

15023 000017



## STATUS OF CLEANUP ACTIVITIES:

Hazardous Site Response Act cleanup levels have been met for source materials and soil. Cleanup activities are being conducted for groundwater.

CLEANUP PRIORITY: The Director has designated this site as a Class V

## GA EPD DIRECTOR'S DETERMINATION REGARDING CORRECTIVE ACTION:

The Director has determined that this site requires corrective action.

# REGULATED SUBSTANCES RELEASED, AND THREATS TO HUMAN HEALTH AND ENVIRONMENT POSED BY THE RELEASE:

This site has a known release of 1,1,2-Trichloroethane in groundwater at levels exceeding the reportable quantity. No human exposure via drinking water is suspected from this release. The nearest drinking water well is between 0.5 and 1 miles from the area affected by the release.

Substance Name	GW Soil	Substance Name	GW Soil
1,1,1,2-Tetrachloroethane	<b>~</b>	1,1,1-Trichloroethane	<b>✓ ✓</b>
1,1,2-Trichloroethane	<b>~</b>	1,1-Dichloroethane	<b>~</b>
1,1-Dichloroethene	<b>~</b>	1,2-Dichloroethane	<b>✓</b> □
Acetone		Carbon tetrachloride	
Chloroform	<b>~</b>	Cis-1,2-Dichloroethene	
Tetrachloroethene		Trichloroethene	
			_

SITE NAME: Vantran Electric

**LOCATION:** 1600 Highway 17 South

Louisville, Jefferson County, GA 30434

Latitude 32 ° 59 ' 29 " N Longitude 82 ° 23 ' 08 " W

ACREAGE PARCEL NUMBER

11.36

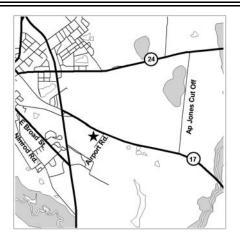
DATE LISTED

4/2/2003

### LAST KNOWN PROPERTY OWNER:

0091 055

Vantran Electric Corporation Post Office Box 20128 Waco, TX 76702



## STATUS OF CLEANUP ACTIVITIES:

Investigations are being conducted to determine how much cleanup is necessary for source materials, soil, and groundwater.

CLEANUP PRIORITY: The Director has designated this site as a Class I

## GA EPD DIRECTOR'S DETERMINATION REGARDING CORRECTIVE ACTION:

The Director has determined that this site requires corrective action.

# REGULATED SUBSTANCES RELEASED, AND THREATS TO HUMAN HEALTH AND ENVIRONMENT POSED BY THE RELEASE:

This site has a known release of Aroclor 1260 in soil at levels exceeding the reportable quantity. This site has unlimited access. The nearest resident individual is between 1001 and 3000 feet from the area affected by the release.

Substance Name	GW Soil	Substance Name	GW Soil
1,2,4-Trichlorobenzene		Aroclor 1260	✓ ✓
Naphthalene		PCBs	
p-Dichlorobenzene		Toluene	

**SITE NAME:** Manchester Tank Company

**LOCATION:** 811 West Avenue

Cedartown, Polk County, GA 30125

Latitude 34 ° 00 ' 43 " N Longitude 85 ° 16 ' 37 " W

ACREAGE PARCEL NUMBER

DATE LISTED

024-014 5/15/2003

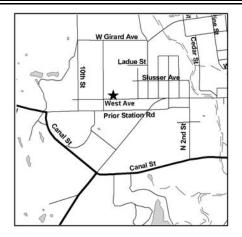
### LAST KNOWN PROPERTY OWNER:

Trinity Industries Inc. / Attn: Dennis Lencioni

2525 Stemmons Freeway

Dallas, TX 75207

23



EPD received notification of a release to the following property(s), and determined on the indicated date that the property should be sublisted as part of this site.

PARCEL NAME	ACREAGE	PARCEL NUMBER	DATE LISTED
475 Sixth St formerly HSI 10868	24.1	024-017	5/12/2011
807 West Ave formerly HSI 10868	6.91	024-016	5/12/2011

#### STATUS OF CLEANUP ACTIVITIES:

Hazardous Site Response Act cleanup levels have been met for source materials and soil. Cleanup activities are being conducted for groundwater.

**CLEANUP PRIORITY:** The Director has designated this site as a Class V

#### GA EPD DIRECTOR'S DETERMINATION REGARDING CORRECTIVE ACTION:

The Director has determined that this site requires corrective action.

# REGULATED SUBSTANCES RELEASED, AND THREATS TO HUMAN HEALTH AND ENVIRONMENT POSED BY THE RELEASE:

This site has a known release of Vinyl chloride in groundwater at levels exceeding the reportable quantity. No human exposure via drinking water is suspected from this release. The nearest drinking water well is between 1 and 2 miles from the area affected by the release.

Substance Name	GW Soil	Substance Name	GW Soil
1,1,1-Trichloroethane	<b>V</b>	1,1,2-Trichloroethane	<b>V</b>
1,1-Dichloroethane		1,1-Dichloroethene	
1,2-Dichloroethane		Acetone	
Arsenic		Barium	
Cadmium	<b>✓</b>	Chloroform	
Cis-1,2-Dichloroethene		Cumene	
Ethylbenzene	<b>✓</b>	Mercury	<b>✓</b> □
Tetrachloroethene	<b>✓</b>	Toluene	
trans-1,2-Dichloroethene		Trichloroethene	
Vinyl chloride		Xylenes	

SITE NAME: Ram Leather Care LOCATION: 968 Klondike Court

Conyers, Rockdale County, GA 30094

Latitude 33 ° 39 ' 57 " N Longitude 84 ° 02 ' 13 " W

ACREAGE PARCEL NUMBER

0.38

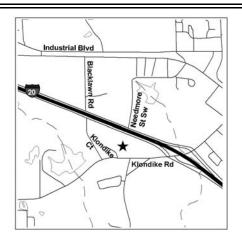
DATE LISTED

6/23/2003



0430020024

Klondike Court, LLC 1341 Murdock Road Marietta, GA 30062-5548



EPD received notification of a release to the following property(s), and determined on the indicated date that the property should be sublisted as part of this site.

PARCEL NAMEACREAGEPARCEL NUMBERDATE LISTEDIris Drive Property2.3043002003A6/23/2003

STATUS OF CLEANUP ACTIVITIES:

Investigations are being conducted to determine how much cleanup is necessary for source materials, soil, and groundwater.

CLEANUP PRIORITY: The Director has designated this site as a Class II

GA EPD DIRECTOR'S DETERMINATION REGARDING CORRECTIVE ACTION:

Pending

# REGULATED SUBSTANCES RELEASED, AND THREATS TO HUMAN HEALTH AND ENVIRONMENT POSED BY THE RELEASE:

This site has a known release of Tetrachloroethene in groundwater at levels exceeding the reportable quantity. No human exposure via drinking water is suspected from this release. The nearest drinking water well is less than 0.5 miles from the area affected by the release.

Substance Name	GW Soil	Substance Name	GW Soil
1,1,1-Trichloroethane	<b>✓</b>	1,1-Dichloroethane	<b>V</b>
1,1-Dichloroethene	<b>✓</b> □	Cis-1,2-Dichloroethene	<b>✓ ✓</b>
Tetrachloroethene	<b>✓</b>	Trichloroethene	<b>✓ ✓</b>

SITE NAME: 147 East Broad Avenue LOCATION: 137-147 East Broad Avenue

Albany, Dougherty County, GA 31705

Latitude 31 ° 34 ' 37 " N Longitude 84 ° 08 ' 45 " W

**DATE LISTED** 

ACREAGE PARCEL NUMBER

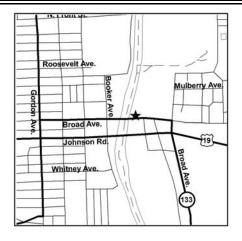
C/29/2: 147 E. Broad 8/27/2003 C/29/1: 137-145 E. Broad 8/27/2003



City of Albany Post Office Box 447 Albany, GA 31705

2.81

0.32



### STATUS OF CLEANUP ACTIVITIES:

Cleanup activities are being conducted for source materials and soil. Investigations are being conducted to determine how much cleanup is necessary for groundwater.

CLEANUP PRIORITY: The Director has designated this site as a Class I

### GA EPD DIRECTOR'S DETERMINATION REGARDING CORRECTIVE ACTION:

The Director has determined that this site requires corrective action.

# REGULATED SUBSTANCES RELEASED, AND THREATS TO HUMAN HEALTH AND ENVIRONMENT POSED BY THE RELEASE:

This site has a release of Lead that exceeds a reportable quantity because it has the potential to contaminate groundwater. The nearest drinking water well is less than 0.5 miles from the area affected by the release.

This site has a known release of Lead in soil at levels exceeding the reportable quantity. This site has unlimited access. The nearest resident individual is between 301 and 1000 feet from the area affected by the release.

Substance Name	GW Soil	Substance Name	GW Soil
1,1,1-Trichloroethane	<b>~</b>	1,2-Dichloroethane	
Acetone		Arsenic	
Barium		Benzo(a)anthracene	
Benzo(a)pyrene		Benzo(b)fluoranthene	
Benzo(k)fluoranthene		Cadmium	
Chromium		Chrysene	
Dibenzo(a,h)anthracene		Ethylbenzene	
Fluoranthene		Lead	
Mercury		Naphthalene	
Silver		Tetrachloroethene	
Xylenes			

SITE NAME: Lanier Plaza Shopping Center LOCATION: 1919-1945 Glynn Avenue

Brunswick, Glynn County, GA 31520

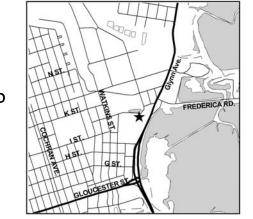
Latitude 31 ° 09 ' 36 " N Longitude 81 ° 28 ' 44 " W

ACREAGE PARCEL NUMBER DATE LISTED

 8.68
 01-03276
 8/28/2003

 0.35
 01-03282
 8/28/2003

 5.24
 01-03277
 8/28/2003



### LAST KNOWN PROPERTY OWNER:

BVC Lanier, LLC 5 North Main St. Florida, NY 10921

#### STATUS OF CLEANUP ACTIVITIES:

Hazardous Site Response Act cleanup levels have been met for source materials and soil. Cleanup activities are being conducted for groundwater.

CLEANUP PRIORITY: The Director has designated this site as a Class I

#### GA EPD DIRECTOR'S DETERMINATION REGARDING CORRECTIVE ACTION:

The Director has determined that this site requires corrective action.

# REGULATED SUBSTANCES RELEASED, AND THREATS TO HUMAN HEALTH AND ENVIRONMENT POSED BY THE RELEASE:

This site has a known release of Vinyl chloride in groundwater at levels exceeding the reportable quantity. No human exposure via drinking water is suspected from this release. The nearest drinking water well is between 0.5 and 1 miles from the area affected by the release.

This site has a known release of Tetrachloroethene in soil at levels exceeding the reportable quantity. This site has unlimited access. The nearest resident individual is between 301 and 1000 feet from the area affected by the release.

Substance Name	GW Soil	Substance Name	GW Soil
1,1,2-Trichloro-1,2,2-trifluoroethane	<b>✓</b>	1,1-Dichloroethene	
1,2-Dichloroethane	<b>✓</b>	Acetone	
Benzene		Cumene	
Ethylbenzene	<b>✓</b>	Naphthalene	
Tetrachloroethene	<b>✓</b>	Toluene	
Trichloroethene	<b>✓</b>	Vinyl chloride	
Xylenes			

SITE NAME: MENA Rockmart Facility 308 Prospect Road LOCATION:

Rockmart, Polk County, GA 30153

Latitude 34 ° 00 ' 50 " N Longitude 85 ° 03 ' 50 " W

**ACREAGE** PARCEL NUMBER

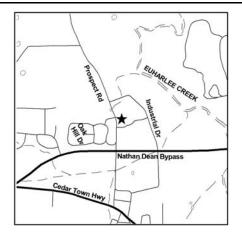
9.8

**DATE LISTED** 

10/16/2003

054-053 LAST KNOWN PROPERTY OWNER:

> Murata Electronics North America, Inc. 2200 Lake Park Drive Smyrna, GA 30080



## STATUS OF CLEANUP ACTIVITIES:

Cleanup activities are being conducted for source materials, soil, and groundwater.

CLEANUP PRIORITY: The Director has designated this site as a Class V

### GA EPD DIRECTOR'S DETERMINATION REGARDING CORRECTIVE ACTION:

The Director has determined that this site requires corrective action.

## REGULATED SUBSTANCES RELEASED, AND THREATS TO HUMAN HEALTH AND ENVIRONMENT POSED BY THE RELEASE:

This site has a known release of Tetrachloroethene in groundwater at levels exceeding the reportable quantity. No human exposure via drinking water is suspected from this release. The nearest drinking water well is between 0.5 and 1 miles from the area affected by the release.

Substance Name	GW Soil	Substance Name	GW Soil
1,1,1-Trichloroethane	<b>✓</b>	1,1-Dichloroethane	<b>~</b>
1,1-Dichloroethene	<b>✓</b>	Barium	<b>✓</b> □
Cis-1,2-Dichloroethene	<b>✓</b>	Tetrachloroethene	
Trichloroethene	<b>✓</b> ✓	Vinyl chloride	

SITE NAME: Cedar Plaza Shopping Center

LOCATION: 714-770 N. Main Street

Cedartown, Polk County, GA 39803

Latitude 34 ° 01 ' 26 " N Longitude 85 ° 15 ' 00 " W

ACREAGE PARCEL NUMBER

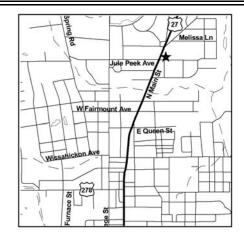
DATE LISTED

5.32 C25 - 108

11/3/2003

#### LAST KNOWN PROPERTY OWNER:

Brixmor Cedar Plaza, LLC c/o Brixmor Properties Group, Inc. 420 Lexington Avenue, 7th Floor New York, NY 10170



#### STATUS OF CLEANUP ACTIVITIES:

Hazardous Site Response Act cleanup levels have been met for source materials and soil. Cleanup activities are being conducted for groundwater.

CLEANUP PRIORITY: The Director has designated this site as a Class II

## GA EPD DIRECTOR'S DETERMINATION REGARDING CORRECTIVE ACTION:

Pending

# REGULATED SUBSTANCES RELEASED, AND THREATS TO HUMAN HEALTH AND ENVIRONMENT POSED BY THE RELEASE:

This site has a known release of Tetrachloroethene in groundwater at levels exceeding the reportable quantity. No human exposure via drinking water is suspected from this release. The nearest drinking water well is between 0.5 and 1 miles from the area affected by the release.

Substance Name	GW Soil	Substance Name	GW Soil
Cis-1,2-Dichloroethene		Tetrachloroethene	
Trichloroethene			

SITE NAME: Pennington Seed, Inc. Warehouse (Former)

1612 US Highway 280 LOCATION:

Vidalia, Toombs County, GA 30474

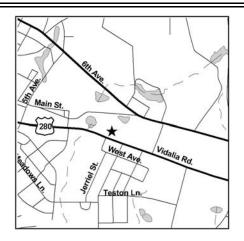
Latitude 32° 12' 39" N Longitude 82 ° 23 ' 24 " W

PARCEL NUMBER **ACREAGE** 

**DATE LISTED** C27C 006 9.8 3/10/2004 C27C 005 0.37 3/10/2004

## LAST KNOWN PROPERTY OWNER:

Pennington Investments I LP, c/o Brooks Pennington III 1280 Atlanta Highway (P.O. Box 231) Madison, GA 30650 Nissan of Vidalia 1609 East First Street



### STATUS OF CLEANUP ACTIVITIES:

Vidalia, GA 30474

Cleanup activities are being conducted for source materials, soil, and groundwater.

**CLEANUP PRIORITY:** The Director has designated this site as a Class V

## GA EPD DIRECTOR'S DETERMINATION REGARDING CORRECTIVE ACTION:

The Director has determined that this site requires corrective action.

### REGULATED SUBSTANCES RELEASED, AND THREATS TO HUMAN HEALTH AND ENVIRONMENT POSED BY THE RELEASE:

This site has a known release of Dieldrin in groundwater at levels exceeding the reportable quantity. No human exposure via drinking water is suspected from this release. The nearest drinking water well is less than 0.5 miles from the area affected by the release.

This site has a known release of Arsenic in soil at levels exceeding the reportable quantity. This site has limited access. The nearest resident individual is between 1001 and 3000 feet from the area affected by the release.

Substance Name	GW Soil	Substance Name	GW Soil
alpha-Benzenehexachloride		Arsenic	
Benzene	<b>✓</b>	beta-Benzenehexachloride	
DDT		delta-Benzenehexachloride	
Dieldrin		Endrin	
Ethylbenzene	<b>✓</b>	Lindane	
Toluene	<b>✓</b>	Xylenes	

SITE NAME: Arthur C. Curtis Property LOCATION: 6357 Pleasantdale Road

Doraville, Gwinnett County, GA 30340

Latitude  $33^{\circ}55'01"N$  Longitude  $84^{\circ}14'34"W$ 

ACREAGE PARCEL NUMBER

3/26/2003 3/26/2003

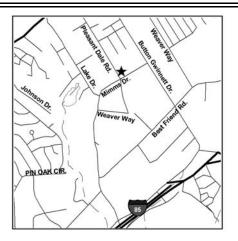
0.84 6 - 246A - 243 1.3 6 - 246A - 240A

## LAST KNOWN PROPERTY OWNER:

Arthur C. Curtis, Bonnie C. Sherman and Betty C. Strom

6 Concourse Parkway, N.E., Suite 1400

Atlanta, GA 30328



## STATUS OF CLEANUP ACTIVITIES:

Cleanup activities are being conducted for source materials, soil, and groundwater.

CLEANUP PRIORITY: The Director has designated this site as a Class II

## GA EPD DIRECTOR'S DETERMINATION REGARDING CORRECTIVE ACTION:

Pending

# REGULATED SUBSTANCES RELEASED, AND THREATS TO HUMAN HEALTH AND ENVIRONMENT POSED BY THE RELEASE:

This site has a known release of Aldrin in soil at levels exceeding the reportable quantity. This site has unlimited access. The nearest resident individual is between 301 and 1000 feet from the area affected by the release.

Substance Name	GW Soil	Substance Name	GW Soil
Aldrin		Chlordane	<b>✓</b> □
Chlordane		DDD	<b>✓ ✓</b>
DDT		Dieldrin	
Endrin		Heptachlor	
Heptachlor epoxide			

SITE NAME: ESB, Inc.

LOCATION: 1246 Allene Avenue, SW

Atlanta, Fulton County, GA 30310

Latitude  $33^{\circ} 43' 15" N$  Longitude  $84^{\circ} 24' 46" W$ 

ACREAGE PARCEL NUMBER

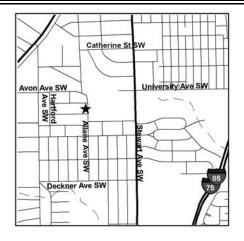
DATE LISTED

8.52 14-0105-0003-037-4

3/19/2004

### LAST KNOWN PROPERTY OWNER:

Allene Avenue Redevelopment, LLC c/o Corporation Service Company 40 Technology Parkway South, #300 Norcross, GA 30092



### STATUS OF CLEANUP ACTIVITIES:

Investigations are being conducted to determine how much cleanup is necessary for source materials, soil, and groundwater.

CLEANUP PRIORITY: The Director has designated this site as a Class II

## GA EPD DIRECTOR'S DETERMINATION REGARDING CORRECTIVE ACTION:

Pending

# REGULATED SUBSTANCES RELEASED, AND THREATS TO HUMAN HEALTH AND ENVIRONMENT POSED BY THE RELEASE:

This site has a known release of Lead in soil at levels exceeding the reportable quantity. This site has unlimited access. The nearest resident individual is less than 300 feet from the area affected by the release.

GW Soil	Substance Name	GW Soil
<b>✓</b>	Arsenic	
	Benzo(a)pyrene	
	Beryllium	
<b>✓</b>	Chrysene	
<b>✓</b>	Indeno(1,2,3-cd)pyrene	
<b>✓</b>	Mercury	
	PCBs	
		Arsenic  Arsenic  Benzo(a)pyrene  Beryllium  Chrysene  Indeno(1,2,3-cd)pyrene  Mercury  PCBs

SITE NAME: Mercer University Triangle 1535 Montpelier Avenue

Macon, Bibb County, GA 31208

Latitude  $32^{\circ}49'58"N$  Longitude  $83^{\circ}39'00"W$ 

ACREAGE PARCEL NUMBER

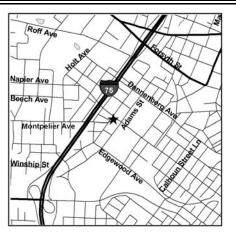
0.18

P0820075 SWC65 1A

3/19/2004

## LAST KNOWN PROPERTY OWNER:

Corporation of Mercer University 1400 Coleman Avenue Macon, GA 31207



## STATUS OF CLEANUP ACTIVITIES:

Hazardous Site Response Act cleanup levels have been met for source materials and soil. Cleanup activities are being conducted for groundwater.

CLEANUP PRIORITY: The Director has designated this site as a Class V

## GA EPD DIRECTOR'S DETERMINATION REGARDING CORRECTIVE ACTION:

The Director has determined that this site requires corrective action.

# REGULATED SUBSTANCES RELEASED, AND THREATS TO HUMAN HEALTH AND ENVIRONMENT POSED BY THE RELEASE:

This site has a known release of Tetrachloroethene in soil at levels exceeding the reportable quantity. This site has unlimited access. The nearest resident individual is less than 300 feet from the area affected by the release.

Substance Name	GW Soil	Substance Name	GW Soil
Acetone		Benzene	
Cis-1,2-Dichloroethene	<b>V</b>	Cumene	
Ethylbenzene		Naphthalene	
Tetrachloroethene	<b>V V</b>	Toluene	
Trichloroethene	<b>✓</b>	Xylenes	

SITE NAME: Dixie/Candlewick Hurst Yarn Mill (Former)

**LOCATION:** 716 Industrial Blvd.

Ringgold, Catoosa County, GA 30736

Latitude 34 ° 54 ' 14 " N Longitude 85 ° 07 ' 08 " W

ACREAGE PARCEL NUMBER

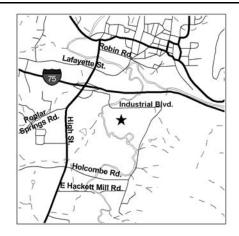
DATE LISTED

54.03 00540025

3/30/2004

### LAST KNOWN PROPERTY OWNER:

Shaw Industries Group, Inc. P. O. Drawer 2128 Dalton, GA 30722-2128



## STATUS OF CLEANUP ACTIVITIES:

Hazardous Site Response Act cleanup levels have been met for source materials and soil. Cleanup activities are being conducted for groundwater.

CLEANUP PRIORITY: The Director has designated this site as a Class V

## GA EPD DIRECTOR'S DETERMINATION REGARDING CORRECTIVE ACTION:

The Director has determined that this site requires corrective action.

# REGULATED SUBSTANCES RELEASED, AND THREATS TO HUMAN HEALTH AND ENVIRONMENT POSED BY THE RELEASE:

This site has a known release of Vinyl chloride in groundwater at levels exceeding the reportable quantity. No human exposure via drinking water is suspected from this release. The nearest drinking water well is between 1 and 2 miles from the area affected by the release.

Substance Name	GW Soil	Substance Name	GW Soil
1,1-Dichloroethane	<b>✓</b> □	1,1-Dichloroethene	
Benzene	<b>~</b>	Carbon disulfide	
Chlorobenzenes		Dichlorobenzene, N.O.S.	
Trichloroethene	<b>~</b>	Vinyl chloride	

SITE NAME: Polymer Specialties, Inc. LOCATION: 203 Hooker Cemetery Road

Wildwood, Dade County, GA 30757

Latitude 34 ° 58 ' 55 " N Longitude 85 ° 26 ' 06 " W

ACREAGE PARCEL NUMBER

DATE LISTED

6/23/2004

### LAST KNOWN PROPERTY OWNER:

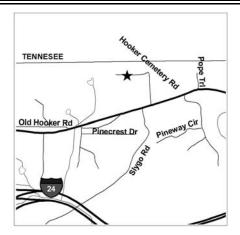
053A0000900

Prosper International, Inc.

P.O. Box 23566

3.95

Chattanooga, TN 37422-3566



# STATUS OF CLEANUP ACTIVITIES:

Investigations are being conducted to determine how much cleanup is necessary for source materials, soil, and groundwater.

CLEANUP PRIORITY: The Director has designated this site as a Class I

# GA EPD DIRECTOR'S DETERMINATION REGARDING CORRECTIVE ACTION:

The Director has determined that this site requires corrective action.

# REGULATED SUBSTANCES RELEASED, AND THREATS TO HUMAN HEALTH AND ENVIRONMENT POSED BY THE RELEASE:

This site has a known release of Styrene in soil at levels exceeding the reportable quantity. This site has unlimited access. The nearest resident individual is less than 300 feet from the area affected by the release.

Substance Name	GW Soil	Substance Name	GW Soil
Acetone		Carbon disulfide	
Ethylbenzene		Styrene	
Toluene			

SITE NAME: Amercord, Inc.

**LOCATION:** Ocmulgee Street Industrial Complex

Lumber City, Telfair County, GA 31549

Latitude 31 ° 55 ' 19 " N Longitude 82 ° 41 ' 13 " W

ACREAGE PARCEL NUMBER

DATE LISTED

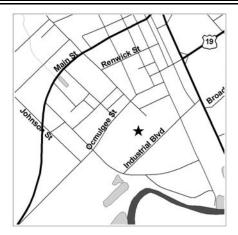
6/23/2004



101 00 007

Amercord, Inc. 156 Reserve Parkway Niles, MI 49120-4999

234.7



# STATUS OF CLEANUP ACTIVITIES:

Investigations are being conducted to determine how much cleanup is necessary for soil and groundwater. Hazardous Site Response Act cleanup levels have been met for source materials.

CLEANUP PRIORITY: The Director has designated this site as a Class I

## GA EPD DIRECTOR'S DETERMINATION REGARDING CORRECTIVE ACTION:

The Director has determined that this site requires corrective action.

# REGULATED SUBSTANCES RELEASED, AND THREATS TO HUMAN HEALTH AND ENVIRONMENT POSED BY THE RELEASE:

This site has a known release of Lead in groundwater at levels exceeding the reportable quantity. No human exposure via drinking water is suspected from this release. The nearest drinking water well is less than 0.5 miles from the area affected by the release.

Substance Name	GW Soil	Substance Name	GW Soil
1,1-Dichloroethane		Barium	
Benzene	<b>✓</b>	Cadmium	
Chloroform		Chromium	
Cis-1,2-Dichloroethene		Copper	
Formaldehyde	<b>✓</b>	Hydrofluoric acid	
Lead	<b>✓</b>	Xylenes	
Zinc	<b>✓</b>		

SITE NAME: B & M Wood Products, Inc. LOCATION: 4137 Manor Millwood Road

Manor, Ware County, GA 31550

Latitude 31 ° 07 ' 37 " N Longitude 82 ° 34 ' 59 " W

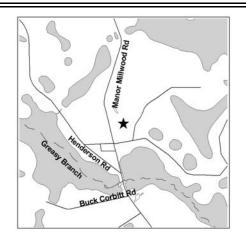
ACREAGE PARCEL NUMBER

DATE LISTED 6/29/2004 6/29/2004

8.89 103 006 36.79 103 004 A

# LAST KNOWN PROPERTY OWNER:

James T. Stovall 4137 Manor Millwood Road Manor, GA 31550



### STATUS OF CLEANUP ACTIVITIES:

Cleanup activities are being conducted for source materials, soil, and groundwater.

CLEANUP PRIORITY: The Director has designated this site as a Class IV

## GA EPD DIRECTOR'S DETERMINATION REGARDING CORRECTIVE ACTION:

The Director has determined that this site requires corrective action.

# REGULATED SUBSTANCES RELEASED, AND THREATS TO HUMAN HEALTH AND ENVIRONMENT POSED BY THE RELEASE:

This site has a known release of Benzo(a)pyrene in soil at levels exceeding the reportable quantity. This site has unlimited access. The nearest resident individual is less than 300 feet from the area affected by the release.

Substance Name	GW Soil	Substance Name	GW Soil
Acenaphthene		Acenaphthylene	
Anthracene	<b>~</b>	Anthracene	
Benzo(a)anthracene		Benzo(a)pyrene	
Benzo(b)fluoranthene		Benzo(ghi)perylene	
Chrysene		Dibenzo(a,h)anthracene	
Fluoranthene		Fluorene	
Indeno(1,2,3-cd)pyrene		Naphthalene	<b>~</b>
Pentachlorophenol	<b>~</b>	Phenanthrene	
Phenol	<b>~</b>	Pyrene	

SITE NAME: Southside Cleaners LOCATION: 12405 White Bluff Road

Savannah, Chatham County, GA 31419

Latitude  $31^{\circ}58'25"N$  Longitude  $81^{\circ}07'59"W$ 

ACREAGE PARCEL NUMBER

DATE LISTED

9/8/2004

LAST KNOWN PROPERTY OWNER:

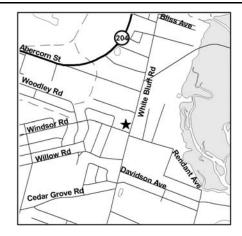
Windsor Forest Shopping Center

2-0651-01-021

1 Harvest Lane

1.1

Savannah, GA 31411-2116



# STATUS OF CLEANUP ACTIVITIES:

Cleanup activities are being conducted for source materials, soil, and groundwater.

CLEANUP PRIORITY: The Director has designated this site as a Class V

### GA EPD DIRECTOR'S DETERMINATION REGARDING CORRECTIVE ACTION:

The Director has determined that this site requires corrective action.

# REGULATED SUBSTANCES RELEASED, AND THREATS TO HUMAN HEALTH AND ENVIRONMENT POSED BY THE RELEASE:

This site has a known release of Vinyl chloride in groundwater at levels exceeding the reportable quantity. No human exposure via drinking water is suspected from this release. The nearest drinking water well is less than 0.5 miles from the area affected by the release.

This site has a known release of Tetrachloroethene in soil at levels exceeding the reportable quantity. This site has unlimited access. The nearest resident individual is less than 300 feet from the area affected by the release.

Substance Name	GW Soil	Substance Name	GW Soil
Benzene		Cis-1,2-Dichloroethene	<b>V V</b>
Cumene	<b>✓</b> □	Tetrachloroethene	<b>✓ ✓</b>
Toluene	<b>✓ ✓</b>	Trichloroethene	✓ 🗆
Vinyl chloride	<b>✓</b> □	Vinyl chloride	

SITE NAME: Dry Clean, USA LOCATION: 11434 Abercorn Street

Savannah, Chatham County, GA 31419

Latitude 31 ° 58 ' 54 " N Longitude 81 ° 08 ' 53 " W

ACREAGE PARCEL NUMBER

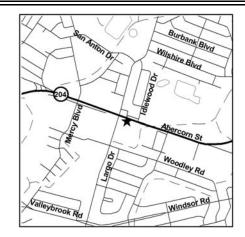
DATE LISTED

0.5 2-0755-08-001

8/31/2004

### LAST KNOWN PROPERTY OWNER:

World Wholesale Inc.; James B. Dixon, President 361-A Commercial Drive Savannah, GA 31406



### STATUS OF CLEANUP ACTIVITIES:

Hazardous Site Response Act cleanup levels have been met for source materials and soil. Cleanup activities are being conducted for groundwater.

CLEANUP PRIORITY: The Director has designated this site as a Class I

## GA EPD DIRECTOR'S DETERMINATION REGARDING CORRECTIVE ACTION:

The Director has determined that this site requires corrective action.

# REGULATED SUBSTANCES RELEASED, AND THREATS TO HUMAN HEALTH AND ENVIRONMENT POSED BY THE RELEASE:

This site has a known release of Tetrachloroethene in groundwater at levels exceeding the reportable quantity. No human exposure via drinking water is suspected from this release. The nearest drinking water well is less than 0.5 miles from the area affected by the release.

Substance Name	GW Soil	Substance Name	GW Soil
Cis-1,2-Dichloroethene	<b>✓</b>	Tetrachloroethene	<b>V V</b>
Trichloroethene	<b>✓ ✓</b>		

SITE NAME: Love Your Clothes Cleaners LOCATION: 2520 E. Piedmont Road

Marietta, Cobb County, GA 30062

Latitude 34 ° 00 ' 47 " N Longitude 84 ° 29 ' 33 " W

ACREAGE PARCEL NUMBER

DATE LISTED

9/2/2004

LAST KNOWN PROPERTY OWNER:

16059600270

FC Winder LLC 5755 North Point Pkwy Alpharetta, GA 30022

2.15



# STATUS OF CLEANUP ACTIVITIES:

Investigations are being conducted to determine how much cleanup is necessary for source materials, soil, and groundwater.

CLEANUP PRIORITY: The Director has designated this site as a Class V

## GA EPD DIRECTOR'S DETERMINATION REGARDING CORRECTIVE ACTION:

The Director has determined that this site requires corrective action.

# REGULATED SUBSTANCES RELEASED, AND THREATS TO HUMAN HEALTH AND ENVIRONMENT POSED BY THE RELEASE:

This site has a known release of Tetrachloroethene in groundwater at levels exceeding the reportable quantity. No human exposure via drinking water is suspected from this release. The nearest drinking water well is between 0.5 and 1 miles from the area affected by the release.

Substance Name	GW Soil	Substance Name	GW Soil
Tetrachloroethene	<b>✓</b>	Trichloroethene	<b>V</b>

SITE NAME: AMREP, Incorporated LOCATION: 990 Industrial Park Drive

Marietta, Cobb County, GA 30062

Latitude 33 ° 58 ' 33 " N Longitude 84 ° 32 ' 22 " W

ACREAGE PARCEL NUMBER

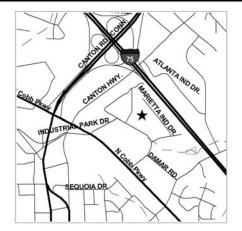
6.79

**DATE LISTED** 9/3/2004

LAST KNOWN PROPERTY OWNER:

16100000120

AMREP Inc. 990 Industrial Park Drive Marietta, GA 30062



EPD received notification of a release to the following property(s), and determined on the indicated date that the property should be sublisted as part of this site.

PARCEL NAME	ACREAGE	PARCEL NUMBER	DATE LISTED
Fl Maizal Tortilleria	1 2516	16094600050	12/7/2007

# STATUS OF CLEANUP ACTIVITIES:

Cleanup activities are being conducted for source materials, soil, and groundwater.

CLEANUP PRIORITY: The Director has designated this site as a Class II

## GA EPD DIRECTOR'S DETERMINATION REGARDING CORRECTIVE ACTION:

Pending

# REGULATED SUBSTANCES RELEASED, AND THREATS TO HUMAN HEALTH AND ENVIRONMENT POSED BY THE RELEASE:

This site has a known release of Vinyl chloride in groundwater at levels exceeding the reportable quantity. No human exposure via drinking water is suspected from this release. The nearest drinking water well is between 1 and 2 miles from the area affected by the release.

Substance Name	GW Soil	Substance Name	GW Soil
1,1,1-Trichloroethane	<b>~</b>	1,1,2-Trichloroethane	
1,1-Dichloroethane	<b>✓</b> ✓	1,1-Dichloroethene	<b>✓ ✓</b>
1,1-Dichloropropane		1,2-Dichloroethane	<b>~</b>
Acetone	<b>✓</b> ✓	Benzene	<b>~</b>
bis(2-Ethylhexyl) phthalate		Carbon tetrachloride	
Chloroethane		Chloroform	
Cis-1,2-Dichloroethene		Cumene	
Cyclohexane		Dichlorodifluoromethane	
Dichloromethane		Dichloromethane	
Ethylbenzene		Hexachlorobutadiene	
Isophorone		Methyl ethyl ketone	
Naphthalene		p-Dichlorobenzene	
Styrene		Tetrachloroethane, N.O.S.	
Tetrachloroethene		Toluene	
Trichloroethene		Trichlorofluoromethane	
Vinyl chloride		Xylenes	

SITE NAME: Weddington, James (Estate of)

184 Fairburn Road NW LOCATION:

Atlanta, Fulton County, GA 30331

Latitude  $33^{\circ}45'38"N$ Longitude 84 ° 30 ' 18 " W

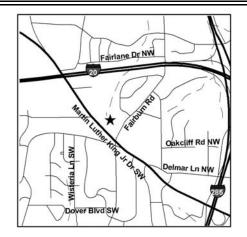
**ACREAGE** PARCEL NUMBER

0.172

**DATE LISTED** 0014-0243-009-0447 3/11/2005

LAST KNOWN PROPERTY OWNER:

Estate of Mr. James Weddington 171 Rachel Dr. Dallas, GA 3157



# STATUS OF CLEANUP ACTIVITIES:

Cleanup activities are being conducted for source materials, soil, and groundwater.

CLEANUP PRIORITY: The Director has designated this site as a Class I

### GA EPD DIRECTOR'S DETERMINATION REGARDING CORRECTIVE ACTION:

The Director has determined that this site requires corrective action.

## REGULATED SUBSTANCES RELEASED, AND THREATS TO HUMAN HEALTH AND ENVIRONMENT POSED BY THE RELEASE:

This site has a known release of Vinyl chloride in groundwater at levels exceeding the reportable quantity. No human exposure via drinking water is suspected from this release. The nearest drinking water well is between 2 and 3 miles from the area affected by the release.

This site has a suspected release of Tetrachloroethene in soil at levels exceeding the reportable quantity. This site has unlimited access. The nearest resident individual is less than 300 feet from the area affected by the release.

Substance Name	GW Soil	Substance Name	GW Soil
Cis-1,2-Dichloroethene	<b>✓</b>	Tetrachloroethene	
trans-1,2-Dichloroethene	<b>✓</b>	Trichloroethene	
Vinyl chloride			
	·		

SITE NAME: Tara Shopping Center LOCATION: 8564 Tara Boulevard

Jonesboro, Clayton County, GA 30236

Latitude 33 ° 31 ' 12 " N Longitude 84 ° 21 ' 46 " W

ACREAGE PARCEL NUMBER

6.94

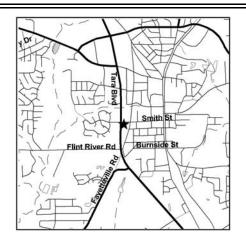
DATE LISTED

4/26/2005



13242D B001

Tara Retail Holdings, LLC 5887 Glenridge Dr., Suite 275 Atlanta, GA 30238



EPD received notification of a release to the following property(s), and determined on the indicated date that the property should be sublisted as part of this site.

PARCEL NAME	ACREAGE	PARCEL NUMBER	DATE LISTED
Dunkin Donuts	0.56	13242D B007	4/26/2005

#### STATUS OF CLEANUP ACTIVITIES:

Cleanup activities are being conducted for source materials and groundwater. Hazardous Site Response Act cleanup levels have been met for soil through institutional and engineering controls to eliminate or reduce present and future threats to human health and the environment.

CLEANUP PRIORITY: The Director has designated this site as a Class V

### GA EPD DIRECTOR'S DETERMINATION REGARDING CORRECTIVE ACTION:

The Director has determined that this site requires corrective action.

# REGULATED SUBSTANCES RELEASED, AND THREATS TO HUMAN HEALTH AND ENVIRONMENT POSED BY THE RELEASE:

This site has a known release of Tetrachloroethene in groundwater at levels exceeding the reportable quantity. No human exposure via drinking water is suspected from this release. The nearest drinking water well is less than 0.5 miles from the area affected by the release.

Substance Name	GW Soil	Substance Name	GW Soil
Cis-1,2-Dichloroethene	<b>✓</b>	Tetrachloroethene	<b>V V</b>
Trichloroethene	<b>✓</b>		

SITE NAME: Concord Fabrics, Inc. 80 Highway 22 West LOCATION:

Milledgeville, Baldwin County, GA 31061

Latitude  $33^{\circ}05'14"N$ Longitude 83 ° 17 ' 05 " W

**ACREAGE** PARCEL NUMBER

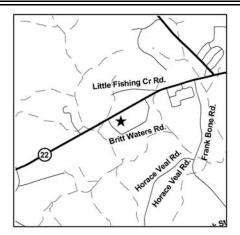
25.98

**DATE LISTED** 

5/13/2005

052 030 LAST KNOWN PROPERTY OWNER:

> Campus Club Milledgeville, Inc. 100 South Wilkinson Street Milledgeville, GA 31061



# STATUS OF CLEANUP ACTIVITIES:

Cleanup activities are being conducted for source materials, soil, and groundwater.

CLEANUP PRIORITY: The Director has designated this site as a Class V

### GA EPD DIRECTOR'S DETERMINATION REGARDING CORRECTIVE ACTION:

The Director has determined that this site requires corrective action.

## REGULATED SUBSTANCES RELEASED, AND THREATS TO HUMAN HEALTH AND ENVIRONMENT POSED BY THE RELEASE:

This site has a known release of Vinyl chloride in groundwater at levels exceeding the reportable quantity. No human exposure via drinking water is suspected from this release. The nearest drinking water well is between 1 and 2 miles from the area affected by the release.

Substance Name	GW Soil	Substance Name	GW Soil
1,1,1,2-Tetrachloroethane	<b>~</b>	1,1,1-Trichloroethane	<b>✓</b> □
1,1,2,2-Tetrachloroethane	<b>✓</b> □	1,1,2-Trichloroethane	<b>✓</b> □
1,1-Dichloroethane	<b>~</b>	1,1-Dichloroethene	
Chloroform	<b>✓</b>	Cis-1,2-Dichloroethene	
Tetrachloroethene	<b>✓</b>	trans-1,2-Dichloroethene	
Trichloroethene	<b>✓</b>	Vinyl chloride	
Xylenes			

SITE NAME: Cork's Fabricare LOCATION: 6201 Altama Avenue

Brunswick, Glynn County, GA 31525

Latitude 31 ° 13 ' 24 " N Longitude 81 ° 28 ' 42 " W

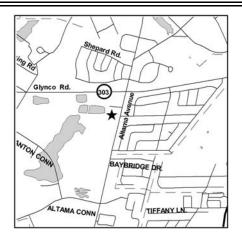
ACREAGE PARCEL NUMBER

DATE LISTED

0.33 03-00909 6/1/2005

### LAST KNOWN PROPERTY OWNER:

Cork's Fabricare, Inc. 4603 Altama Avenue Brunswick, GA 31520



EPD received notification of a release to the following property(s), and determined on the indicated date that the property should be sublisted as part of this site.

PARCEL NAME ACREAGE PARCEL NUMBER DATE LISTED

Thomas & Bryson Properties, LLC

85 03-21079

6/1/2005

### STATUS OF CLEANUP ACTIVITIES:

Investigations are being conducted to determine how much cleanup is necessary for source materials, soil, and groundwater.

CLEANUP PRIORITY: The Director has designated this site as a Class I

### GA EPD DIRECTOR'S DETERMINATION REGARDING CORRECTIVE ACTION:

The Director has determined that this site requires corrective action.

# REGULATED SUBSTANCES RELEASED, AND THREATS TO HUMAN HEALTH AND ENVIRONMENT POSED BY THE RELEASE:

This site has a known release of Tetrachloroethene in groundwater at levels exceeding the reportable quantity. No human exposure via drinking water is suspected from this release. The nearest drinking water well is less than 0.5 miles from the area affected by the release.

This site has a known release of Tetrachloroethene in soil at levels exceeding the reportable quantity. This site has unlimited access. The nearest resident individual is less than 300 feet from the area affected by the release.

Substance Name	GW Soil	Substance Name	GW Soil
Cis-1,2-Dichloroethene	<b>✓</b>	Methyl chloride	
Tetrachloroethene	<b>✓</b> ✓	Toluene	
trans-1,2-Dichloroethene		Trichloroethene	
Vinyl chloride	<b>✓</b>		

SITE NAME: Fountain Oaks Shopping Center

LOCATION: 4920 Roswell Road

Atlanta, Fulton County, GA 30342

Latitude 33 ° 53 ' 25 " N Longitude 84 ° 22 ' 59 " W

ACREAGE PARCEL NUMBER

DATE LISTED

7/14/2005



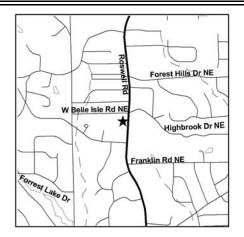
AmREIT Fountain Oaks, LP c/o Jason Lax

17009300061319

PO Box 528

13.47

Columbia, SC 29202-0528



EPD received notification of a release to the following property(s), and determined on the indicated date that the property should be sublisted as part of this site.

PARCEL NAME	ACREAGE	PARCEL NUMBER	DATE LISTED
Chastain Cleaners	0.3085	17009300021826	10/3/2008

### STATUS OF CLEANUP ACTIVITIES:

Hazardous Site Response Act cleanup levels have been met for source materials and soil. Investigations are being conducted to determine how much cleanup is necessary for groundwater.

CLEANUP PRIORITY: The Director has designated this site as a Class I

### GA EPD DIRECTOR'S DETERMINATION REGARDING CORRECTIVE ACTION:

The Director has determined that this site requires corrective action.

# REGULATED SUBSTANCES RELEASED, AND THREATS TO HUMAN HEALTH AND ENVIRONMENT POSED BY THE RELEASE:

This site has a known release of Tetrachloroethene in soil at levels exceeding the reportable quantity. This site has unlimited access. The nearest resident individual is less than 300 feet from the area affected by the release.

Substance Name	GW SOII	Substance Name	GW Soil
1,2-Dichloroethane	<b>✓</b>	Acetone	<b>V V</b>
Benzene	<b>✓</b>	Chlorobenzene	
Chloroform		Cis-1,2-Dichloroethene	<b>✓ ✓</b>
Cumene	<b>✓</b>	Ethylbenzene	<b>✓ ✓</b>
Methyl isobutyl ketone		Tetrachloroethene	
Toluene	<b>✓</b>	Toluene	
Trichloroethene	<b>✓</b>	Vinyl chloride	
Xylenes			

**SITE NAME:** Lowe's Home Improvement Warehouse

LOCATION: 7458 Highway 85

Riverdale, Clayton County, GA 30296

Latitude 33 ° 33 ' 03 " N Longitude 84 ° 24 ' 50 " W

ACREAGE PARCEL NUMBER

DATE LISTED

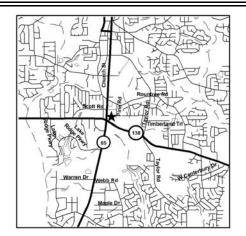
7/19/2005

### LAST KNOWN PROPERTY OWNER:

13183D C001

Light of Joy, Inc. P.O. Box 961750 Riverdale, GA 30274

15.487



## STATUS OF CLEANUP ACTIVITIES:

Hazardous Site Response Act cleanup levels have been met for source materials and soil. Cleanup activities are being conducted for groundwater.

CLEANUP PRIORITY: The Director has designated this site as a Class II

## GA EPD DIRECTOR'S DETERMINATION REGARDING CORRECTIVE ACTION:

Pending

# REGULATED SUBSTANCES RELEASED, AND THREATS TO HUMAN HEALTH AND ENVIRONMENT POSED BY THE RELEASE:

This site has a known release of Lead in groundwater at levels exceeding the reportable quantity. No human exposure via drinking water is suspected from this release. The nearest drinking water well is less than 0.5 miles from the area affected by the release.

This site has a known release of Lead in soil at levels exceeding the reportable quantity. This site has unlimited access. The nearest resident individual is less than 300 feet from the area affected by the release.

Substance Name	GW Soil	Substance Name	GW Soil
Arsenic	<b>✓</b> □	Barium	
Benzene		Cadmium	
Chloroform		Chromium	
Cis-1,2-Dichloroethene		Copper	
Ethylbenzene		Lead	
Nickel		Tetrachloroethene	
Xylenes		Zinc	

SITE NAME: Pineview Plaza Shopping Center

**LOCATION:** 6149 Old National Highway

College Park, Fulton County, GA 30349

Latitude 33 ° 35 ' 13 " N Longitude 84 ° 28 ' 22 " W

ACREAGE PARCEL NUMBER

DATE LISTED

0.2893 13-0125-LL-068-1 28.76 13-0125-LL-073-1 7/21/2005 7/21/2005

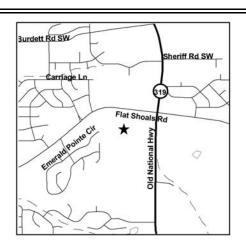
## LAST KNOWN PROPERTY OWNER:

Wal-Mart Real Estate Business Trust c/o Eric Zorn, Trustee

Troutman Sanders LLC c/o Gary Sheehan, Bank of America Plaza, 600 Peachtree Street, Suite 500

Atlanta, GA 30308

Interstate Holdings, Inc. 3990 Old Town Ave # B207 San Diego, CA 92110



### STATUS OF CLEANUP ACTIVITIES:

Hazardous Site Response Act cleanup levels have been met for source materials and soil. Investigations are being conducted to determine how much cleanup is necessary for groundwater.

CLEANUP PRIORITY: The Director has designated this site as a Class I

### GA EPD DIRECTOR'S DETERMINATION REGARDING CORRECTIVE ACTION:

The Director has determined that this site requires corrective action.

# REGULATED SUBSTANCES RELEASED, AND THREATS TO HUMAN HEALTH AND ENVIRONMENT POSED BY THE RELEASE:

This site has a known release of Vinyl chloride in groundwater at levels exceeding the reportable quantity. No human exposure via drinking water is suspected from this release. The nearest drinking water well is between 1 and 2 miles from the area affected by the release.

This site has a known release of Vinyl chloride in soil at levels exceeding the reportable quantity. This site has unlimited access. The nearest resident individual is between 301 and 1000 feet from the area affected by the release.

Substance Name	GW Soil	Substance Name	GW Soil
Cis-1,2-Dichloroethene	<b>V</b>	Tetrachloroethene	<b>V V</b>
trans-1,2-Dichloroethene		Trichloroethene	<b>✓ ✓</b>
Vinyl chloride	<b>V</b>		
Vinyl chloride	<b>V</b>		

SITE NAME: All Rental

8.0

LOCATION: 6045 Buford Highway

Norcross, Gwinnett County, GA 30071

Latitude 33 ° 56 ' 1 " N Longitude 84 ° 13 ' 08 " W

ACREAGE PARCEL NUMBER

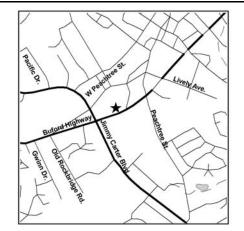
DATE LISTED

7/27/2005

LAST KNOWN PROPERTY OWNER:

All Rental, Inc. c/o Masoud Fakhrai 6045 Buford Highway Norcross, GA 30071

R6-244-038A



## STATUS OF CLEANUP ACTIVITIES:

Cleanup activities are being conducted for source materials and soil. Investigations are being conducted to determine how much cleanup is necessary for groundwater.

CLEANUP PRIORITY: The Director has designated this site as a Class I

## GA EPD DIRECTOR'S DETERMINATION REGARDING CORRECTIVE ACTION:

The Director has determined that this site requires corrective action.

# REGULATED SUBSTANCES RELEASED, AND THREATS TO HUMAN HEALTH AND ENVIRONMENT POSED BY THE RELEASE:

This site has a known release of Vinyl chloride in groundwater at levels exceeding the reportable quantity. No human exposure via drinking water is suspected from this release. The nearest drinking water well is between 2 and 3 miles from the area affected by the release.

This site has a known release of Tetrachloroethene in soil at levels exceeding the reportable quantity. This site has unlimited access. The nearest resident individual is less than 300 feet from the area affected by the release.

Substance Name	GW Soil	Substance Name	GW Soil
1,2-Dichloroethane	<b>✓</b>	Benzene	<b>✓</b> □
Cis-1,2-Dichloroethene	<b>✓</b>	Cumene	<b>✓</b> □
Ethylbenzene		Methyl ethyl ketone	
Tetrachloroethene	<b>✓</b>	Toluene	
Trichloroethene	<b>✓</b>	Vinyl chloride	
Xylenes			

SITE NAME: Franklin Street Site Franklin Street

Austell, Cobb County, GA 30106

Latitude 33 ° 48 ' 28 " N Longitude 84 ° 38 ' 31 " W

ACREAGE PARCEL NUMBER

1.55 18013900070, Tract 2 1.59 18013900070, Tract 1 DATE LISTED

7/27/2005 7/27/2005



## LAST KNOWN PROPERTY OWNER:

R. F. B. Enterprises, Inc. 1478 Friendship Church Road Douglasville, GA 30134 Eight Stones, LLC 4383 Lilburn Industiral Way Lilburn, GA 30408

## STATUS OF CLEANUP ACTIVITIES:

Hazardous Site Response Act cleanup levels have been met for source materials and soil. Investigations are being conducted to determine how much cleanup is necessary for groundwater.

CLEANUP PRIORITY: The Director has designated this site as a Class V

# GA EPD DIRECTOR'S DETERMINATION REGARDING CORRECTIVE ACTION:

The Director has determined that this site requires corrective action.

# REGULATED SUBSTANCES RELEASED, AND THREATS TO HUMAN HEALTH AND ENVIRONMENT POSED BY THE RELEASE:

This site has a known release of Trichloroethene in groundwater at levels exceeding the reportable quantity. No human exposure via drinking water is suspected from this release. The nearest drinking water well is less than 0.5 miles from the area affected by the release.

Substance Name	GW Soil Subst	stance Name	GW Soil
Cis-1,2-Dichloroethene		hloroethene	<b>✓</b> □

**SITE NAME:** Jack's Cleaners

LOCATION: 2520 Shallowford Road

Marietta, Cobb County, GA 30066

Latitude 34 ° 02 ' 25 " N Longitude 84 ° 28 ' 39 " W

ACREAGE PARCEL NUMBER

2.7

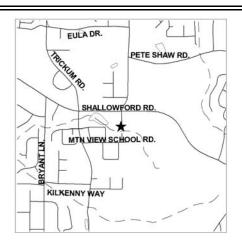
DATE LISTED

9/13/2005

### LAST KNOWN PROPERTY OWNER:

Fustino Enterprises, Inc. 2520 Shallowford Road, Suite M Marietta, GA 30066

160338 00720



## STATUS OF CLEANUP ACTIVITIES:

Investigations are being conducted to determine how much cleanup is necessary for source materials, soil, and groundwater.

CLEANUP PRIORITY: The Director has designated this site as a Class II

# GA EPD DIRECTOR'S DETERMINATION REGARDING CORRECTIVE ACTION:

Pending

# REGULATED SUBSTANCES RELEASED, AND THREATS TO HUMAN HEALTH AND ENVIRONMENT POSED BY THE RELEASE:

This site has a known release of Vinyl chloride in groundwater at levels exceeding the reportable quantity. No human exposure via drinking water is suspected from this release. The nearest drinking water well is between 1 and 2 miles from the area affected by the release.

This site has a known release of Tetrachloroethene in soil at levels exceeding the reportable quantity. This site has unlimited access. The nearest resident individual is less than 300 feet from the area affected by the release.

Substance Name	GW Soil	Substance Name	GW Soil
1,1-Dichloroethene	<b>✓</b>	Cis-1,2-Dichloroethene	<b>✓ ✓</b>
Tetrachloroethene		Trichloroethene	<b>✓ ✓</b>
Vinyl chloride	<b>✓</b>		

SITE NAME: Hometown Cleaners (Former)

1281 Atlanta Hwy LOCATION:

Madison, Morgan County, GA 30650

Latitude 33 ° 34 ' 55 " N Longitude 83 ° 29 ' 03 " W

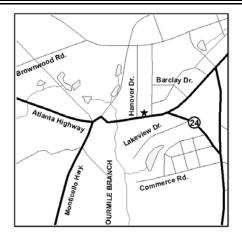
PARCEL NUMBER **ACREAGE** 

0.37

**DATE LISTED** 9/21/2005

M13-014 LAST KNOWN PROPERTY OWNER:

> Ervin Enterprises LLC c/o Betty Ervin 4580 Atlanta Highway Rutledge, Ga 30663



EPD received notification of a release to the following property(s), and determined on the indicated date that the property should be sublisted as part of this site.

**PARCEL NAME** ACREAGE PARCEL NUMBER DATE LISTED Flambeau, Inc 8.86 M23-001 9/23/2005

# STATUS OF CLEANUP ACTIVITIES:

Investigations are being conducted to determine how much cleanup is necessary for source materials, soil, and groundwater.

CLEANUP PRIORITY: The Director has designated this site as a Class II

GA EPD DIRECTOR'S DETERMINATION REGARDING CORRECTIVE ACTION:

Pending

## REGULATED SUBSTANCES RELEASED, AND THREATS TO HUMAN HEALTH AND ENVIRONMENT POSED BY THE RELEASE:

This site has a known release of Tetrachloroethene in groundwater at levels exceeding the reportable quantity. No human exposure via drinking water is suspected from this release. The nearest drinking water well is less than 0.5 miles from the area affected by the release.

Substance Name	GW Soil Substance Name	GW Soil
Tetrachloroethene		

SITE NAME: Rolling Hills Landfill LOCATION: 664 Lees Mills Road

College Park, Clayton County, GA 30349

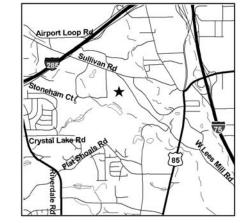
Latitude  $33^{\circ}36'56"N$  Longitude  $84^{\circ}24'59"W$ 

ACREAGE PARCEL NUMBER DATE LISTED

 2.7
 13074D A001
 10/11/2005

 53.57
 13074B A001
 10/11/2005

 28
 13055C A001
 10/11/2005



### LAST KNOWN PROPERTY OWNER:

Waste Management 5445 Triangle Pkwy, Suite 170 Norcross, GA 30092

### STATUS OF CLEANUP ACTIVITIES:

Cleanup activities are being conducted for source materials and groundwater.

CLEANUP PRIORITY: The Director has designated this site as a Class IV

### GA EPD DIRECTOR'S DETERMINATION REGARDING CORRECTIVE ACTION:

The Director has determined that this site requires corrective action.

# REGULATED SUBSTANCES RELEASED, AND THREATS TO HUMAN HEALTH AND ENVIRONMENT POSED BY THE RELEASE:

This site has a known release of Vinyl chloride in groundwater at levels exceeding the reportable quantity. No human exposure via drinking water is suspected from this release. The nearest drinking water well is between 2 and 3 miles from the area affected by the release.

Substance Name	GW Soil	Substance Name	GW Soil
1,1-Dichloroethane	<b>~</b>	1,2-Dichlorobenzene	<b>✓</b> □
Acetaldehyde		Acetone	
Barium		Benzene	
Chlorobenzene		Cis-1,2-Dichloroethene	<b>✓</b> □
Mercury		Nickel	
p-Dichlorobenzene	<b>✓</b> □	Vinyl chloride	

SITE NAME: Klouda Estate

LOCATION: GA Hwy. 96 and Fullwood Road

Fort Valley, Peach County, GA 31030

Latitude 32 ° 33 ' 28 " N Longitude 83 ° 50 ' 31 " W

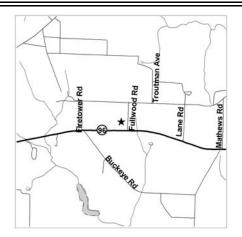
ACREAGE PARCEL NUMBER

DATE LISTED

114 030 065 C 10/25/2005

### LAST KNOWN PROPERTY OWNER:

Estate of Charles Joseph Klouda / Judith K. Abbott, Executrix
955 River Bend Drive
Cookeville, TN 38506



### STATUS OF CLEANUP ACTIVITIES:

Investigations are being conducted to determine how much cleanup is necessary for source materials, soil, and groundwater.

CLEANUP PRIORITY: The Director has designated this site as a Class II

## GA EPD DIRECTOR'S DETERMINATION REGARDING CORRECTIVE ACTION:

Pending

# REGULATED SUBSTANCES RELEASED, AND THREATS TO HUMAN HEALTH AND ENVIRONMENT POSED BY THE RELEASE:

This site has a known release of beta-Benzenehexachloride in groundwater at levels exceeding the reportable quantity. No human exposure via drinking water is suspected from this release. The nearest drinking water well is less than 0.5 miles from the area affected by the release.

This site has a known release of Endosulfan (alpha) in soil at levels exceeding the reportable quantity. This site has unlimited access. The nearest resident individual is less than 300 feet from the area affected by the release.

GW Soil	Substance Name	GW Soil
<b>✓</b>	Barium	
<b>✓</b>	Cadmium	
<b>✓</b>	Copper	
	DDE	
	Endosulfan (alpha)	
	Endosulfan-II	
<b>✓</b>	Mercury	
	Toxaphene	
		Barium Cadmium Copper DDE Endosulfan (alpha) Endosulfan-II Mercury

SITE NAME: Estech General Chemicals Albany

000F/00001/014

**LOCATION:** 1600 North Jackson Street

Albany, Dougherty County, GA 31701

Latitude  $31^{\circ}35'53"N$  Longitude  $84^{\circ}09'15"W$ 

ACREAGE PARCEL NUMBER

9.92

DATE LISTED

10/28/2005

### LAST KNOWN PROPERTY OWNER:

Diversified Ag. Services, Inc. P.O. Box 1350 Douglas, GA 31534



EPD received notification of a release to the following property(s), and determined on the indicated date that the property should be sublisted as part of this site.

PARCEL NAME ACREAGE PARCEL NUMBER DATE LISTED

Albany Brake & Supply Co.

2.14 0000F/00001/28A

6/19/2015

STATUS OF CLEANUP ACTIVITIES:

Cleanup activities are being conducted for source materials, soil, and groundwater.

CLEANUP PRIORITY: The Director has designated this site as a Class II

## GA EPD DIRECTOR'S DETERMINATION REGARDING CORRECTIVE ACTION:

Pending

# REGULATED SUBSTANCES RELEASED, AND THREATS TO HUMAN HEALTH AND ENVIRONMENT POSED BY THE RELEASE:

This site has a known release of Dieldrin in groundwater at levels exceeding the reportable quantity. No human exposure via drinking water is suspected from this release. The nearest drinking water well is less than 0.5 miles from the area affected by the release.

Substance Name	GW Soil	Substance Name	GW Soil
alpha-Benzenehexachloride	<b>✓</b>	Ammonia	
Arsenic		Benzene	
beta-Benzenehexachloride		bis(2-Ethylhexyl) phthalate	
DDD		DDE	
DDT		delta-Benzenehexachloride	
Dieldrin	<b>✓</b>	Dinitrotoluene	
Endosulfan sulfate		Endosulfan-II	
Endrin		Endrin metabolites	
Heptachlor		Hexachlorobenzene	
Lead		Lindane	
Toluene		Toxaphene	

SITE NAME: VIP Cleaners (former)
LOCATION: 4601 Satellite Blvd

Duluth, Gwinnett County, GA 30096

Latitude 33 ° 56 ' 29 " N Longitude 84 ° 09 ' 51 " W

ACREAGE PARCEL NUMBER

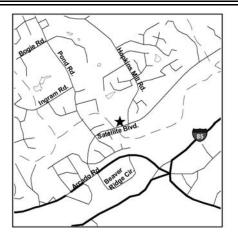
1.2

**DATE LISTED** 10/31/2005

LAST KNOWN PROPERTY OWNER:

6211 009

Turnbull Associates, LLP 6701 Yacht Club Dr. Panama City, FL 32404-9042



EPD received notification of a release to the following property(s), and determined on the indicated date that the property should be sublisted as part of this site.

 PARCEL NAME
 ACREAGE
 PARCEL NUMBER
 DATE LISTED

 0.544
 6211 001
 8/27/2006

### STATUS OF CLEANUP ACTIVITIES:

Cleanup activities are being conducted for source materials, soil, and groundwater.

CLEANUP PRIORITY: The Director has designated this site as a Class V

## GA EPD DIRECTOR'S DETERMINATION REGARDING CORRECTIVE ACTION:

The Director has determined that this site requires corrective action.

# REGULATED SUBSTANCES RELEASED, AND THREATS TO HUMAN HEALTH AND ENVIRONMENT POSED BY THE RELEASE:

This site has a known release of Tetrachloroethene in groundwater at levels exceeding the reportable quantity. No human exposure via drinking water is suspected from this release. The nearest drinking water well is between 0.5 and 1 miles from the area affected by the release.

Substance Name	GW Soil	Substance Name	GW Soil
Cis-1,2-Dichloroethene		Tetrachloroethene	<b>V V</b>
Trichloroethene	<b>~</b>	Vinyl chloride	<b>✓</b> □

SITE NAME: HTC Group LLC

**LOCATION:** 3695 Kennesaw North Industrial Parkway

Kennesaw, Cobb County, GA 30144

Latitude 34 ° 02 ' 42 " N Longitude 84 ° 36 ' 43 " W

ACREAGE PARCEL NUMBER

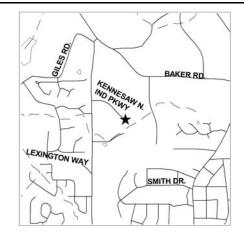
DATE LISTED

3.324 20009100250

11/23/2005

### LAST KNOWN PROPERTY OWNER:

Melro Development Group, LLC c/o Mickey Ensley, Registered Agent 3635 Stilesboro Road Kennesaw, GA 30152



### STATUS OF CLEANUP ACTIVITIES:

Hazardous Site Response Act cleanup levels have been met for source materials and soil. Investigations are being conducted to determine how much cleanup is necessary for groundwater.

CLEANUP PRIORITY: The Director has designated this site as a Class II

## GA EPD DIRECTOR'S DETERMINATION REGARDING CORRECTIVE ACTION:

Pending

# REGULATED SUBSTANCES RELEASED, AND THREATS TO HUMAN HEALTH AND ENVIRONMENT POSED BY THE RELEASE:

This site has a known release of Tetrachloroethene in groundwater at levels exceeding the reportable quantity. No human exposure via drinking water is suspected from this release. The nearest drinking water well is between 0.5 and 1 miles from the area affected by the release.

Substance Name	GW Soil	Substance Name	GW Soil
Tetrachloroethene	<b>~</b>		

SITE NAME: Coats American, Inc. LOCATION: 122 Maple Street

Rossville, Walker County, GA 30741

Latitude 34 ° 58 ' 39 " N Longitude 85 ° 17 ' 38 " W

ACREAGE PARCEL NUMBER

8

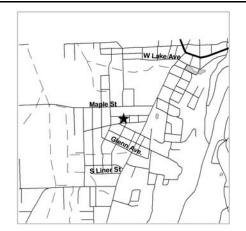
DATE LISTED

12/13/2005

LAST KNOWN PROPERTY OWNER:

2007 006

Walker County 101 South Duke Street / P.O Box 445 Lafayette, GA 30728-0445



## STATUS OF CLEANUP ACTIVITIES:

Cleanup activities are being conducted for source materials and soil. Investigations are being conducted to determine how much cleanup is necessary for groundwater.

CLEANUP PRIORITY: The Director has designated this site as a Class II

# GA EPD DIRECTOR'S DETERMINATION REGARDING CORRECTIVE ACTION:

Pending

# REGULATED SUBSTANCES RELEASED, AND THREATS TO HUMAN HEALTH AND ENVIRONMENT POSED BY THE RELEASE:

This site has a release of Benzo(b)fluoranthene that exceeds a reportable quantity because it has the potential to contaminate groundwater. No human exposure via drinking water is suspected from this release. The nearest drinking water well is between 0.5 and 1 miles from the area affected by the release.

This site has a known release of Benzo(b)fluoranthene in soil at levels exceeding the reportable quantity. This site has unlimited access. The nearest resident individual is less than 300 feet from the area affected by the release.

Substance Name	GW Soil	Substance Name	GW Soil
1,1,1-Trichloroethane		1,1-Dichloroethane	
1,1-Dichloroethene		1,2,3-Trichloropropane	
1,2,4-Trichlorobenzene		1,2-Dichlorobenzene	
Arsenic		Barium	
Benzene		Benzo(b)fluoranthene	
Chloroethane		Chloroform	
Chromium		Chrysene	
Cis-1,2-Dichloroethene		Ethylbenzene	
Fluoranthene		Lead	
Naphthalene		p-Dichlorobenzene	
Phenanthrene		Pyrene	
Tetrachloroethene		Toluene	
trans-1,2-Dichloroethene		Trichloroethene	
Vinyl chloride		Xylenes	

SITE NAME: Chase Road Property LOCATION: 522 Chase Road

Cornelia, Habersham County, GA 30531

Latitude 34 ° 31 ' 04 " N Longitude 83 ° 30 ' 43 " W

ACREAGE PARCEL NUMBER

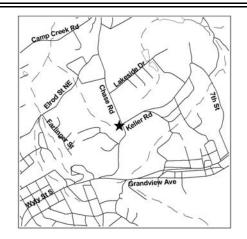
DATE LISTED

114 B010 1/31/2006

## LAST KNOWN PROPERTY OWNER:

Randy & Phyllis Haney 715 Mud Creek Road Alto, Ga 30510

30.52



# STATUS OF CLEANUP ACTIVITIES:

Cleanup activities are being conducted for source materials, soil, and groundwater.

CLEANUP PRIORITY: The Director has designated this site as a Class I

### GA EPD DIRECTOR'S DETERMINATION REGARDING CORRECTIVE ACTION:

The Director has determined that this site requires corrective action.

# REGULATED SUBSTANCES RELEASED, AND THREATS TO HUMAN HEALTH AND ENVIRONMENT POSED BY THE RELEASE:

This site has a known release of 1,1,2-Trichloroethane in groundwater at levels exceeding the reportable quantity. This release has resulted in known human exposure greater than or equal to the MCL for 1,1,2-Trichloroethane.

This site has a suspected release of 1,1,2-Trichloroethane in soil at levels exceeding the reportable quantity. This site has unlimited access. The nearest resident individual is less than 300 feet from the area affected by the release.

The Director has determined that a release of regulated substances from groundwater has posed a threat to a water of the state.

Substance Name	GW Soil	Substance Name	GW Soil
1,1,2-Trichloroethane	<b>V</b>	1,1-Dichloroethene	
1,2-Dichloroethane	<b>✓</b>	Acetone	
Chloroethane		Dichloromethane	
o-Xylene	<b>✓</b>	Tetrachloroethene	
Toluene	<b>✓</b>	Trichloroethene	
Vinyl chloride	<b>✓</b>		

SITE NAME: Statesboro Highway Creosote Site

6476 Statesboro Highway LOCATION:

Sylvania, Screven County, GA 30467

Latitude 32 ° 35 ' 24 " N Longitude 81 ° 42 ' 21 " W

PARCEL NUMBER **ACREAGE** 

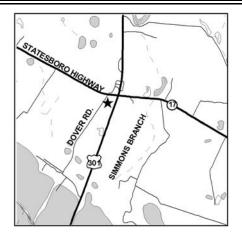
**DATE LISTED** 

1/20/2006



1.97

Benjamin and Sandra Jeffers 6476 Statesboro Highway Sylvania, GA 30467



# STATUS OF CLEANUP ACTIVITIES:

Investigations are being conducted to determine how much cleanup is necessary for source materials, soil, and groundwater.

CLEANUP PRIORITY: The Director has designated this site as a Class I

# GA EPD DIRECTOR'S DETERMINATION REGARDING CORRECTIVE ACTION:

The Director has determined that this site requires corrective action.

## REGULATED SUBSTANCES RELEASED, AND THREATS TO HUMAN HEALTH AND ENVIRONMENT POSED BY THE RELEASE:

This site has a known release of Creosote in soil at levels exceeding the reportable quantity. This site has unlimited access. The nearest resident individual is less than 300 feet from the area affected by the release.

Substance Name	GW Soil Substance Name	GW Soil
Creosote	<b>✓ ✓</b>	

SITE NAME: Square D Company (Former) LOCATION: 1401 Marietta Blvd. NW

Atlanta, Fulton County, GA 30318

Latitude 33 ° 47 ' 34 " N Longitude 84 ° 25 ' 48 " W

ACREAGE PARCEL NUMBER

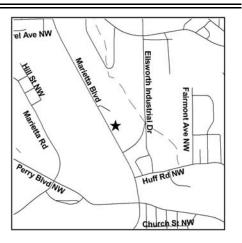
DATE LISTED

5.3 1701900070444 2.63 170191LL1465 3.48 17019100070451

1/13/2006 1/13/2006 1/13/2006

## LAST KNOWN PROPERTY OWNER:

Art Laminating & Finishing, LLC 2701 Wilmarco Ave.
Baltimore, MD 21223



## STATUS OF CLEANUP ACTIVITIES:

Hazardous Site Response Act cleanup levels have been met for source materials and soil through institutional and engineering controls to eliminate or reduce present and future threats to human health and the environment. Cleanup activities are being conducted for groundwater.

CLEANUP PRIORITY: The Director has designated this site as a Class II

GA EPD DIRECTOR'S DETERMINATION REGARDING CORRECTIVE ACTION:

Pending

# REGULATED SUBSTANCES RELEASED, AND THREATS TO HUMAN HEALTH AND ENVIRONMENT POSED BY THE RELEASE:

The Director has determined that a release of regulated substances from groundwater to a water of the state has resulted in an exceedance of state water quality standards.

Substance Name	GW Soil	Substance Name	GW Soil
1,1,1-Trichloroethane		1,1,2,2-Tetrachloroethane	
1,1,2-Trichloroethane		1,1-Dichloroethane	
1,1-Dichloroethene	<b>✓</b>	1,2-Dichloroethane	
Chloroethane	<b>✓</b>	Chloroform	
Cis-1,2-Dichloroethene	<b>✓</b>	Crotonaldehyde, (E)	
Dichlorobromomethane	<b>✓</b>	Dichloromethane	
Ethylbenzene	<b>✓</b>	Methyl ethyl ketone	
Tetrachloroethene		Toluene	
trans-1,2-Dichloroethene	<b>✓</b>	Trichloroethene	
Vinyl chloride		Xylenes	

**SITE NAME:** Chemical Specialists and Development, Inc.

**LOCATION:** 2275 Tucker Industrial Road

Tucker, DeKalb County, GA 30084

Latitude 33 ° 51 ' 07 " N Longitude 84 ° 12 ' 10 " W

ACREAGE PARCEL NUMBER

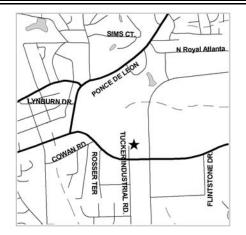
DATE LISTED

3.9 1821503004

1/27/2006

### LAST KNOWN PROPERTY OWNER:

Chevron Environmental Management Company c/o Coryl A Weekley 6101 Bollinger Canyon Road San Ramon, CA 94583



### STATUS OF CLEANUP ACTIVITIES:

Cleanup activities are being conducted for source materials, soil, and groundwater.

CLEANUP PRIORITY: The Director has designated this site as a Class V

## GA EPD DIRECTOR'S DETERMINATION REGARDING CORRECTIVE ACTION:

The Director has determined that this site requires corrective action.

# REGULATED SUBSTANCES RELEASED, AND THREATS TO HUMAN HEALTH AND ENVIRONMENT POSED BY THE RELEASE:

This site has a known release of Vinyl chloride in groundwater at levels exceeding the reportable quantity. No human exposure via drinking water is suspected from this release. The nearest drinking water well is between 2 and 3 miles from the area affected by the release.

Substance Name	GW Soil	Substance Name	GW Soil
1,1,1-Trichloroethane	<b>~</b>	1,1,2-Trichloroethane	
1,1-Dichloroethane		1,1-Dichloroethene	
1,2,4-Trichlorobenzene		1,2-Dichlorobenzene	
1,2-Dichloroethane		1,2-Dichloropropane	
Acetone		Acetophenone	
Benzene	<b>✓</b>	Butyl benzyl phthalate	
Chlorobenzene		Chloroethane	
Chloroform		Cis-1,2-Dichloroethene	
Cumene		Cyclohexane	
Dibutyl phthalate	<b>✓</b>	Dichloromethane	
Diethyl phthalate		Di-n-octyl phthalate	
Ethylbenzene	<b>✓</b>	Isophorone	
m-Cresol		m-Dichlorobenzene	
Methyl ethyl ketone	<b>✓</b>	Methyl isobutyl ketone	
Naphthalene		o-Cresol	
p-Dichlorobenzene	<b>✓</b>	Phenol	
Styrene		Tetrachloroethene	
Toluene		trans-1,2-Dichloroethene	
Trichloroethene		Vinyl chloride	
Xylenes			

SITE NAME: Thomas & Co., Inc. 1010 North Hill Street LOCATION:

Griffin, Spalding County, GA 30223

Latitude 33 o 15 ' 54 " N Longitude 84 ° 15 ' 39 " W

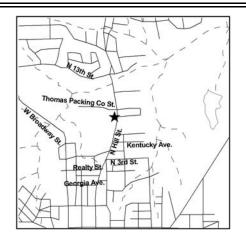
**ACREAGE** PARCEL NUMBER

**DATE LISTED** 003A01007 Griffin District 01 5/24/2006

LAST KNOWN PROPERTY OWNER:

City of Griffin P.O. Box T Griffin, GA 30224

13.86



# STATUS OF CLEANUP ACTIVITIES:

Cleanup activities are being conducted for source materials. Investigations are being conducted to determine how much cleanup is necessary for groundwater.

CLEANUP PRIORITY: The Director has designated this site as a Class II

# GA EPD DIRECTOR'S DETERMINATION REGARDING CORRECTIVE ACTION:

Pending

## REGULATED SUBSTANCES RELEASED, AND THREATS TO HUMAN HEALTH AND ENVIRONMENT POSED BY THE RELEASE:

This site has a known release of Lead in soil at levels exceeding the reportable quantity. This site has limited access. The nearest resident individual is between 301 and 1000 feet from the area affected by the release.

Substance Name	GW Soil	Substance Name	GW Soil
Acenaphthene		Anthracene	
Antimony		Arsenic	
Barium		Benzo(a)anthracene	
Benzo(a)pyrene		Benzo(b)fluoranthene	
Benzo(ghi)perylene		Benzo(k)fluoranthene	
Beryllium		Cadmium	
Chromium		Chrysene	
Copper		Dibenzo(a,h)anthracene	
Fluoranthene		Fluorene	
Indeno(1,2,3-cd)pyrene		Lead	<b>✓</b>
Mercury		Naphthalene	
Nickel		Phenanthrene	
Pyrene		Selenium	
Silver		Thallium	
Zinc			

SITE NAME: Trinity Dry Cleaners LOCATION: 1320 Dawson Road

Albany, Dougherty County, GA 31707

Latitude 31 ° 35 ' 12 " N Longitude 84 ° 11 ' 05 " W

ACREAGE PARCEL NUMBER

DATE LISTED

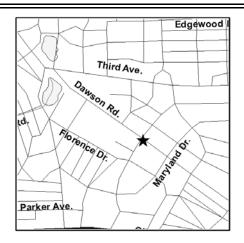
6/23/2006

### LAST KNOWN PROPERTY OWNER:

000GG/00025/12A

ABL Dawson Rd., LLC P. O. Box 23024 Columbus, GA 31902

0.27



# STATUS OF CLEANUP ACTIVITIES:

Cleanup activities are being conducted for source materials, soil, and groundwater.

CLEANUP PRIORITY: The Director has designated this site as a Class II

### GA EPD DIRECTOR'S DETERMINATION REGARDING CORRECTIVE ACTION:

Pending

# REGULATED SUBSTANCES RELEASED, AND THREATS TO HUMAN HEALTH AND ENVIRONMENT POSED BY THE RELEASE:

This site has a known release of Tetrachloroethene in groundwater at levels exceeding the reportable quantity. No human exposure via drinking water is suspected from this release. The nearest drinking water well is less than 0.5 miles from the area affected by the release.

Substance Name	GW Soil	Substance Name	GW Soil
Cis-1,2-Dichloroethene	<b>✓</b> □	Tetrachloroethene	<b>✓ ✓</b>
Trichloroethene			

SITE NAME: Hydro Aluminum

371 Industrial Parkway LOCATION:

Moultrie, Colquitt County, GA 31768

Latitude 31 o 10 ' 48 " N Longitude 83 ° 44 ' 31 " W

PARCEL NUMBER **ACREAGE** 

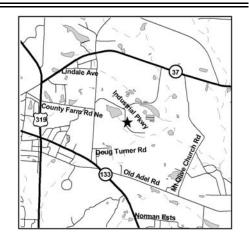
23.97

**DATE LISTED** 7/23/2006 7/23/2006

C045C 029 65.49 C045C 028

## LAST KNOWN PROPERTY OWNER:

Colquitt Warehouses, LLC. 470 BCT Gin Road Quitman, GA 31643-8582



### STATUS OF CLEANUP ACTIVITIES:

Cleanup activities are being conducted for source materials, soil, and groundwater.

CLEANUP PRIORITY: The Director has designated this site as a Class I

## GA EPD DIRECTOR'S DETERMINATION REGARDING CORRECTIVE ACTION:

The Director has determined that this site requires corrective action.

## REGULATED SUBSTANCES RELEASED, AND THREATS TO HUMAN HEALTH AND ENVIRONMENT POSED BY THE RELEASE:

This site has a known release of Vinyl chloride in groundwater at levels exceeding the reportable quantity. No human exposure via drinking water is suspected from this release. The nearest drinking water well is between 0.5 and 1 miles from the area affected by the release.

This site has a suspected release of Lead in soil at levels exceeding the reportable quantity. This site has unlimited access. The nearest resident individual is between 301 and 1000 feet from the area affected by the release.

Substance Name	GW Soil	Substance Name	GW Soil
1,1,2-Trichloroethane		1,1-Dichloroethane	<b>V</b>
1,1-Dichloroethene	<b>✓</b>	Benzene	lacksquare
Cadmium	<b>✓</b>	Carbon disulfide	<b>~</b>
Chloroform	<b>✓</b>	Chromium	<b>✓ ✓</b>
Cis-1,2-Dichloroethene	<b>✓</b>	Cumene	<b>✓</b> □
Dichloromethane	<b>✓</b>	Ethylbenzene	
Lead	<b>✓ ✓</b>	Mercury	<b>✓ ✓</b>
Nickel	<b>✓</b>	Silver	
Tetrachloroethene	<b>✓</b>	Toluene	<b>~</b>
trans-1,2-Dichloroethene	<b>✓</b>	Trichloroethene	<b>✓ ✓</b>
Vinyl chloride	<b>✓</b>	Xylenes	<b>~</b>

SITE NAME: Gibson - CR 50 Ph. 1 MSWLF

**LOCATION:** County Road 50

Gibson, Glascock County, GA 30810

Latitude  $33^{\circ}$  12 ' 39 " N Longitude  $82^{\circ}$  36 ' 34 " W

ACREAGE PARCEL NUMBER

36.42

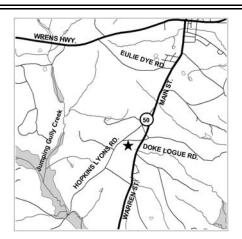
DATE LISTED

6/28/2006

LAST KNOWN PROPERTY OWNER:

021 - 014

Glascock County 62 E. Main Street / P. O. Box 66 Gibson, GA 30810



## STATUS OF CLEANUP ACTIVITIES:

Cleanup activities are being conducted for source materials and groundwater.

CLEANUP PRIORITY: The Director has designated this site as a Class IV

### GA EPD DIRECTOR'S DETERMINATION REGARDING CORRECTIVE ACTION:

The Director has determined that this site requires corrective action.

## REGULATED SUBSTANCES RELEASED, AND THREATS TO HUMAN HEALTH AND ENVIRONMENT POSED BY THE RELEASE:

This site has a known release of Mercury in groundwater at levels exceeding the reportable quantity. No human exposure via drinking water is suspected from this release. The nearest drinking water well is between 0.5 and 1 miles from the area affected by the release.

Substance Name	GW Soil	Substance Name	GW Soil
Barium		Mercury	<b>~</b>
Zinc			
<u> </u>	·		

SITE NAME: Richmond County - Dean's Bridge Road

LOCATION: 4330 Dean's Bridge Road

Blythe, Richmond County, GA 30805

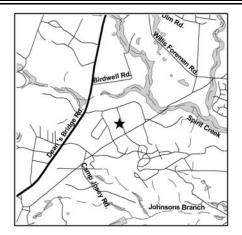
Latitude 33 ° 21 ' 00 " N Longitude 82 ° 08 ' 13 " W

 ACREAGE
 PARCEL NUMBER
 DATE LISTED

 1199.9
 176-0-001-00-0
 7/28/2006

#### LAST KNOWN PROPERTY OWNER:

City of Augusta 530 Greene Street, Room 806 Augusta, GA 30901



## STATUS OF CLEANUP ACTIVITIES:

Cleanup activities are being conducted for source materials and groundwater.

CLEANUP PRIORITY: The Director has designated this site as a Class IV

### GA EPD DIRECTOR'S DETERMINATION REGARDING CORRECTIVE ACTION:

The Director has determined that this site requires corrective action.

## REGULATED SUBSTANCES RELEASED, AND THREATS TO HUMAN HEALTH AND ENVIRONMENT POSED BY THE RELEASE:

This site has a known release of Vinyl chloride in groundwater at levels exceeding the reportable quantity. No human exposure via drinking water is suspected from this release. The nearest drinking water well is less than 0.5 miles from the area affected by the release.

Substance Name	GW Soil	Substance Name	GW Soil
1,1-Dichloroethane		Arsenic	
Barium		Benzene	
Cis-1,2-Dichloroethene		Dichlorodifluoromethane	
Ethylbenzene	<b>~</b>	Mercury	
p-Dichlorobenzene		Tetrachloroethene	
Toluene	<b>~</b>	Trichloroethene	
Trichlorofluoromethane		Vinyl chloride	

SITE NAME: Floyd County - Berryhill Road Sanitary Landfill

LOCATION: Berryhill Road

Rome, Floyd County, GA 30165

Latitude 34 ° 18 ' 32 " N Longitude 85 ° 16 ' 40 " W

ACREAGE PARCEL NUMBER

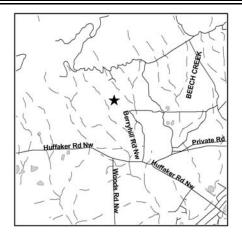
DATE LISTED

50 G12X010

9/8/2006

#### LAST KNOWN PROPERTY OWNER:

Floyd County PO Box 946 Rome, GA 30161



## STATUS OF CLEANUP ACTIVITIES:

Cleanup activities are being conducted for source materials and groundwater.

CLEANUP PRIORITY: The Director has designated this site as a Class IV

#### GA EPD DIRECTOR'S DETERMINATION REGARDING CORRECTIVE ACTION:

The Director has determined that this site requires corrective action.

## REGULATED SUBSTANCES RELEASED, AND THREATS TO HUMAN HEALTH AND ENVIRONMENT POSED BY THE RELEASE:

This site has a known release of Nickel in groundwater at levels exceeding the reportable quantity. No human exposure via drinking water is suspected from this release. The nearest drinking water well is between 2 and 3 miles from the area affected by the release.

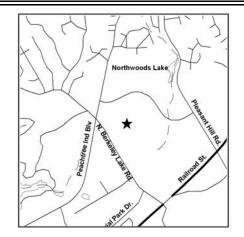
Substance Name	GW Soil	Substance Name	GW Soil
Barium		Chlorobenzene	
Cis-1,2-Dichloroethene		Lead	
Nickel		p-Dichlorobenzene	
Zinc			

SITE NAME: North Berkeley Lake Road Site LOCATION: North Berkeley Lake Road

Duluth, Gwinnett County, GA 300963006

Latitude 33 ° 59 ' 00 " N Longitude 84 ° 10 ' 07 " W

ACREAGE	PARCEL NUMBER	DATE LISTED
3.99	6290 232	2/25/2014
4.72	6267 050	2/14/2014
10.33	6267 031	2/14/2014
3	6267 028	12/6/2013



#### LAST KNOWN PROPERTY OWNER:

3312 Berkeley Lake Road Investors, LLC

53 State St. FL38 Boston, MA 02109

Gwinnett County Fire Department
408 Hurrican Shoals Road NE
4025 Buford Hwy
Lawrenceville, GA 30046
Duluth, GA 30096

Berkeley Lake Village Owners Assn LLC

P.O. Box 283

Adairsville, GA 30103

Diamond Crystal Brands

3245 North Berkeley Lake Road

Duluth, GA 30096

### STATUS OF CLEANUP ACTIVITIES:

Cleanup activities are being conducted for source materials, soil, and groundwater.

CLEANUP PRIORITY: The Director has designated this site as a Class I

### GA EPD DIRECTOR'S DETERMINATION REGARDING CORRECTIVE ACTION:

The Director has determined that this site requires corrective action.

## REGULATED SUBSTANCES RELEASED, AND THREATS TO HUMAN HEALTH AND ENVIRONMENT POSED BY THE RELEASE:

This site has a known release of Arsenic in groundwater at levels exceeding the reportable quantity. No human exposure via drinking water is suspected from this release. The nearest drinking water well is between 1 and 2 miles from the area affected by the release.

This site has a known release of Arsenic in soil at levels exceeding the reportable quantity. This site has unlimited access. The nearest resident individual is between 301 and 1000 feet from the area affected by the release.

Substance Name	GW Soil	Substance Name	GW Soil
Arsenic	<b>✓</b>		

SITE NAME: Lucky Cleaners (Former)
LOCATION: 2801 Washington Road

Augusta, Richmond County, GA 30909

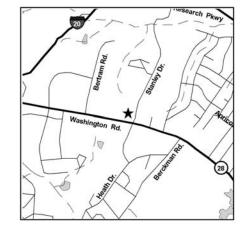
Latitude  $33^{\circ}30'41"N$  Longitude  $82^{\circ}01'45"W$ 

ACREAGE PARCEL NUMBER DATE LISTED

0.83 013-0-013-01-0 10/13/2006

0.83 013-0-013-02-0 10/13/2006

20.05 013-0-013-00-0 10/13/2006



### LAST KNOWN PROPERTY OWNER:

The Kroger Company c/o Property Tax 1014 Vine Street, 7th Floor Cincinnati, OH 45202 While We Were Young 9131 Anson Way, Suite 305 Raleigh, NC 27615

NIKI Washington Rd., LLC 11260 El Camina Real, Suite 220 San Diego, CA 92130-2676

#### STATUS OF CLEANUP ACTIVITIES:

Cleanup activities are being conducted for source materials, soil, and groundwater.

CLEANUP PRIORITY: The Director has designated this site as a Class II

### GA EPD DIRECTOR'S DETERMINATION REGARDING CORRECTIVE ACTION:

Pending

## REGULATED SUBSTANCES RELEASED, AND THREATS TO HUMAN HEALTH AND ENVIRONMENT POSED BY THE RELEASE:

This site has a known release of Tetrachloroethene in groundwater at levels exceeding the reportable quantity. No human exposure via drinking water is suspected from this release. The nearest drinking water well is less than 0.5 miles from the area affected by the release.

Substance Name	GW Soil	Substance Name	GW Soil
Cis-1,2-Dichloroethene	<b>✓</b>	Tetrachloroethene	<b>V V</b>
Trichloroethene	<b>✓</b>		

SITE NAME: Robert Bosch Tool Corporation Meadowbrook Industrial Park LOCATION:

Toccoa, Stephens County, GA 30577

Latitude 34 o 31 ' 42 " N Longitude 83 ° 16 ' 57 " W

PARCEL NUMBER **ACREAGE** 

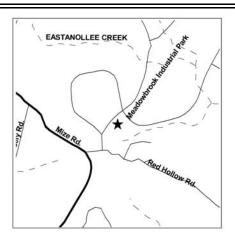
20.29

**DATE LISTED** 

9/30/2006



Stephens County Development Authority P.O. Box 340 Toccoa, GA 30577



## STATUS OF CLEANUP ACTIVITIES:

Cleanup activities are being conducted for source materials, soil, and groundwater.

CLEANUP PRIORITY: The Director has designated this site as a Class I

### GA EPD DIRECTOR'S DETERMINATION REGARDING CORRECTIVE ACTION:

The Director has determined that this site requires corrective action.

## REGULATED SUBSTANCES RELEASED, AND THREATS TO HUMAN HEALTH AND ENVIRONMENT POSED BY THE RELEASE:

This site has a known release of Arsenic in groundwater at levels exceeding the reportable quantity. No human exposure via drinking water is suspected from this release. The nearest drinking water well is between 0.5 and 1 miles from the area affected by the release.

This site has a suspected release of Arsenic in soil at levels exceeding the reportable quantity. This site has unlimited access. The nearest resident individual is between 301 and 1000 feet from the area affected by the release.

Substance Name	GW Soil	Substance Name	GW Soil
Arsenic	<b>V</b>	Cadmium	
Trichloroethene			
			<del>-</del>

SITE NAME: Toto Distribution (Former)
LOCATION: 1000 Industry Drive

Savannah, Chatham County, GA 31415

Latitude 32 ° 04 ' 55 " N Longitude 81 ° 06 ' 36 " W

ACREAGE PARCEL NUMBER

DATE LISTED

1/16/2007

LAST KNOWN PROPERTY OWNER:

2-0018-01-009

CST Leasing, Inc. PO Box 7179 Garden City, GA 31418

19.4



## STATUS OF CLEANUP ACTIVITIES:

Hazardous Site Response Act cleanup levels have been met for source materials and soil. Investigations are being conducted to determine how much cleanup is necessary for groundwater.

CLEANUP PRIORITY: The Director has designated this site as a Class II

## GA EPD DIRECTOR'S DETERMINATION REGARDING CORRECTIVE ACTION:

Pending

## REGULATED SUBSTANCES RELEASED, AND THREATS TO HUMAN HEALTH AND ENVIRONMENT POSED BY THE RELEASE:

This site has a known release of Lead in groundwater at levels exceeding the reportable quantity. No human exposure via drinking water is suspected from this release. The nearest drinking water well is between 0.5 and 1 miles from the area affected by the release.

This site has a suspected release of Lead in soil at levels exceeding the reportable quantity. This site has unlimited access. The nearest resident individual is between 301 and 1000 feet from the area affected by the release.

Substance Name	GW Soil	Substance Name	GW Soil
Arsenic		Barium	
Cadmium		Chromium	
Lead			
			<u>-</u>

SITE NAME: Stewart County Landfill, CR 145 S Ph 2 (SL)

LOCATION: CR 145

Lumpkin, Stewart County, GA 31815

Latitude  $32^{\circ} 02' 15"N$  Longitude  $84^{\circ} 46' 38"W$ 

ACREAGE PARCEL NUMBER

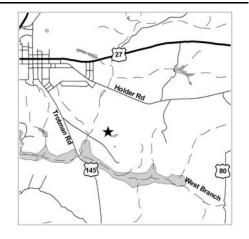
DATE LISTED

130 059 004 4/24/2007

### LAST KNOWN PROPERTY OWNER:

Stewart County (Board of Commissioners) PO Box 157

Lumpkin, GA 31815



## STATUS OF CLEANUP ACTIVITIES:

Cleanup activities are being conducted for source materials and groundwater.

CLEANUP PRIORITY: The Director has designated this site as a Class IV

### GA EPD DIRECTOR'S DETERMINATION REGARDING CORRECTIVE ACTION:

The Director has determined that this site requires corrective action.

## REGULATED SUBSTANCES RELEASED, AND THREATS TO HUMAN HEALTH AND ENVIRONMENT POSED BY THE RELEASE:

This site has a known release of Arsenic in groundwater at levels exceeding the reportable quantity. No human exposure via drinking water is suspected from this release. The nearest drinking water well is between 1 and 2 miles from the area affected by the release.

Substance Name	GW Soil	Substance Name	GW Soil
1,1-Dichloroethene	<b>✓</b>	Arsenic	
Barium	<b>✓</b>	Chlorobenzene	
Cis-1,2-Dichloroethene	<b>✓</b>	Lead	
p-Dichlorobenzene	<b>✓</b>		


SITE NAME: Warren County - Shoals Street #2 MSWL

421 Shoals Street LOCATION:

Warrenton, Warren County, GA 30828

Latitude 33 ° 23 ' 56 " N Longitude 82 ° 40 ' 16 " W

**ACREAGE** 





## STATUS OF CLEANUP ACTIVITIES:

521 Main Street - PO Box 46

Warrenton, GA 30828

Cleanup activities are being conducted for source materials and groundwater.

CLEANUP PRIORITY: The Director has designated this site as a Class IV

#### GA EPD DIRECTOR'S DETERMINATION REGARDING CORRECTIVE ACTION:

The Director has determined that this site requires corrective action.

## REGULATED SUBSTANCES RELEASED, AND THREATS TO HUMAN HEALTH AND ENVIRONMENT POSED BY THE RELEASE:

This site has a known release of Mercury in groundwater at levels exceeding the reportable quantity. No human exposure via drinking water is suspected from this release. The nearest drinking water well is between 0.5 and 1 miles from the area affected by the release.

Substance Name	GW Soil	Substance Name	GW Soil
1,1-Dichloroethane		Cis-1,2-Dichloroethene	
Mercury	<b>✓</b>	Xylenes	✓ 🗆

SITE NAME: Worth County SR 112 MSWL LOCATION: 797 Ephesus Church Road

Sylvester, Worth County, GA 31791

Latitude 31 ° 33 ' 11 " N Longitude 83 ° 47 ' 33 " W

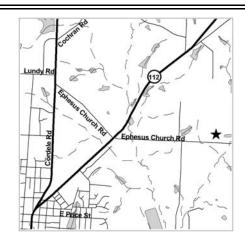
ACREAGE PARCEL NUMBER

DATE LISTED 4/24/2007 4/24/2007 4/24/2007

55.06 0073-041-00C 55.1 0073-041-00B 45 0073-041-00A

## LAST KNOWN PROPERTY OWNER:

Worth County 201 North Main Street, Room 30 Sylvester, GA 31721



#### STATUS OF CLEANUP ACTIVITIES:

Cleanup activities are being conducted for source materials and groundwater.

CLEANUP PRIORITY: The Director has designated this site as a Class IV

#### GA EPD DIRECTOR'S DETERMINATION REGARDING CORRECTIVE ACTION:

The Director has determined that this site requires corrective action.

## REGULATED SUBSTANCES RELEASED, AND THREATS TO HUMAN HEALTH AND ENVIRONMENT POSED BY THE RELEASE:

This site has a known release of Beryllium in groundwater at levels exceeding the reportable quantity. No human exposure via drinking water is suspected from this release. The nearest drinking water well is between 1 and 2 miles from the area affected by the release.

Substance Name	GW Soil	Substance Name	GW Soil
1,1-Dichloroethane	<b>✓</b>	Arsenic	<b>✓</b>
Barium	<b>✓</b>	Benzene	
Beryllium	<b>✓</b>	Chlorobenzene	
Cis-1,2-Dichloroethene	<b>✓</b>	Copper	
Lead	<b>✓</b>	Mercury	<b>✓</b> □
Methylene bromide	<b>✓</b>	Toluene	
Vinyl chloride	<b>✓</b>		

SITE NAME: Calhoun County SR 45 Morgan (SL)

**LOCATION:** 25753 Highway 45

Morgan, Calhoun County, GA 31746

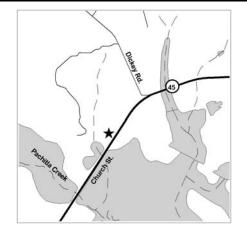
Latitude 31 ° 32 ' 06 " N Longitude 84 ° 39 ' 00 " W

ACREAGE PARCEL NUMBER DATE LISTED

51.75 0045 019A 2/24/2007

#### LAST KNOWN PROPERTY OWNER:

Calhoun County PO Box 226 Morgan, GA 31746



## STATUS OF CLEANUP ACTIVITIES:

Cleanup activities are being conducted for source materials and groundwater.

CLEANUP PRIORITY: The Director has designated this site as a Class IV

### GA EPD DIRECTOR'S DETERMINATION REGARDING CORRECTIVE ACTION:

The Director has determined that this site requires corrective action.

## REGULATED SUBSTANCES RELEASED, AND THREATS TO HUMAN HEALTH AND ENVIRONMENT POSED BY THE RELEASE:

This site has a known release of Lead in groundwater at levels exceeding the reportable quantity. No human exposure via drinking water is suspected from this release. The nearest drinking water well is between 2 and 3 miles from the area affected by the release.

Substance Name	GW Soil	Substance Name	GW Soil
1,1-Dichloroethane	<b>V</b>	Antimony	<b>✓</b>
Arsenic	<b>✓</b> □	Barium	
Benzene	<b>✓</b> □	Cadmium	
Chlorobenzene	<b>~</b>	Chromium	
Cis-1,2-Dichloroethene	<b>~</b>	Copper	
Lead		Mercury	
p-Dichlorobenzene		Selenium	
Silver	<b>~</b>	Vanadium pentoxide	
Zinc	<b>✓</b> □		

SITE NAME: Paulding County - Gulledge Road MSWL

**LOCATION:** County Services Lane

Dallas, Paulding County, GA 30132

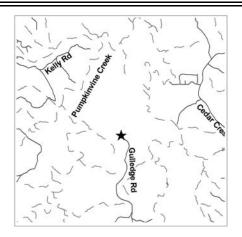
Latitude 34 ° 01 ' 12 " N Longitude 84 ° 48 ' 03 " W

ACREAGE PARCEL NUMBER DATE LISTED

165.42 052.2.2.001.0000 4/24/2007

#### LAST KNOWN PROPERTY OWNER:

Paulding County 240 Constitution Blvd. Dallas, GA 30132



## STATUS OF CLEANUP ACTIVITIES:

Cleanup activities are being conducted for source materials and groundwater.

CLEANUP PRIORITY: The Director has designated this site as a Class IV

### GA EPD DIRECTOR'S DETERMINATION REGARDING CORRECTIVE ACTION:

The Director has determined that this site requires corrective action.

# REGULATED SUBSTANCES RELEASED, AND THREATS TO HUMAN HEALTH AND ENVIRONMENT POSED BY THE RELEASE:

This site has a known release of Vinyl chloride in groundwater at levels exceeding the reportable quantity. No human exposure via drinking water is suspected from this release. The nearest drinking water well is between 2 and 3 miles from the area affected by the release.

Substance Name	GW Soil	Substance Name	GW Soil
1,1,1-Trichloroethane	<b>~</b>	1,1-Dichloroethane	<b>✓</b> □
1,1-Dichloroethene	<b>~</b>	Acetone	
Carbon disulfide	<b>~</b>	Cis-1,2-Dichloroethene	<b>✓</b> □
Dichlorodifluoromethane		Dichloromethane	<b>✓</b> □
Naphthalene	<b>~</b>	p-Dichlorobenzene	<b>✓</b> □
Tetrachloroethene		Trichloroethene	
Vinyl chloride	<b>~</b>	Xylenes	

SITE NAME: Harris County Hamilton Road E MSWL

LOCATION: 4078 Barnes Mill Road

Hamilton, Harris County, GA 31811

Latitude 32 ° 44 ' 40 " N Longitude 84 ° 48 ' 46 " W

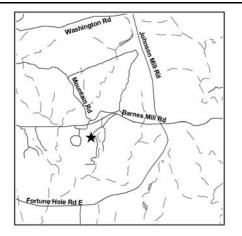
ACREAGE PARCEL NUMBER

DATE LISTED

131.6 070 003 4/24/2007

## LAST KNOWN PROPERTY OWNER:

Harris County 104 N. College Street / PO Box 365 Hamilton, GA 31811



## STATUS OF CLEANUP ACTIVITIES:

Cleanup activities are being conducted for source materials and groundwater.

CLEANUP PRIORITY: The Director has designated this site as a Class IV

### GA EPD DIRECTOR'S DETERMINATION REGARDING CORRECTIVE ACTION:

The Director has determined that this site requires corrective action.

## REGULATED SUBSTANCES RELEASED, AND THREATS TO HUMAN HEALTH AND ENVIRONMENT POSED BY THE RELEASE:

This site has a known release of Dichloromethane in groundwater at levels exceeding the reportable quantity. No human exposure via drinking water is suspected from this release. The nearest drinking water well is less than 0.5 miles from the area affected by the release.

Substance Name	GW Soil	Substance Name	GW Soil
1,1-Dichloroethane		Benzene	
Cis-1,2-Dichloroethene		Dichloromethane	<b>✓</b> □
Mercury		Methyl chloride	
p-Dichlorobenzene		Tetrachloroethene	
Trichloroethene	<b>✓</b>	Xylenes	<b>✓</b> □

SITE NAME: Randolph County Brooksville Road Ph 1 MSWL

LOCATION: Brooksville Road

Cuthbert, Randolph County, GA 389400221

Latitude 31 ° 47 ' 46 " N Longitude 84 ° 45 ' 2 " W

ACREAGE PARCEL NUMBER

DATE LISTED

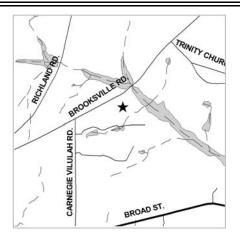
052 002 4/24/2007

#### LAST KNOWN PROPERTY OWNER:

Randolph County PO Box 221

311

Cuthbert, GA 31740-0221



## STATUS OF CLEANUP ACTIVITIES:

Cleanup activities are being conducted for source materials and groundwater.

CLEANUP PRIORITY: The Director has designated this site as a Class IV

### GA EPD DIRECTOR'S DETERMINATION REGARDING CORRECTIVE ACTION:

The Director has determined that this site requires corrective action.

## REGULATED SUBSTANCES RELEASED, AND THREATS TO HUMAN HEALTH AND ENVIRONMENT POSED BY THE RELEASE:

This site has a known release of Mercury in groundwater at levels exceeding the reportable quantity. No human exposure via drinking water is suspected from this release. The nearest drinking water well is less than 0.5 miles from the area affected by the release.

Substance Name	GW Soil	Substance Name	GW Soil
Antimony	<b>✓</b>	Arsenic	<b>✓</b>
Barium	<b>✓</b>	Benzene	
Beryllium		Cadmium	<b>✓</b>
Chlorobenzene		Cis-1,2-Dichloroethene	<b>✓</b>
Cobalt {reference only, not regulated substance}		Ethylene dibromide	
Lead	<b>✓</b>	Mercury	
Nickel		p-Dichlorobenzene	
Silver	<b>✓</b>	Zinc	<b>✓</b>

SITE NAME: Decatur County SR 309 MSWL

**LOCATION:** SR 309 (West Street and Fowlston Road)

Bainbridge, Decatur County, GA 31717

Latitude 30 ° 50 ' 13 " N Longitude 84 ° 34 ' 04 " W

ACREAGE PARCEL NUMBER

83.27

DATE LISTED

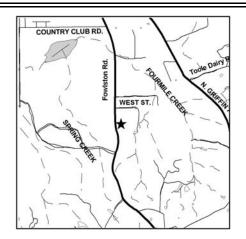
4/24/2007

LAST KNOWN PROPERTY OWNER:

Decatur County Commissioners Office 203 West Broughton Street, PO Box 726

00910 - 018 - A00

Bainbridge, GA 39818



## STATUS OF CLEANUP ACTIVITIES:

Cleanup activities are being conducted for source materials and groundwater.

CLEANUP PRIORITY: The Director has designated this site as a Class IV

### GA EPD DIRECTOR'S DETERMINATION REGARDING CORRECTIVE ACTION:

The Director has determined that this site requires corrective action.

## REGULATED SUBSTANCES RELEASED, AND THREATS TO HUMAN HEALTH AND ENVIRONMENT POSED BY THE RELEASE:

This site has a known release of Arsenic in groundwater at levels exceeding the reportable quantity. No human exposure via drinking water is suspected from this release. The nearest drinking water well is between 0.5 and 1 miles from the area affected by the release.

Substance Name	GW Soil	Substance Name	GW Soil
1,1-Dichloroethane	<b>V</b>	Arsenic	<b>✓</b> □
Barium		Benzene	<b>✓</b>
Cis-1,2-Dichloroethene		Cobalt {reference only, not regulated substance}	
Mercury			
			_

SITE NAME: Walker County Marble Top Road MSWL

LOCATION: 5120 Marble Top Road

Chickamauga, Walker County, GA 30707

Latitude 34 ° 50 ' 07 " N Longitude 85 ° 21 ' 54 " W

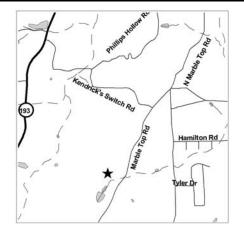
ACREAGE PARCEL NUMBER DATE LISTED

68 0271-044 4/27/2007

1 0263-007 4/24/2007

34 0263-009 4/24/2007

3 0263-008 4/24/2007



## LAST KNOWN PROPERTY OWNER:

Walker County 101 South Duke Street, Annex 2, PO Box 445 LaFayette, GA 30728-0445

#### STATUS OF CLEANUP ACTIVITIES:

Cleanup activities are being conducted for source materials and groundwater.

CLEANUP PRIORITY: The Director has designated this site as a Class IV

### GA EPD DIRECTOR'S DETERMINATION REGARDING CORRECTIVE ACTION:

The Director has determined that this site requires corrective action.

## REGULATED SUBSTANCES RELEASED, AND THREATS TO HUMAN HEALTH AND ENVIRONMENT POSED BY THE RELEASE:

This site has a known release of Arsenic in groundwater at levels exceeding the reportable quantity. No human exposure via drinking water is suspected from this release. The nearest drinking water well is between 1 and 2 miles from the area affected by the release.

Substance Name	GW Soil	Substance Name	GW Soil
1,1-Dichloroethane	<b>✓</b>	1,1-Dichloroethene	<b>✓</b>
Acetone	<b>✓</b>	Arsenic	<b>✓</b>
Barium	<b>✓</b>	Benzene	$\checkmark$
Beryllium		Chlorobenzene	$\checkmark$
Chromium	<b>✓</b>	Cis-1,2-Dichloroethene	<b>✓</b> □
Cobalt {reference only, not regulated substance}		Copper	
Lead	<b>✓</b>	Mercury	<b>✓</b> □
Nickel		Thallium	
Trichloroethene		Vanadium {reference only, not regulated substance}	
Zinc			

SITE NAME: Schley County CR 65 MSWL

**LOCATION:** 594 William Grove Road (CR 65)

Ellaville, Schley County, GA 31806

Latitude 32 ° 14 ' 53 " N Longitude 84 ° 13 ' 50 " W

ACREAGE PARCEL NUMBER

DATE LISTED

4/24/2007

LAST KNOWN PROPERTY OWNER:

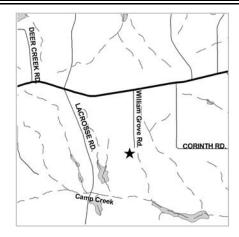
Schley County Board of Commissioners

3629-081-0002

PO Box 352

84

Ellaville, GA 31806-0352



## STATUS OF CLEANUP ACTIVITIES:

Cleanup activities are being conducted for source materials and groundwater.

CLEANUP PRIORITY: The Director has designated this site as a Class IV

### GA EPD DIRECTOR'S DETERMINATION REGARDING CORRECTIVE ACTION:

The Director has determined that this site requires corrective action.

# REGULATED SUBSTANCES RELEASED, AND THREATS TO HUMAN HEALTH AND ENVIRONMENT POSED BY THE RELEASE:

This site has a known release of Vinyl chloride in groundwater at levels exceeding the reportable quantity. No human exposure via drinking water is suspected from this release. The nearest drinking water well is between 1 and 2 miles from the area affected by the release.

GW Soil	Substance Name	GW Soil
	2,4-Dichlorophenoxyacetic acid, salts and esters	<b>✓</b>
	Benzene	
	Cis-1,2-Dichloroethene	
	Mercury	
	Vinyl chloride	
		2,4-Dichlorophenoxyacetic acid, salts and esters

SITE NAME: Paper Mill Road Undeveloped Tract Paper Mill Road and Springlake Road LOCATION:

Lawrenceville, Gwinnett County, GA 30045

Latitude  $33^{\circ}57'10"N$ Longitude 83 ° 57 ' 54 " W

PARCEL NUMBER **ACREAGE** 

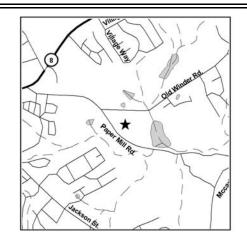
**DATE LISTED** 3/26/2007

12.96 R5180 352 R5180 002 5.13

3/26/2007

## LAST KNOWN PROPERTY OWNER:

Ansley Capital Partners LLC 675 Seminole Avenue NE Suite 301 Atlanta, GA 30307-3414 Papermill Road, LLC 3735 Harrison Road Suite 700 Loganville, GA 30052



### STATUS OF CLEANUP ACTIVITIES:

Investigations are being conducted to determine how much cleanup is necessary for source materials and groundwater.

CLEANUP PRIORITY: The Director has designated this site as a Class II

## GA EPD DIRECTOR'S DETERMINATION REGARDING CORRECTIVE ACTION:

Pending

### REGULATED SUBSTANCES RELEASED, AND THREATS TO HUMAN HEALTH AND ENVIRONMENT POSED BY THE RELEASE:

This site has a known release of Lead in groundwater at levels exceeding the reportable quantity. No human exposure via drinking water is suspected from this release. The nearest drinking water well is between 0.5 and 1 miles from the area affected by the release.

This site has a known release of Lead in soil at levels exceeding the reportable quantity. This site has unlimited access. The nearest resident individual is less than 300 feet from the area affected by the release.

Substance Name	GW Soil	Substance Name	GW Soil
2,4-Dimethylphenol		Arsenic	
Barium	<b>✓</b> ✓	Benzene	
bis(2-Ethylhexyl) phthalate	<b>~</b>	Chlorobenzene	
Chromium		Cumene	
Dibutyl phthalate		Dicamba	
Dichlorodifluoromethane		Ethylbenzene	
Lead		Mercury	
Methyl ethyl ketone		Naphthalene	
o-Cresol		PCBs	
p-Dichlorobenzene		Pentachlorophenol	
p-Nitrophenol		Tetrachloroethene	
Toluene		Trichlorofluoromethane	
Xylenes			

SITE NAME: Coastal Concrete, Inc. LOCATION: 2337 Louisville Road

Savannah, Chatham County, GA 31415

Latitude  $32^{\circ} 04' 55" N$  Longitude  $81^{\circ} 07' 40" W$ 

ACREAGE PARCEL NUMBER

4.923

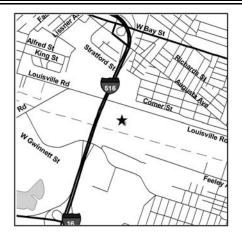
DATE LISTED

7/27/2007

LAST KNOWN PROPERTY OWNER:

2-0599-01-010

Oscar Acharandio 10800 South River Dr., NW Miami, FL 33178



## STATUS OF CLEANUP ACTIVITIES:

Investigations are being conducted to determine how much cleanup is necessary for source materials, soil, and groundwater.

CLEANUP PRIORITY: The Director has designated this site as a Class II

## GA EPD DIRECTOR'S DETERMINATION REGARDING CORRECTIVE ACTION:

Pending

## REGULATED SUBSTANCES RELEASED, AND THREATS TO HUMAN HEALTH AND ENVIRONMENT POSED BY THE RELEASE:

This site has a known release of Vinyl chloride in groundwater at levels exceeding the reportable quantity. No human exposure via drinking water is suspected from this release. The nearest drinking water well is less than 0.5 miles from the area affected by the release.

Substance Name	GW Soil	Substance Name	GW Soil
1,1-Dichloroethene	<b>V</b>	Acenaphthene	
Acenaphthylene		Acetone	
Anthracene		Benzo(a)anthracene	
Benzo(a)pyrene		Benzo(b)fluoranthene	
Benzo(ghi)perylene		Benzo(k)fluoranthene	
Chrysene		Cis-1,2-Dichloroethene	
Cumene		Dibenzo(a,h)anthracene	
Fluoranthene		Fluorene	
Indeno(1,2,3-cd)pyrene		Naphthalene	<b>V</b>
Phenanthrene		Pyrene	
trans-1,2-Dichloroethene		Trichloroethene	
Vinyl chloride			

SITE NAME: Kemira Chemicals, Inc. Marietta Facility

1654 West Oak Drive LOCATION:

Kennesaw, Cobb County, GA 30062

Latitude  $33^{\circ}59'32"N$ Longitude 84 ° 31 ' 41 " W

PARCEL NUMBER **ACREAGE** 

3.7

**DATE LISTED** 16 - 0 - 804 - 0 - 017 - 0 8/22/2007

LAST KNOWN PROPERTY OWNER:

Kemira Chemicals, Inc. 1000 Parkwood Circle, Suite 500 Atlanta, GA 30339



## STATUS OF CLEANUP ACTIVITIES:

Cleanup activities are being conducted for source materials, soil, and groundwater.

CLEANUP PRIORITY: The Director has designated this site as a Class II

### GA EPD DIRECTOR'S DETERMINATION REGARDING CORRECTIVE ACTION:

Pending

## REGULATED SUBSTANCES RELEASED, AND THREATS TO HUMAN HEALTH AND ENVIRONMENT POSED BY THE RELEASE:

This site has a known release of Lindane in groundwater at levels exceeding the reportable quantity. No human exposure via drinking water is suspected from this release. The nearest drinking water well is between 0.5 and 1 miles from the area affected by the release.

This site has a known release of Lindane in soil at levels exceeding the reportable quantity. This site has limited access. The nearest resident individual is between 301 and 1000 feet from the area affected by the release.

Substance Name	GW Soil	Substance Name	GW Soil
1,1-Dichloroethane	<b>✓</b>	2,4,5-Trichlorophenol	<b>✓</b> □
2,4-Dichlorophenol	<b>✓</b>	Acetone	
Arsenic	<b>✓</b>	Barium	
Benzene	<b>✓</b>	Bromoform	
Carbon disulfide	<b>✓</b>	Chlorobenzene	
Chloroform	<b>✓</b>	Chromium	
DDD	<b>✓</b>	delta-Benzenehexachloride	<b>✓</b>
Dibromochloromethane	<b>✓</b>	Dichloromethane	
Endosulfan (alpha)	<b>✓</b>	Ethylbenzene	
Ethylenethiourea	<b>✓</b>	Lead	
Lindane	<b>✓</b>	Methyl ethyl ketone	
Pentachlorophenol	<b>✓</b>	Selenium	
Tetrachloroethene	<b>✓</b>	Toluene	
Trichloroethene	<b>✓</b>	Vinyl chloride	<b>✓</b>
Xylenes	<b>✓</b>		

**SITE NAME:** Hock's One Hour Martinizing/Embassy Cleaners

LOCATION: 1045 Franklin Road

Marietta, Cobb County, GA 30067

Latitude  $33^{\circ}55'37"N$  Longitude  $84^{\circ}29'31"W$ 

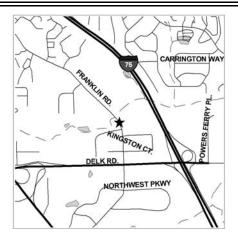
ACREAGE PARCEL NUMBER

DATE LISTED

0.3872 17072600040 7/17/2008

## LAST KNOWN PROPERTY OWNER:

The Estate of Ellis A. Maloof c/o Jacob Kerken, Co-Executor 771 Juniper Street Atlanta, GA 30336



### STATUS OF CLEANUP ACTIVITIES:

Investigations are being conducted to determine how much cleanup is necessary for source materials, soil, and groundwater.

CLEANUP PRIORITY: The Director has designated this site as a Class II

## GA EPD DIRECTOR'S DETERMINATION REGARDING CORRECTIVE ACTION:

Pending

## REGULATED SUBSTANCES RELEASED, AND THREATS TO HUMAN HEALTH AND ENVIRONMENT POSED BY THE RELEASE:

This site has a suspected release of Vinyl chloride in soil at levels exceeding the reportable quantity. This site has unlimited access. The nearest resident individual is less than 300 feet from the area affected by the release.

Substance Name	GW Soil	Substance Name	GW Soil
Cis-1,2-Dichloroethene	<b>✓</b>	Tetrachloroethene	<b>V V</b>
trans-1,2-Dichloroethene	<b>✓</b>	Trichloroethene	
Vinyl chloride	<b>✓</b>		

SITE NAME: Proctor Square Cleaners LOCATION: 3090 Buford Highway

Duluth, Gwinnett County, GA 30096

Latitude  $34^{\circ}00'03"N$ 

Longitude 84 ° 08 ' 34 " W

ACREAGE PARCEL NUMBER

8.12

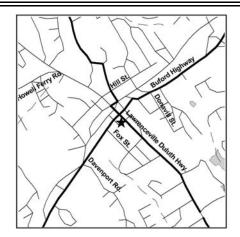
DATE LISTED

9/7/2007

LAST KNOWN PROPERTY OWNER:

Duluth Village Apartments, LLC 7100 Peachtree Dunwoody Road Atlanta, GA 30328

R6293 123



## STATUS OF CLEANUP ACTIVITIES:

Hazardous Site Response Act cleanup levels have been met for source materials and soil. Investigations are being conducted to determine how much cleanup is necessary for groundwater.

CLEANUP PRIORITY: The Director has designated this site as a Class II

## GA EPD DIRECTOR'S DETERMINATION REGARDING CORRECTIVE ACTION:

Pending

## REGULATED SUBSTANCES RELEASED, AND THREATS TO HUMAN HEALTH AND ENVIRONMENT POSED BY THE RELEASE:

This site has a known release of Tetrachloroethene in groundwater at levels exceeding the reportable quantity. No human exposure via drinking water is suspected from this release. The nearest drinking water well is between 0.5 and 1 miles from the area affected by the release.

Substance Name	GW Soil	Substance Name	GW Soil
Chloroform	<b>✓</b> □	Tetrachloroethene	<b>V V</b>

SITE NAME: Silverstein's Cleaners LOCATION: 3818 Washington Road

Martinez, Columbia County, GA 30907

Latitude  $33^{\circ}30'43"N$  Longitude  $82^{\circ}05'17"W$ 

ACREAGE PARCEL NUMBER

DATE LISTED

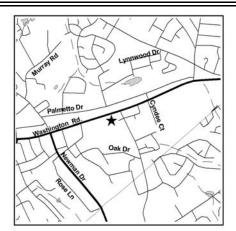
10/5/2007

#### LAST KNOWN PROPERTY OWNER:

078D046B

Edspen, LLC 2568 Central Avenue Augusta, GA 30904

0.83



EPD received notification of a release to the following property(s), and determined on the indicated date that the property should be sublisted as part of this site.

PARCEL NAMEACREAGEPARCEL NUMBERDATE LISTEDMcDonalds1,214078D12610/5/2007

#### STATUS OF CLEANUP ACTIVITIES:

Cleanup activities are being conducted for source materials, soil, and groundwater.

CLEANUP PRIORITY: The Director has designated this site as a Class II

## GA EPD DIRECTOR'S DETERMINATION REGARDING CORRECTIVE ACTION:

Pending

## REGULATED SUBSTANCES RELEASED, AND THREATS TO HUMAN HEALTH AND ENVIRONMENT POSED BY THE RELEASE:

This site has a known release of Tetrachloroethene in groundwater at levels exceeding the reportable quantity. No human exposure via drinking water is suspected from this release. The nearest drinking water well is between 0.5 and 1 miles from the area affected by the release.

Substance Name	GW Soil	Substance Name	GW Soil
Benzene	<b>V</b>	Chloroform	
Cumene	<b>✓</b> □	Cyclohexane	<b>✓</b> □
Ethylbenzene	<b>✓</b> □	Tetrachloroethene	
Toluene		Xylenes	

SITE NAME: Glennville Wood Preserving

1587 Dry Fork Road LOCATION:

Glennville, Tattnall County, GA 30427

Latitude 31 ° 56 ' 47 " N Longitude 81 ° 56 ' 51 " W

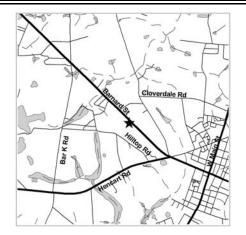
**ACREAGE** PARCEL NUMBER **DATE LISTED** 

10/19/2007



Mr. Terrell Futch 1587 Dry Fork Road Glennville, GA 30427

5.11



## STATUS OF CLEANUP ACTIVITIES:

Cleanup activities are being conducted for source materials and soil. Investigations are being conducted to determine how much cleanup is necessary for groundwater.

CLEANUP PRIORITY: The Director has designated this site as a Class II

## GA EPD DIRECTOR'S DETERMINATION REGARDING CORRECTIVE ACTION:

Pending

### REGULATED SUBSTANCES RELEASED, AND THREATS TO HUMAN HEALTH AND ENVIRONMENT POSED BY THE RELEASE:

This site has a known release of Cumene in groundwater at levels exceeding the reportable quantity. No human exposure via drinking water is suspected from this release. The nearest drinking water well is less than 0.5 miles from the area affected by the release.

This site has a suspected release of Cumene in soil at levels exceeding the reportable quantity. This site has unlimited access. The nearest resident individual is less than 300 feet from the area affected by the release.

Substance Name	GW Soil	Substance Name	GW Soil
2,4-Dichlorophenol		Acenaphthene	<b>~</b>
Anthracene		Benzene	
Benzidine		Cumene	<b>✓</b>
Ethylbenzene		Fluoranthene	
Fluorene		Naphthalene	
Pyrene		Toluene	
Xylenes			

SITE NAME: Dry Cleaning Depot LOCATION: 1073 Alpharetta Street

Roswell, Fulton County, GA 30075

Latitude 34 ° 01 ' 40 " N Longitude 84 ° 21 ' 28 " W

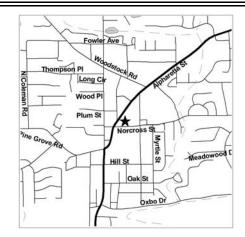
ACREAGE PARCEL NUMBER

DATE LISTED

0.3306 12-1902-0412-049-1 11/5/2007

### LAST KNOWN PROPERTY OWNER:

KIC Management, LLC 2270 Evergreen Lane Lawrenceville, GA 30043



EPD received notification of a release to the following property(s), and determined on the indicated date that the property should be sublisted as part of this site.

PARCEL NAME ACREAGE PARCEL NUMBER DATE LISTED

Frazier Street Apartments

5.17 12 200404260359

1/31/2008

STATUS OF CLEANUP ACTIVITIES:

Cleanup activities are being conducted for source materials, soil, and groundwater.

CLEANUP PRIORITY: The Director has designated this site as a Class II

## GA EPD DIRECTOR'S DETERMINATION REGARDING CORRECTIVE ACTION:

Pending

## REGULATED SUBSTANCES RELEASED, AND THREATS TO HUMAN HEALTH AND ENVIRONMENT POSED BY THE RELEASE:

This site has a known release of Tetrachloroethene in soil at levels exceeding the reportable quantity. This site has unlimited access. The nearest resident individual is less than 300 feet from the area affected by the release.

Substance Name	GW Soil	Substance Name	GW Soil
Tetrachloroethene	<b>✓ ✓</b>		

SITE NAME: W.F. Taylor Co. Inc. LOCATION: 3601 South Dixie Road

Dalton, Whitfield County, GA 30721

Latitude  $34^{\circ}41'19"N$  Longitude  $84^{\circ}59'22"W$ 

ACREAGE PARCEL NUMBER

DATE LISTED

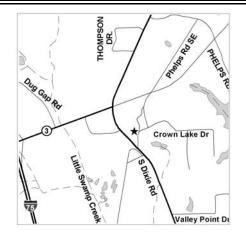
12/4/2007

LAST KNOWN PROPERTY OWNER:

13-065-04-000

W.F. Taylor Co., Inc. 800 College Drive Dalton, GA 30720

3.18



## STATUS OF CLEANUP ACTIVITIES:

Investigations are being conducted to determine how much cleanup is necessary for source materials, soil, and groundwater.

CLEANUP PRIORITY: The Director has designated this site as a Class V

## GA EPD DIRECTOR'S DETERMINATION REGARDING CORRECTIVE ACTION:

The Director has determined that this site requires corrective action.

## REGULATED SUBSTANCES RELEASED, AND THREATS TO HUMAN HEALTH AND ENVIRONMENT POSED BY THE RELEASE:

This site has a known release of Vinyl chloride in groundwater at levels exceeding the reportable quantity. No human exposure via drinking water is suspected from this release. The nearest drinking water well is between 0.5 and 1 miles from the area affected by the release.

Substance Name	GW Soil	Substance Name	GW Soil
1,1,1-Trichloroethane	<b>✓</b> □	1,1-Dichloroethane	
1,1-Dichloroethene	<b>~</b>	1,2-Dichloroethane	
Carbon tetrachloride		Chloroethane	
Cis-1,2-Dichloroethene		Tetrachloroethene	
Toluene		Trichloroethene	
Vinyl chloride	<b>V</b>		

SITE NAME: Roswell Cleaners & Coin Laundry

12-1902-0412-061-6

1013 Alpharetta Street LOCATION:

Roswell, Fulton County, GA 30075

Latitude 34 ° 01 ' 33 " N Longitude 84 ° 21 ' 32 " W

PARCEL NUMBER **ACREAGE** 

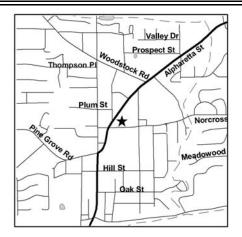
**DATE LISTED** 

12/21/2007

LAST KNOWN PROPERTY OWNER:

Richard E. Bowen 305 Alpine Drive Roswell, GA 30075

0.657



## STATUS OF CLEANUP ACTIVITIES:

Cleanup activities are being conducted for source materials, soil, and groundwater.

CLEANUP PRIORITY: The Director has designated this site as a Class V

### GA EPD DIRECTOR'S DETERMINATION REGARDING CORRECTIVE ACTION:

The Director has determined that this site requires corrective action.

## REGULATED SUBSTANCES RELEASED, AND THREATS TO HUMAN HEALTH AND ENVIRONMENT POSED BY THE RELEASE:

This site has a known release of Vinyl chloride in groundwater at levels exceeding the reportable quantity. No human exposure via drinking water is suspected from this release. The nearest drinking water well is between 2 and 3 miles from the area affected by the release.

This site has a known release of Tetrachloroethene in soil at levels exceeding the reportable quantity. This site has unlimited access. The nearest resident individual is between 301 and 1000 feet from the area affected by the release.

Substance Name	GW Soil	Substance Name	GW Soil
Acetone		Benzene	
Cis-1,2-Dichloroethene		Ethylbenzene	
Naphthalene		Tetrachloroethene	<b>✓ ✓</b>
Toluene		Trichloroethene	<b>✓ ✓</b>
Vinyl chloride		Xylenes	

## GEORGIA ENVIRONMENTAL PROTECTION DIVISION HAZARDOUS SITE INVENTORY

Site Number

10884

**SITE NAME:** JNV Investments Group (f.k.a Professional Cleaners)

LOCATION: 4800 Redan Road (a.k.a 4808 Redan Road)

Stone Mountain, Dekalb County, GA 30088

Latitude 33 ° 45 ' 44 " N Longitude 84 ° 11 ' 43 " W

ACREAGE PARCEL NUMBER

DATE LISTED

12/13/2007

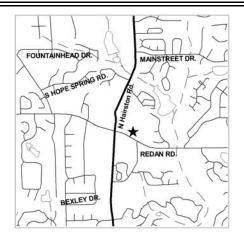
LAST KNOWN PROPERTY OWNER:

Shoppes at Redan, LLC 2910 Mountain Industrial Boulevard

15 224 03 005

Tucker, GA 30084

7.58



## STATUS OF CLEANUP ACTIVITIES:

Cleanup activities are being conducted for source materials, soil, and groundwater.

CLEANUP PRIORITY: The Director has designated this site as a Class V

### GA EPD DIRECTOR'S DETERMINATION REGARDING CORRECTIVE ACTION:

The Director has determined that this site requires corrective action.

## REGULATED SUBSTANCES RELEASED, AND THREATS TO HUMAN HEALTH AND ENVIRONMENT POSED BY THE RELEASE:

This site has a known release of Tetrachloroethene in soil at levels exceeding the reportable quantity. This site has unlimited access. The nearest resident individual is less than 300 feet from the area affected by the release.

Substance Name	GW Soil	Substance Name	GW Soil
Cis-1,2-Dichloroethene	<b>✓</b>	Tetrachloroethene	
Trichloroethene	<b>✓</b>	Vinyl chloride	

SITE NAME: Plant McManus Substation 1 Crispen Boulevard

Brunswick, Glynn County, GA 31543

Latitude 31 ° 12 ' 46 " N Longitude 81 ° 32 ' 42 " W

ACREAGE PARCEL NUMBER

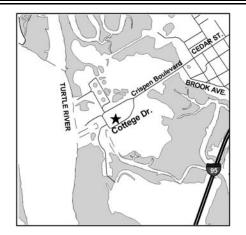
DATE LISTED

03-06321 4/21/2008

#### LAST KNOWN PROPERTY OWNER:

2.5

Georgia Power Company 241 Ralph McGill Blvd, NE Atlanta, Georgia 30308



## STATUS OF CLEANUP ACTIVITIES:

Cleanup activities are being conducted for source materials, soil, and groundwater.

CLEANUP PRIORITY: The Director has designated this site as a Class II

### GA EPD DIRECTOR'S DETERMINATION REGARDING CORRECTIVE ACTION:

Pending

## REGULATED SUBSTANCES RELEASED, AND THREATS TO HUMAN HEALTH AND ENVIRONMENT POSED BY THE RELEASE:

This site has a known release of Arsenic in groundwater at levels exceeding the reportable quantity. No human exposure via drinking water is suspected from this release. The nearest drinking water well is less than 0.5 miles from the area affected by the release.

Substance Name	GW Soil Subst	tance Name GW Soil	il
Arsenic	✓ ✓ ✓	um 🔽 🗌	

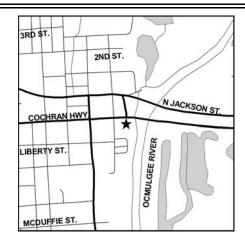
SITE NAME: Hawkinsville Cotton Mills (Former)

**LOCATION:** 100 South Houston Street

Hawkinsville, Pulaski County, GA 31036

Latitude	32 ° 16 '	55 " N	Longitude	83 ° 27 '	50 " W

ACREAGE	PARCEL NUMBER	DATE LISTED
1.25	HO 38001 0005	3/21/2008
1.04	HO 38001 0004	3/21/2008
0.71	HO 38001 0003	3/21/2008
0.79	HO 38001 0002	3/21/2008
3.35	HO 38001 0001	3/21/2008



#### LAST KNOWN PROPERTY OWNER:

Cotton Mill Lofts, LLC 406 East Fourth Street

Winston - Salem, NC 27101

City of Hawkinsville

P.O. Box 120

Hawkinsville, GA 31036

Middle Georgia Reg. Dev. Authority

175C Emery Hwy Macon, GA 31217

River Market, LLC 401 E 4th St., Suite 201 Winston Salem, NC 27101

## STATUS OF CLEANUP ACTIVITIES:

Hazardous Site Response Act cleanup levels have been met for source materials and soil through institutional and engineering controls to eliminate or reduce present and future threats to human health and the environment. Cleanup activities are being conducted for groundwater.

CLEANUP PRIORITY: The Director has designated this site as a Class V

#### GA EPD DIRECTOR'S DETERMINATION REGARDING CORRECTIVE ACTION:

The Director has determined that this site requires corrective action.

## REGULATED SUBSTANCES RELEASED, AND THREATS TO HUMAN HEALTH AND ENVIRONMENT POSED BY THE RELEASE:

This site has a known release of Arsenic in groundwater at levels exceeding the reportable quantity. No human exposure via drinking water is suspected from this release. The nearest drinking water well is between 0.5 and 1 miles from the area affected by the release.

Substance Name	GW Soil	Substance Name	GW Soil
Arsenic	<b>✓</b>	Barium	<b>✓ ✓</b>
Chloroform		Chromium	<b>✓</b> □
Cis-1,2-Dichloroethene		Selenium	
Tetrachloroethene		Toluene	<b>~</b>
Trichloroethene	<b>✓</b>		

SITE NAME: Lincoln County - CR 121/Prater landfill

LOCATION: CR 121

Lincolnton, Lincoln County, GA 30817

Latitude 33 ° 49 ' 21 " N Longitude 82 ° 27 ' 48 " W

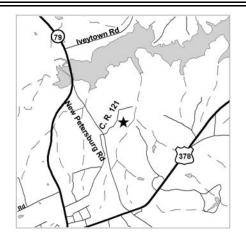
ACREAGE PARCEL NUMBER

DATE LISTED

23.88 37-067 4/18/2008

LAST KNOWN PROPERTY OWNER:

Lincoln County c/o Board of Commissioners 210 Humphrey St. - PO Box 340 Lincolnton, GA 30817



## STATUS OF CLEANUP ACTIVITIES:

Cleanup activities are being conducted for source materials and groundwater.

CLEANUP PRIORITY: The Director has designated this site as a Class IV

### GA EPD DIRECTOR'S DETERMINATION REGARDING CORRECTIVE ACTION:

The Director has determined that this site requires corrective action.

# REGULATED SUBSTANCES RELEASED, AND THREATS TO HUMAN HEALTH AND ENVIRONMENT POSED BY THE RELEASE:

This site has a known release of Benzene in groundwater at levels exceeding the reportable quantity. No human exposure via drinking water is suspected from this release. The nearest drinking water well is less than 0.5 miles from the area affected by the release.

1,1-Dichloroethane ✓ 1,2,4-Trichlorobenzene   Acetone ✓ □ Barium   Benzene ✓ □ Cis-1,2-Dichloroethene ✓   Dichloromethane ✓ □ m-Cresol	tance Name	GW Soil	Substance Name	GW Soil
Benzene ☐ Cis-1,2-Dichloroethene ☐	Dichloroethane	<b>✓</b>	1,2,4-Trichlorobenzene	<b>✓</b> □
	tone	<b>✓</b>	Barium	
Dichloromethane   ✓   m-Cresol  ✓	zene		Cis-1,2-Dichloroethene	<b>✓</b> □
	lloromethane		m-Cresol	<b>✓</b> □
p-Cresol 🗸 🗌	esol	<b>✓</b>		

SITE NAME: B&L Discount Auto

**LOCATION:** 3796 Flat Shoals Parkway

Decatur, DeKalb County, GA 30034

Latitude 33 ° 41 ' 34 " N Longitude 84 ° 15 ' 39 " W

ACREAGE PARCEL NUMBER

0.47

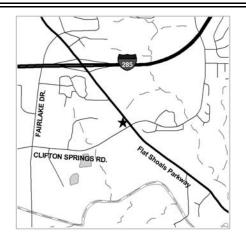
DATE LISTED

4/25/2008

#### LAST KNOWN PROPERTY OWNER:

15 089 02 005

Pedro & Carlos Ramirez 3796 Flat Shoals Pkwy Decatur, GA 30034



EPD received notification of a release to the following property(s), and determined on the indicated date that the property should be sublisted as part of this site.

PARCEL NAME	ACREAGE	PARCEL NUMBER	DATE LISTED
Parkway Plaza	0.61	15 089 02 006	4/25/2008

#### STATUS OF CLEANUP ACTIVITIES:

Cleanup activities are being conducted for source materials, soil, and groundwater.

CLEANUP PRIORITY: The Director has designated this site as a Class V

## GA EPD DIRECTOR'S DETERMINATION REGARDING CORRECTIVE ACTION:

The Director has determined that this site requires corrective action.

## REGULATED SUBSTANCES RELEASED, AND THREATS TO HUMAN HEALTH AND ENVIRONMENT POSED BY THE RELEASE:

This site has a known release of Tetrachloroethene in soil at levels exceeding the reportable quantity. This site has unlimited access. The nearest resident individual is less than 300 feet from the area affected by the release.

Substance Name	GW Soil	Substance Name	GW Soil
Benzo(a)anthracene		Benzo(a)pyrene	
Benzo(ghi)perylene		Benzo(k)fluoranthene	
Chrysene		Cis-1,2-Dichloroethene	
Ethylbenzene		Fluoranthene	
Naphthalene		Phenanthrene	
Pyrene		Tetrachloroethene	
trans-1,2-Dichloroethene		Trichloroethene	
Xylenes			

SITE NAME: 431 Vine Street - Vacant Lot

14-0082-0005-057-7

**LOCATION:** 431 Vine Street

Atlanta, Fulton County, GA 30313

Latitude 33 ° 45 ' 57 " N Longitude 84 ° 24 ' 25 " W

ACREAGE PARCEL NUMBER

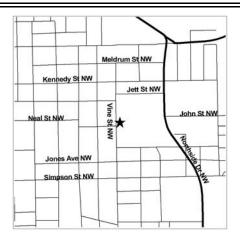
0.55

DATE LISTED

6/19/2008

LAST KNOWN PROPERTY OWNER:

Jaycee Development, Inc. 5107 Green Creek Terrace Glenn Dale, Maryland 20769



## STATUS OF CLEANUP ACTIVITIES:

Investigations are being conducted to determine how much cleanup is necessary for source materials, soil, and groundwater.

CLEANUP PRIORITY: The Director has designated this site as a Class II

## GA EPD DIRECTOR'S DETERMINATION REGARDING CORRECTIVE ACTION:

Pending

## REGULATED SUBSTANCES RELEASED, AND THREATS TO HUMAN HEALTH AND ENVIRONMENT POSED BY THE RELEASE:

This site has a known release of Lead in soil at levels exceeding the reportable quantity. This site has unlimited access. The nearest resident individual is less than 300 feet from the area affected by the release.

Substance Name	GW	Soil	Substance Name	GW S	oil
Barium		<b>✓</b>	Cumene	<b>✓</b>	
Cyclohexane	<b>✓</b>		Lead	<b>✓</b>	

**SITE NAME:** Duluth Dry Cleaner (Former)

LOCATION: 3146 Main Street

Duluth, Gwinnett County, GA 30096

Latitude 34 ° 00 ' 07 " N Longitude 84 ° 08 ' 42 " W

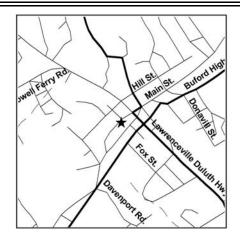
ACREAGE PARCEL NUMBER

DATE LISTED

0.29 RG6293 402 8/22/2008

LAST KNOWN PROPERTY OWNER:

City of Duluth 3167 Main St. Duluth, GA 30096



## STATUS OF CLEANUP ACTIVITIES:

Cleanup activities are being conducted for source materials, soil, and groundwater.

CLEANUP PRIORITY: The Director has designated this site as a Class V

### GA EPD DIRECTOR'S DETERMINATION REGARDING CORRECTIVE ACTION:

The Director has determined that this site requires corrective action.

## REGULATED SUBSTANCES RELEASED, AND THREATS TO HUMAN HEALTH AND ENVIRONMENT POSED BY THE RELEASE:

This site has a known release of Vinyl Chloride in groundwater at levels exceeding the reportable quantity. No human exposure via drinking water is suspected from this release. The nearest drinking water well is between 0.5 and 1 miles from the area affected by the release.

This site has a known release of Tetrachloroethene in soil at levels exceeding the reportable quantity. This site has unlimited access. The nearest resident individual is between 301 and 1000 feet from the area affected by the release.

Substance Name	GW Soil	Substance Name	GW Soil
Tetrachloroethene	<b>V</b>	Trichloroethene	<b>V</b>
Vinyl chloride	<b>✓</b>		
			<del>-</del>

SITE NAME: Best Manufacturing Company, Armuchee Div

LOCATION: 29 Yarbrough Bend Rd NE

Rome, Floyd County, GA 30165

Latitude 34°21'51"N Longitude 85°10'09"W

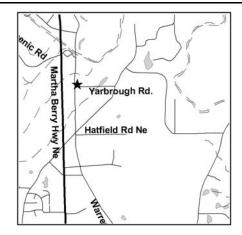
ACREAGE PARCEL NUMBER

8/26/2008 8/26/2008

59.4 J09Z015 14.62 J10X001

## LAST KNOWN PROPERTY OWNER:

E. H. Toole 4249 Old Dalton Rd NE Rome, GA 30165



### STATUS OF CLEANUP ACTIVITIES:

Hazardous Site Response Act cleanup levels have been met for source materials and soil. Cleanup activities are being conducted for groundwater.

CLEANUP PRIORITY: The Director has designated this site as a Class V

## GA EPD DIRECTOR'S DETERMINATION REGARDING CORRECTIVE ACTION:

The Director has determined that this site requires corrective action.

## REGULATED SUBSTANCES RELEASED, AND THREATS TO HUMAN HEALTH AND ENVIRONMENT POSED BY THE RELEASE:

This site has a known release of Vinyl Chloride in groundwater at levels exceeding the reportable quantity. No human exposure via drinking water is suspected from this release. The nearest drinking water well is between 0.5 and 1 miles from the area affected by the release.

Substance Name	GW Soil	Substance Name	GW Soil
1,1-Dichloroethane	<b>✓</b>	1,1-Dichloroethene	
Benzene	<b>✓</b>	Chloroethane	
Cumene	<b>✓</b>	Ethylbenzene	<b>✓</b> □
Methyl ethyl ketone	<b>✓</b>	N-Nitrosodiphenylamine	
Tetrachloroethene	<b>✓</b>	Toluene	<b>✓</b> □
trans-1,2-Dichloroethene		Trichloroethene	
Vinyl chloride	<b>✓</b>	Xylenes	<b>✓</b>

SITE NAME: Bright Hour Trust Property 340 Armour Drive NE

Atlanta, Fulton County, GA 30324

Latitude  $33^{\circ}48'47"N$  Longitude  $84^{\circ}22'35"W$ 

ACREAGE PARCEL NUMBER

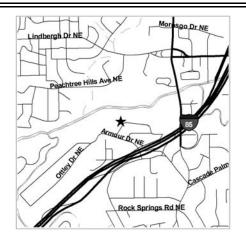
DATE LISTED

5.99 17-0058-LL-070-9 (Tax District 05T)

9/29/2008

#### LAST KNOWN PROPERTY OWNER:

Bright Hour Trust
P. O. Box 1569
Brentwood, TN 37024



## STATUS OF CLEANUP ACTIVITIES:

Investigations are being conducted to determine how much cleanup is necessary for source materials, soil, and groundwater.

CLEANUP PRIORITY: The Director has designated this site as a Class V

## GA EPD DIRECTOR'S DETERMINATION REGARDING CORRECTIVE ACTION:

The Director has determined that this site requires corrective action.

## REGULATED SUBSTANCES RELEASED, AND THREATS TO HUMAN HEALTH AND ENVIRONMENT POSED BY THE RELEASE:

This site has a known release of Lead in soil at levels exceeding the reportable quantity. This site has limited access. The nearest resident individual is less than 300 feet from the area affected by the release.

Substance Name	GW	Soil	Substance Name	GW Soil
1,1-Dichloroethane	<b>✓</b>		1,1-Dichloroethene	
1,2-Dichlorobenzene	✓		Acenaphthene	<b>✓ ✓</b>
Arsenic	✓	<b>✓</b>	Barium	
Benzene	✓		Cadmium	
Carbon disulfide		<b>✓</b>	Chloroform	
Chromium	✓		Cis-1,2-Dichloroethene	
Copper	✓		Cumene	
Ethylbenzene	<b>✓</b>	<b>✓</b>	Fluorene	
Lead	✓	<b>✓</b>	Mercury	
m-Xylene	✓	<b>✓</b>	Naphthalene	
o-Xylene		<b>✓</b>	Phenanthrene	
Pyrene		<b>✓</b>	Silver	
Tetrachloroethene	✓		Trichloroethene	
Xylenes	✓	<b>✓</b>	Zinc	

SITE NAME: City of Waycross Blackwell Road Landfill

LOCATION: 1501 Blackwell Road

Waycross, Ware County, GA 31501

Latitude 31 ° 11 ' 42 " N Longitude 82 ° 20 ' 53 " W

ACREAGE PARCEL NUMBER

28.4

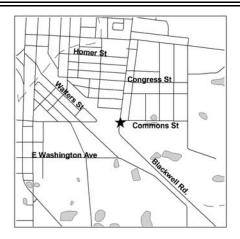
DATE LISTED

12/31/2008

#### LAST KNOWN PROPERTY OWNER:

City of Waycross 417 Pendleton Street, P O Drawer 99 Waycross, Georgia 31502

WA 194A 009



## STATUS OF CLEANUP ACTIVITIES:

Cleanup activities are being conducted for source materials and groundwater.

CLEANUP PRIORITY: The Director has designated this site as a Class IV

#### GA EPD DIRECTOR'S DETERMINATION REGARDING CORRECTIVE ACTION:

The Director has determined that this site requires corrective action.

# REGULATED SUBSTANCES RELEASED, AND THREATS TO HUMAN HEALTH AND ENVIRONMENT POSED BY THE RELEASE:

This site has a known release of Arsenic in groundwater at levels exceeding the reportable quantity. No human exposure via drinking water is suspected from this release. The nearest drinking water well is between 1 and 2 miles from the area affected by the release.

Substance Name	GW Soil	Substance Name	GW Soil
Arsenic		Barium	<b>~</b>
Chlorobenzene		Dichlorodifluoromethane	
Zinc	<b>~</b>		

SITE NAME: Rita's Dry Cleaners LOCATION: 1382 Dresden Drive, NE

Atlanta, DeKalb County, GA 30319

Latitude 33 ° 51 ' 39 " N Longitude 84 ° 19 ' 58 " W

ACREAGE PARCEL NUMBER

DATE LISTED

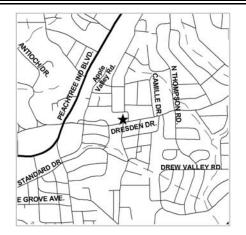
1/20/2009

#### LAST KNOWN PROPERTY OWNER:

18 238 01 018

Sangkil Bai 4749 Coppedge Trail Duluth, Georgia 30096

0.25



## STATUS OF CLEANUP ACTIVITIES:

Investigations are being conducted to determine how much cleanup is necessary for source materials, soil, and groundwater.

CLEANUP PRIORITY: The Director has designated this site as a Class II

## GA EPD DIRECTOR'S DETERMINATION REGARDING CORRECTIVE ACTION:

Pending

# REGULATED SUBSTANCES RELEASED, AND THREATS TO HUMAN HEALTH AND ENVIRONMENT POSED BY THE RELEASE:

This site has a known release of Tetrachloroethene in soil at levels exceeding the reportable quantity. This site has unlimited access. The nearest resident individual is less than 300 feet from the area affected by the release.

Substance Name	GW Soil Substance Name	GW Soil
Tetrachloroethene	<b>✓ ✓</b>	

SITE NAME: 90 - 94 Forsyth Street and 85 Luckie Street LOCATION: 90 - 94 Forsyth Street and 85 Luckie Street

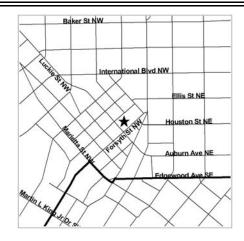
Atlanta, Fulton County, GA 30303

Latitude 33 ° 45 ' 25 " N Longitude 84 ° 23 ' 20 " W

ACREAGE PARCEL NUMBER 0.3099 14-0078-0012-057-4 **DATE LISTED** 2/11/2009

#### LAST KNOWN PROPERTY OWNER:

Toyoko Inn Atlanta, LLC 203 N. LaSalle Street, Suite 2500 Chicago, IL 60601



## STATUS OF CLEANUP ACTIVITIES:

Cleanup activities are being conducted for source materials, soil, and groundwater.

CLEANUP PRIORITY: The Director has designated this site as a Class V

### GA EPD DIRECTOR'S DETERMINATION REGARDING CORRECTIVE ACTION:

The Director has determined that this site requires corrective action.

# REGULATED SUBSTANCES RELEASED, AND THREATS TO HUMAN HEALTH AND ENVIRONMENT POSED BY THE RELEASE:

This site has a known release of Benzo(b)fluoranthene in soil at levels exceeding the reportable quantity. This site has unlimited access. The nearest resident individual is less than 300 feet from the area affected by the release.

Substance Name	GW Soil	Substance Name	GW Soil
2,6-Dinitrotoluene		Benzo(a)anthracene	
Benzo(a)pyrene		Benzo(b)fluoranthene	
Benzo(k)fluoranthene		Carbon disulfide	
Chrysene		Indeno(1,2,3-cd)pyrene	

SITE NAME: **Spears Mattress Company** 

103 East 12th Street LOCATION:

Rome, Floyd County, GA 30161

Latitude 34 o 14 ' 19 " N Longitude 85 ° 10 ' 25 " W

**ACREAGE** PARCEL NUMBER **DATE LISTED** 

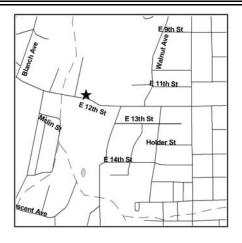
8/18/2009

J14L 069 LAST KNOWN PROPERTY OWNER:

> Wilson Burgess P. O. Box 309

3.61

Rome, Georgia 30162



## STATUS OF CLEANUP ACTIVITIES:

EPD has not yet directed the responsible parties to begin investigation or cleanup under the Hazardous Site Response Act for source materials, soil, and groundwater.

CLEANUP PRIORITY: The Director has designated this site as a Class II

## GA EPD DIRECTOR'S DETERMINATION REGARDING CORRECTIVE ACTION:

Pending

### REGULATED SUBSTANCES RELEASED, AND THREATS TO HUMAN HEALTH AND ENVIRONMENT POSED BY THE RELEASE:

This site has a known release of Lead in groundwater at levels exceeding the reportable quantity. No human exposure via drinking water is suspected from this release. The nearest drinking water well is between 1 and 2 miles from the area affected by the release.

This site has a known release of Lead in soil at levels exceeding the reportable quantity. This site has unlimited access. The nearest resident individual is less than 300 feet from the area affected by the release.

Substance Name	GW Soil	Substance Name	GW Soil
Acetone		Anthracene	
Arsenic	<b>✓ ✓</b>	Barium	
Benzo(a)anthracene		Benzo(a)pyrene	
Benzo(b)fluoranthene		Benzo(ghi)perylene	
Benzo(k)fluoranthene		Cadmium	
Chromium	<b>✓</b>	Chrysene	
Cyclohexane		Fluoranthene	
Indeno(1,2,3-cd)pyrene		Lead	
Mercury	<b>✓</b>	Phenanthrene	
Pyrene		Toluene	

SITE NAME: Roper Pump Company LOCATION: 3475 Old Maysville Road

Commerce, Jackson County, GA 30529

Latitude 34 ° 12 ' 53 " N Longitude 83 ° 28 ' 57 " W

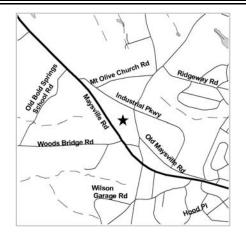
ACREAGE PARCEL NUMBER

DATE LISTED

9.35 034 032 11/23/2009

#### LAST KNOWN PROPERTY OWNER:

Roper Pump Company P.O. Box 269 Commerce, GA 30529



## STATUS OF CLEANUP ACTIVITIES:

Cleanup activities are being conducted for source materials, soil, and groundwater.

CLEANUP PRIORITY: The Director has designated this site as a Class V

### GA EPD DIRECTOR'S DETERMINATION REGARDING CORRECTIVE ACTION:

The Director has determined that this site requires corrective action.

# REGULATED SUBSTANCES RELEASED, AND THREATS TO HUMAN HEALTH AND ENVIRONMENT POSED BY THE RELEASE:

This site has a known release of 1,1,2-trichloroethane in groundwater at levels exceeding the reportable quantity. No human exposure via drinking water is suspected from this release. The nearest drinking water well is less than 0.5 miles from the area affected by the release.

This site has a known release of 1,1,2-trichloroethane in soil at levels exceeding the reportable quantity. This site has unlimited access. The nearest resident individual is less than 300 feet from the area affected by the release.

Substance Name	GW	Soil	Substance Name	GW Soil
1,1,2,2-Tetrachloroethane	<b>✓</b>	<b>✓</b>	1,1,2-Trichloroethane	<b>V V</b>
1,1-Dichloroethene	✓		Arsenic	
Barium		<b>✓</b>	Benzene	
Chloroform	✓		Chromium	
Cis-1,2-Dichloroethene	✓	<b>✓</b>	Lead	
Mercury		<b>✓</b>	Methyl ethyl ketone	<b>✓</b> □
Tetrachloroethene	✓	<b>✓</b>	trans-1,2-Dichloroethene	
Trichloroethene	✓	<b>✓</b>		

**SITE NAME:** Rose City Cleaners (Former)

LOCATION: 301 N. Broad Street

Thomasville, Thomas County, GA 31792

Latitude 30 ° 50 ' 20 " N Longitude 83 ° 58 ' 58 " W

ACREAGE PARCEL NUMBER

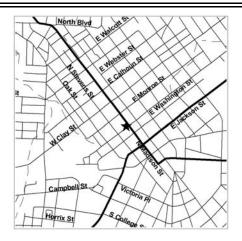
1

DATE LISTED

005 006 004 11/10/2009

#### LAST KNOWN PROPERTY OWNER:

Thomasville National Bank 301 N. Broad Street Thomasville, Georgia 31792



EPD received notification of a release to the following property(s), and determined on the indicated date that the property should be sublisted as part of this site.

PARCEL NAME ACREAGE PARCEL NUMBER DATE LISTED

Thomas County Court House (Proposed)

3.97 005 005 015

11/9/2009

STATUS OF CLEANUP ACTIVITIES:

Cleanup activities are being conducted for source materials, soil, and groundwater.

CLEANUP PRIORITY: The Director has designated this site as a Class II

## GA EPD DIRECTOR'S DETERMINATION REGARDING CORRECTIVE ACTION:

Pending

# REGULATED SUBSTANCES RELEASED, AND THREATS TO HUMAN HEALTH AND ENVIRONMENT POSED BY THE RELEASE:

This site has a known release of Tetrachloroethene in groundwater at levels exceeding the reportable quantity. No human exposure via drinking water is suspected from this release. The nearest drinking water well is less than 0.5 miles from the area affected by the release.

Substance Name	GW Soil	Substance Name	GW Soil
Benzene	<b>✓</b> □	Cis-1,2-Dichloroethene	<b>V</b>
Cyclohexane	<b>✓</b> ✓	Ethylbenzene	<b>✓</b> □
Tetrachloroethene		Toluene	
Trichloroethene		Xylenes	

**SITE NAME:** Hunter Army Airfield/TCE Plume

LOCATION: 685 Horace Emmet Wilson Boulevard, Building 1201

Savannah, Chatham County, GA 31314

Latitude 32 ° 00 ' 52 " N Longitude 81 ° 08 ' 39 " W

ACREAGE PARCEL NUMBER

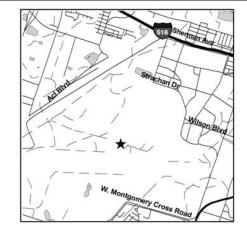
DATE LISTED

70 2 - 01655 - 001 - 01 - 001

11/20/2009

#### LAST KNOWN PROPERTY OWNER:

U. S. Army - 3 D Infantry Division & Ft. Stewart 1550 Cochran Drive, Bldg. #1137 Ft. Stewart, GA 31314



## STATUS OF CLEANUP ACTIVITIES:

Cleanup activities are being conducted for source materials, soil, and groundwater.

CLEANUP PRIORITY: The Director has designated this site as a Class II

### GA EPD DIRECTOR'S DETERMINATION REGARDING CORRECTIVE ACTION:

Pending

# REGULATED SUBSTANCES RELEASED, AND THREATS TO HUMAN HEALTH AND ENVIRONMENT POSED BY THE RELEASE:

This site has a known release of vinyl chloride in groundwater at levels exceeding the reportable quantity. No human exposure via drinking water is suspected from this release. The nearest drinking water well is between 1 and 2 miles from the area affected by the release.

Substance Name	GW Soil	Substance Name	GW Soil
1,1,2,2-Tetrachloroethane	<b>✓</b>	1,1-Dichloroethane	
1,1-Dichloroethene	<b>✓</b> □	1,2-Dichloroethane	
Acetone	<b>✓</b>	Benzoic acid	
Carbon disulfide	<b>✓</b>	Chloroform	
Cis-1,2-Dichloroethene	<b>~</b>	Dichloromethane	
Methyl ethyl ketone	<b>✓</b>	Methyl isobutyl ketone	
Trichloroethene	<b>✓</b> ✓	Vinyl chloride	

SITE NAME: Carriage Cleaners (Former)
LOCATION: 3609 and 3617 Roswell Road

Atlanta, Fulton County, GA 30305

Latitude 33 ° 51 ' 13 " N Longitude 84 ° 22 ' 56 " W

ACREAGE PARCEL NUMBER

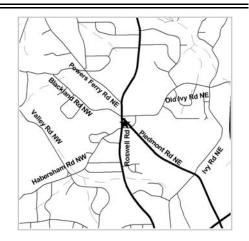
DATE LISTED

0.527 17-0097-0001-071-8

4/5/2010

#### LAST KNOWN PROPERTY OWNER:

The Estate of Adele Smith Jennings c/o Mr. Charles A. Smith, Executor 270 Old College Way, Atlanta, Georgia 30328



## STATUS OF CLEANUP ACTIVITIES:

EPD has not yet directed the responsible parties to begin investigation or cleanup under the Hazardous Site Response Act for source materials, soil, and groundwater.

CLEANUP PRIORITY: The Director has designated this site as a Class II

## GA EPD DIRECTOR'S DETERMINATION REGARDING CORRECTIVE ACTION:

Pending

# REGULATED SUBSTANCES RELEASED, AND THREATS TO HUMAN HEALTH AND ENVIRONMENT POSED BY THE RELEASE:

This site has a known release of tetrachloroethene in soil at levels exceeding the reportable quantity. This site has unlimited access. The nearest resident individual is less than 300 feet from the area affected by the release.

Substance Name	GW Soil	Substance Name	GW Soil
Cis-1,2-Dichloroethene	<b>✓</b> □	Tetrachloroethene	<b>✓ ✓</b>
trans-1,2-Dichloroethene		Trichloroethene	
Vinyl chloride	<b>~</b>		

SITE NAME: CSXT Property on Feeley Avenue

**LOCATION:** Feeley Avenue between Magazine St. & Stiles Ave.

Savannah, Chatham County, GA 31415

Latitude 32 ° 04 ' 30 " N Longitude 81 ° 06 ' 50 " W

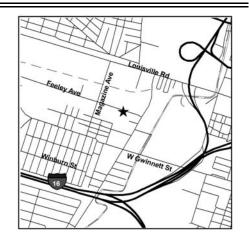
ACREAGE PARCEL NUMBER DATE LISTED

 2.19
 2-0047-13-001
 3/25/2010

 2.35
 2-0047-14-001
 3/25/2010



CSX Transportation, Inc. 301 W. Bay Street, Suite 800 Jacksonville, Florida 32202 Magazine Avenue Realty LLC 530 Magazine Avenue Savannah, Georgia 31415



## STATUS OF CLEANUP ACTIVITIES:

EPD has not yet directed the responsible parties to begin investigation or cleanup under the Hazardous Site Response Act for source materials, soil, and groundwater.

CLEANUP PRIORITY: The Director has designated this site as a Class II

GA EPD DIRECTOR'S DETERMINATION REGARDING CORRECTIVE ACTION:

Pending

# REGULATED SUBSTANCES RELEASED, AND THREATS TO HUMAN HEALTH AND ENVIRONMENT POSED BY THE RELEASE:

This site has a known release of Arsenic in groundwater at levels exceeding the reportable quantity. No human exposure via drinking water is suspected from this release. The nearest drinking water well is less than 0.5 miles from the area affected by the release.

This site has a known release of Arsenic in soil at levels exceeding the reportable quantity. This site has unlimited access. The nearest resident individual is less than 300 feet from the area affected by the release.

Substance Name	GW Soil	Substance Name	GW Soil
Arsenic	<b>V</b>		

SITE NAME: New Plaza Cleaners LOCATION: 1829 Myrtle Drive SW

Atlanta, Fulton County, GA 30311

Latitude 33 ° 42 ' 18 " N Longitude 84 ° 27 ' 19 " W

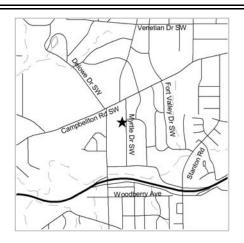
ACREAGE PARCEL NUMBER

11.15 14 0168 LL 1545

**DATE LISTED** 4/27/2010

#### LAST KNOWN PROPERTY OWNER:

CPSC, LLC 1048 Northside Drive NW, Suite 130 Atlanta, Georgia 30318



EPD received notification of a release to the following property(s), and determined on the indicated date that the property should be sublisted as part of this site.

PARCEL NAME	ACREAGE	PARCEL NUMBER	DATE LISTED
Shamrock Garden Apartments	3.01	14 0167 LL 0647	4/27/2010

#### STATUS OF CLEANUP ACTIVITIES:

Investigations are being conducted to determine how much cleanup is necessary for source materials, soil, and groundwater.

CLEANUP PRIORITY: The Director has designated this site as a Class II

## GA EPD DIRECTOR'S DETERMINATION REGARDING CORRECTIVE ACTION:

Pending

# REGULATED SUBSTANCES RELEASED, AND THREATS TO HUMAN HEALTH AND ENVIRONMENT POSED BY THE RELEASE:

This site has a known release of Tetrachloroethene in soil at levels exceeding the reportable quantity. This site has unlimited access. The nearest resident individual is less than 300 feet from the area affected by the release.

Substance Name	GW Soil	Substance Name	GW Soil
Cis-1,2-Dichloroethene	<b>V</b>	Tetrachloroethene	<b>V V</b>
trans-1,2-Dichloroethene	<b>✓</b>	Trichloroethene	<b>✓ ✓</b>

SITE NAME: Cotton Court Property (Lot 28)

**LOCATION:** Lot 28, Airport Road and Indigo Drive

Brunswick, Glynn County, GA 31525

Latitude 31 ° 15 ' 21 " N Longitude 81 ° 27 ' 10 " W

ACREAGE PARCEL NUMBER

DATE LISTED

5/12/2010

### LAST KNOWN PROPERTY OWNER:

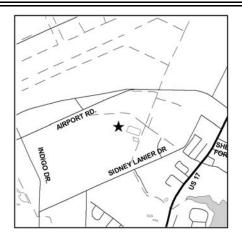
03-23408

Brunswick and Glynn County Development Authority

4 Glynn Avenue

11.499

Brunswick, Georgia 31520



### STATUS OF CLEANUP ACTIVITIES:

Cleanup activities are being conducted for source materials, soil, and groundwater.

CLEANUP PRIORITY: The Director has designated this site as a Class II

## GA EPD DIRECTOR'S DETERMINATION REGARDING CORRECTIVE ACTION:

Pending

# REGULATED SUBSTANCES RELEASED, AND THREATS TO HUMAN HEALTH AND ENVIRONMENT POSED BY THE RELEASE:

This site has a known release of Benzene in groundwater at levels exceeding the reportable quantity. No human exposure via drinking water is suspected from this release. The nearest drinking water well is less than 0.5 miles from the area affected by the release.

Substance Name	GW	Soil	Substance Name	GW Soil
Benzene	<b>✓</b>	✓	Chlorobenzene	
Cis-1,2-Dichloroethene	<b>✓</b>		p-Dichlorobenzene	
				_

SITE NAME: 110 North Main Street 110 North Main Street

Moultrie, Colquitt County, GA 31768

Latitude 31 ° 10 ' 53 " N Longitude 83 ° 47 ' 19 " W

ACREAGE PARCEL NUMBER

DATE LISTED

0.15 M024-144

7/16/2010

#### LAST KNOWN PROPERTY OWNER:

Tallokas Development, LLC c/o Joseph Fitzpatrick 203 Tallokas Road Moultrie, GA 31768



### STATUS OF CLEANUP ACTIVITIES:

Investigations are being conducted to determine how much cleanup is necessary for source materials, soil, and groundwater.

CLEANUP PRIORITY: The Director has designated this site as a Class II

## GA EPD DIRECTOR'S DETERMINATION REGARDING CORRECTIVE ACTION:

Pending

# REGULATED SUBSTANCES RELEASED, AND THREATS TO HUMAN HEALTH AND ENVIRONMENT POSED BY THE RELEASE:

This site has a known release of Tetrachloroethene in groundwater at levels exceeding the reportable quantity. No human exposure via drinking water is suspected from this release. The nearest drinking water well is less than 0.5 miles from the area affected by the release.

Substance Name	GW Soil	Substance Name	GW Soil
1,2-Dichloroethane	<b>✓</b> □	Cis-1,2-Dichloroethene	
Tetrachloroethene	<b>✓ ✓</b>	trans-1,2-Dichloroethene	
Trichloroethene	<b>✓</b>		

SITE NAME: DOT Sales and Supplies, Inc. LOCATION: 880 and 884 Blacklawn Road

Convers, Rockdale County, GA 30094

Latitude 33 ° 40 ' 02 " N Longitude 84 ° 02 ' 22 " W

ACREAGE PARCEL NUMBER

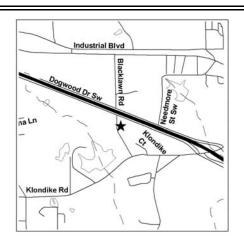
**DATE LISTED** 9/3/2010

9/3/2010

1.04 043002013 0.91 043002013A

LAST KNOWN PROPERTY OWNER:

Charles E. Henson P. O. Box 81370 Conyers, GA 39913



EPD received notification of a release to the following property(s), and determined on the indicated date that the property should be sublisted as part of this site.

PARCEL NAME	ACREAGE	PARCEL NUMBER	DATE LISTED
935 Blacklawn	1.56	0430030003	9/3/2010

#### STATUS OF CLEANUP ACTIVITIES:

Investigations are being conducted to determine how much cleanup is necessary for source materials, soil, and groundwater.

CLEANUP PRIORITY: The Director has designated this site as a Class I

## GA EPD DIRECTOR'S DETERMINATION REGARDING CORRECTIVE ACTION:

The Director has determined that this site requires corrective action.

# REGULATED SUBSTANCES RELEASED, AND THREATS TO HUMAN HEALTH AND ENVIRONMENT POSED BY THE RELEASE:

This site has a known release of Tetrachloroethene in groundwater at levels exceeding the reportable quantity. This release has resulted in known human exposure greater than or equal to the MCL for Tetrachloroethene.

Substance Name	GW Soil	Substance Name	GW Soil
Acetone		Chloroform	<b>✓</b> □
Cis-1,2-Dichloroethene	<b>✓</b>	Tetrachloroethene	<b>V V</b>
Toluene	<b>✓</b>	Trichloroethene	
Vinyl chloride	<b>✓</b>		

SITE NAME: Grantville Mill 41 Industrial Way LOCATION:

Grantville, Coweta County, GA 30220

Latitude 33 o 14 ' 15 " N Longitude 84 ° 49 ' 54 " W

PARCEL NUMBER **ACREAGE** 

**DATE LISTED** 8/31/2010 8/31/2010

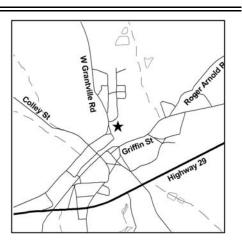
G05 0008 008 13.48 G05 0008 008A 15.69

## LAST KNOWN PROPERTY OWNER:

Capital City Bank 1301 Metropolitan Blvd. Tallahassee, FL 32308 Breakaway Atlanta Partners, LLC

17 Executive Park Dr., Suite 480

Atlanta, GA 30329



## STATUS OF CLEANUP ACTIVITIES:

Cleanup activities are being conducted for source materials, soil, and groundwater.

CLEANUP PRIORITY: The Director has designated this site as a Class V

### GA EPD DIRECTOR'S DETERMINATION REGARDING CORRECTIVE ACTION:

The Director has determined that this site requires corrective action.

## REGULATED SUBSTANCES RELEASED, AND THREATS TO HUMAN HEALTH AND ENVIRONMENT POSED BY THE RELEASE:

This site has a known release of Tetrachloroethene in groundwater at levels exceeding the reportable quantity. No human exposure via drinking water is suspected from this release. The nearest drinking water well is between 0.5 and 1 miles from the area affected by the release.

Substance Name	GW Soil	Substance Name	GW Soil
Tetrachloroethene			

SITE NAME: **Avalon Plant** 

40.32

7786 Highway 17 South LOCATION:

Toccoa, Stephens County, GA 30577

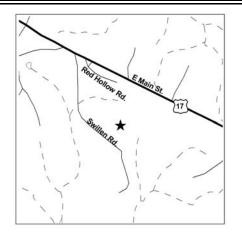
Latitude  $34^{\circ}30'25"N$ Longitude 83 ° 13 ' 08 " W

**ACREAGE** PARCEL NUMBER **DATE LISTED** 

9/24/2010

# 061 026 LAST KNOWN PROPERTY OWNER:

Sage Automotive Interiors 601 Brooks Street Abbeville, SC 29620



## STATUS OF CLEANUP ACTIVITIES:

Investigations are being conducted to determine how much cleanup is necessary for source materials, soil, and groundwater.

CLEANUP PRIORITY: The Director has designated this site as a Class II

## GA EPD DIRECTOR'S DETERMINATION REGARDING CORRECTIVE ACTION:

Pending

### REGULATED SUBSTANCES RELEASED, AND THREATS TO HUMAN HEALTH AND ENVIRONMENT POSED BY THE RELEASE:

This site has a known release of Lead in groundwater at levels exceeding the reportable quantity. No human exposure via drinking water is suspected from this release. The nearest drinking water well is less than 0.5 miles from the area affected by the release.

This site has a suspected release of Lead in soil at levels exceeding the reportable quantity. This site has unlimited access. The nearest resident individual is between 301 and 1000 feet from the area affected by the release.

Substance Name	GW Soil	Substance Name	GW Soil
1,1,1-Trichloroethane		1,1-Dichloroethene	<b>✓</b> □
Acetone		Antimony	
Arsenic		Beryllium	
bis(2-Ethylhexyl) phthalate		Cadmium	
Carbon disulfide		Chromium	
Copper	<b>✓</b>	Lead	
Nickel	<b>✓</b>	N-Nitrosodiphenylamine	
Silver		Tetrachloroethene	
Trichloroethene		Zinc	

SITE NAME: McTeer Food and Fuel LOCATION: 1237 Fort Gordon Highway

Augusta, Richmond County, GA 30901

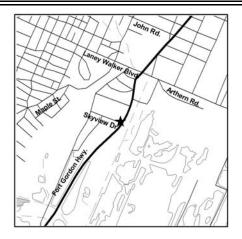
Latitude  $33^{\circ} 27' 21"N$  Longitude  $81^{\circ} 58' 08"W$ 

ACREAGE PARCEL NUMBER

1.96 060-0-004-00-0 3/11/2011

### LAST KNOWN PROPERTY OWNER:

McTeer Property Holdings, LLC 353 South Highway 25 Millen, GA 30442



## STATUS OF CLEANUP ACTIVITIES:

Cleanup activities are being conducted for source materials and soil. EPD has not yet directed the responsible parties to begin investigation or cleanup under the Hazardous Site Response Act for groundwater.

**DATE LISTED** 

CLEANUP PRIORITY: The Director has designated this site as a Class II

## GA EPD DIRECTOR'S DETERMINATION REGARDING CORRECTIVE ACTION:

Pending

# REGULATED SUBSTANCES RELEASED, AND THREATS TO HUMAN HEALTH AND ENVIRONMENT POSED BY THE RELEASE:

This site has a known release of Lead in soil at levels exceeding the reportable quantity. This site has unlimited access. The nearest resident individual is between 301 and 1000 feet from the area affected by the release.

Substance Name	GW Soil Substance Name	GW Soil
Lead		

SITE NAME: Chart Inc.

**LOCATION:** Airport Industrial Drive

Ball Ground, Cherokee County, GA 30107

Latitude  $34^{\circ} 17' 49"N$  Longitude  $84^{\circ} 25' 21"W$ 

 ACREAGE
 PARCEL NUMBER
 DATE LISTED

 5
 14N26 040
 10/31/2011

 4.32
 14N26 042
 10/31/2011

 7.2
 14N26 041
 10/31/2011

 16.5
 14N27 111
 10/31/2011



#### LAST KNOWN PROPERTY OWNER:

Chart Inc.

One Infinity Corporate Center Drive, Suite 300

Garfield Heights, OH 44125

#### STATUS OF CLEANUP ACTIVITIES:

Investigations are being conducted to determine how much cleanup is necessary for source materials, soil, and groundwater.

CLEANUP PRIORITY: The Director has designated this site as a Class II

#### GA EPD DIRECTOR'S DETERMINATION REGARDING CORRECTIVE ACTION:

Pending

# REGULATED SUBSTANCES RELEASED, AND THREATS TO HUMAN HEALTH AND ENVIRONMENT POSED BY THE RELEASE:

This site has a known release of 1,1-Dichloroethene in groundwater at levels exceeding the reportable quantity. No human exposure via drinking water is suspected from this release. The nearest drinking water well is between 0.5 and 1 miles from the area affected by the release.

Substance Name	GW Soil	Substance Name	GW Soil
1,1,1-Trichloroethane		1,1-Dichloroethane	<b>✓</b> □
1,1-Dichloroethene	<b>~</b>		

SITE NAME: 2217 West Bay Street LOCATION: 2217 West Bay Street

Savannah, Chatham County, GA 31405

Latitude 32 ° 05 ' 24 " N Longitude 81 ° 07 ' 30 " W

ACREAGE PARCEL NUMBER

DATE LISTED

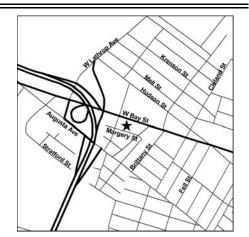
9/16/2011

#### LAST KNOWN PROPERTY OWNER:

2-0026-10-003

Marjory Stephens 5516 Camelot Drive Savannah, GA 31403

0.32



## STATUS OF CLEANUP ACTIVITIES:

EPD has not yet directed the responsible parties to begin investigation or cleanup under the Hazardous Site Response Act for source materials, soil, and groundwater.

CLEANUP PRIORITY: The Director has designated this site as a Class I

## GA EPD DIRECTOR'S DETERMINATION REGARDING CORRECTIVE ACTION:

The Director has determined that this site requires corrective action.

# REGULATED SUBSTANCES RELEASED, AND THREATS TO HUMAN HEALTH AND ENVIRONMENT POSED BY THE RELEASE:

This site has a known release of tetrachloroethene in groundwater at levels exceeding the reportable quantity. No human exposure via drinking water is suspected from this release. The nearest drinking water well is less than 0.5 miles from the area affected by the release.

Substance Name	GW Soil	Substance Name	GW Soil
Arsenic	<b>✓</b> ✓	Barium	
Chromium	<b>✓</b>	Cis-1,2-Dichloroethene	
Fluorene		Lead	
Naphthalene		Phenanthrene	
Tetrachloroethene	<b>~</b>	trans-1,2-Dichloroethene	
Trichloroethene	<b>✓</b>		

**SITE NAME:** George's Cleaners (Former)

**LOCATION:** 3956 Buford Highway

Atlanta, Dekalb County, GA 30345

Latitude 33 ° 51 ' 42 " N Longitude 84 ° 18 ' 39 " W

ACREAGE PARCEL NUMBER

0.14

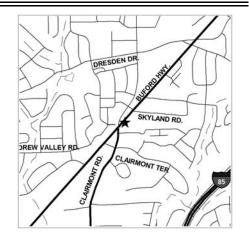
DATE LISTED

9/9/2011

LAST KNOWN PROPERTY OWNER:

18236-17-002

Mr. Walter R. Davis III 1001 Piedmont Ave., NE 201 Atlanta, Georgia 30309-3799



EPD received notification of a release to the following property(s), and determined on the indicated date that the property should be sublisted as part of this site.

PARCEL NAME	ACREAGE	PARCEL NUMBER	DATE LISTED
Crossroads Village Shopping Center	0.31	18236-05-028	9/9/2011
Crossroads Village Shopping Center	0.38	18236-05-027	9/9/2011
Crossroads Village Shopping Center	6.46	18236-05-017	9/9/2011
STATUS OF CLEANUP ACTIVITIES:			

EPD has not yet directed the responsible parties to begin investigation or cleanup under the Hazardous Site Response Act for source materials, soil, and groundwater.

CLEANUP PRIORITY: The Director has designated this site as a Class II

## GA EPD DIRECTOR'S DETERMINATION REGARDING CORRECTIVE ACTION:

Pending

# REGULATED SUBSTANCES RELEASED, AND THREATS TO HUMAN HEALTH AND ENVIRONMENT POSED BY THE RELEASE:

This site has a known release of Vinyl Chloride in groundwater at levels exceeding the reportable quantity. No human exposure via drinking water is suspected from this release. The nearest drinking water well is between 2 and 3 miles from the area affected by the release.

Substance Name	GW Soil	Substance Name	GW Soil
Cis-1,2-Dichloroethene		Tetrachloroethene	<b>V V</b>
Trichloroethene	<b>~</b>	Vinyl chloride	

SITE NAME: Joy Dry Cleaners/Lee's Shopping Center

**LOCATION:** 862 East Elma G. Miles Parkway

Hinesville, Liberty County, GA 31313

Latitude 31 ° 49 ' 36 " N Longitude 81 ° 37 ' 11 " W

ACREAGE PARCEL NUMBER

8.4

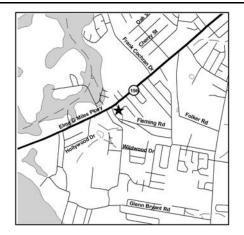
DATE LISTED

8/29/2011

LAST KNOWN PROPERTY OWNER:

046B 141

Yong Hoon Lee 862 East Elma G. Miles Parkway #B Hinesville, Georgia 31313



## STATUS OF CLEANUP ACTIVITIES:

Investigations are being conducted to determine how much cleanup is necessary for source materials, soil, and groundwater.

CLEANUP PRIORITY: The Director has designated this site as a Class II

## GA EPD DIRECTOR'S DETERMINATION REGARDING CORRECTIVE ACTION:

Pending

# REGULATED SUBSTANCES RELEASED, AND THREATS TO HUMAN HEALTH AND ENVIRONMENT POSED BY THE RELEASE:

This site has a known release of Tetrachloroethene in groundwater at levels exceeding the reportable quantity. No human exposure via drinking water is suspected from this release. The nearest drinking water well is less than 0.5 miles from the area affected by the release.

Substance Name	GW Soil	Substance Name	GW Soil
Acetone		Chloroform	<b>✓ ✓</b>
Cis-1,2-Dichloroethene		Dichloromethane	
Methyl ethyl ketone		Tetrachloroethene	<b>✓ ✓</b>
Trichloroethene	<b>✓</b>		

**SITE NAME:** One Hour Martinizing Cleaners (Former)

**LOCATION:** 1115 Powder Springs Street

Marietta, Cobb County, GA 30068

Latitude 33 ° 55 ' 26 " N Longitude 84 ° 34 ' 22 " W

ACREAGE PARCEL NUMBER

1.864

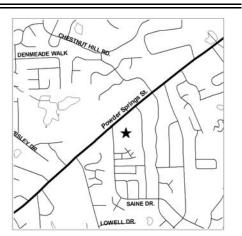
DATE LISTED

4/11/2014



LN Neighborhood Retail Centers, LLC 56 East Andrews Atlanta, GA 30305

17006700300



EPD received notification of a release to the following property(s), and determined on the indicated date that the property should be sublisted as part of this site.

PARCEL NAME ACREAGE PARCEL NUMBER DATE LISTED

Bellemeade Shopping Center

7.89 17006700020

4/11/2014

STATUS OF CLEANUP ACTIVITIES:

EPD has not yet directed the responsible parties to begin investigation or cleanup under the Hazardous Site Response Act for source materials, soil, and groundwater.

CLEANUP PRIORITY: The Director has designated this site as a Class II

GA EPD DIRECTOR'S DETERMINATION REGARDING CORRECTIVE ACTION:

Pending

# REGULATED SUBSTANCES RELEASED, AND THREATS TO HUMAN HEALTH AND ENVIRONMENT POSED BY THE RELEASE:

This site has a known release of Vinyl Chloride in groundwater at levels exceeding the reportable quantity. No human exposure via drinking water is suspected from this release. The nearest drinking water well is between 1 and 2 miles from the area affected by the release.

Substance Name	GW Soil	Substance Name	GW Soil
Cis-1,2-Dichloroethene		Tetrachloroethene	<b>V V</b>
Trichloroethene		Vinyl chloride	<b>✓</b> □

SITE NAME: Rice Iron and Metals, Inc. (Former) 2000 West Savannah Avenue

Valdosta, Lowndes County, GA 31603

Latitude 30 ° 49 ' 08 " N Longitude 83 ° 18 ' 19 " W

ACREAGE PARCEL NUMBER

27.57

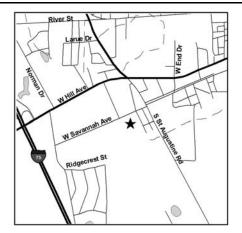
DATE LISTED

9/25/2012

LAST KNOWN PROPERTY OWNER:

0121A 026

James Warren and Associates 519 Conley Avenue Valdosta, GA 31602



# STATUS OF CLEANUP ACTIVITIES:

Cleanup activities are being conducted for source materials, soil, and groundwater.

CLEANUP PRIORITY: The Director has designated this site as a Class V

### GA EPD DIRECTOR'S DETERMINATION REGARDING CORRECTIVE ACTION:

The Director has determined that this site requires corrective action.

# REGULATED SUBSTANCES RELEASED, AND THREATS TO HUMAN HEALTH AND ENVIRONMENT POSED BY THE RELEASE:

This site has a known release of Vinyl Chloride in groundwater at levels exceeding the reportable quantity. No human exposure via drinking water is suspected from this release. The nearest drinking water well is less than 0.5 miles from the area affected by the release.

This site has a suspected release of Tetrachloroethene in soil at levels exceeding the reportable quantity. This site has unlimited access. The nearest resident individual is less than 300 feet from the area affected by the release.

Substance Name	GW Soil	Substance Name	GW Soil
Arsenic	<b>~</b>	Benzene	<b>~</b>
Cadmium		Chromium	<b>~</b>
Cis-1,2-Dichloroethene	<b>✓</b>	Ethylbenzene	
Lead		Naphthalene	
PCB-1016		Tetrachloroethene	
Toluene		Trichloroethene	<b>~</b>
Vinyl chloride		Xylenes	<b>✓</b>

SITE NAME: Amrep, Inc.

**LOCATION:** 63 Industrial Drive

Cartersville, Bartow County, GA 30120

Latitude 34 ° 09 ' 18 " N Longitude 84 ° 47 ' 30 " W

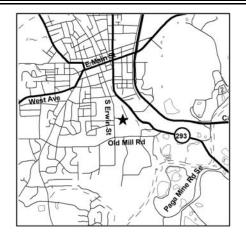
ACREAGE PARCEL NUMBER

DATE LISTED

6.3 C017-0013-001 1/23/2013

#### LAST KNOWN PROPERTY OWNER:

Holt Family Properties LLC P.O. Box 3939 Cartersville, GA 30120



## STATUS OF CLEANUP ACTIVITIES:

EPD has not yet directed the responsible parties to begin investigation or cleanup under the Hazardous Site Response Act for source materials, soil, and groundwater.

CLEANUP PRIORITY: The Director has designated this site as a Class II

## GA EPD DIRECTOR'S DETERMINATION REGARDING CORRECTIVE ACTION:

Pending

# REGULATED SUBSTANCES RELEASED, AND THREATS TO HUMAN HEALTH AND ENVIRONMENT POSED BY THE RELEASE:

This site has a known release of Vinyl Chloride in groundwater at levels exceeding the reportable quantity. No human exposure via drinking water is suspected from this release. The nearest drinking water well is between 1 and 2 miles from the area affected by the release.

Substance Name	GW Soil	Substance Name	GW Soil
1,1,1-Trichloroethane	<b>~</b>	1,1-Dichloroethane	
1,1-Dichloroethene	<b>✓</b> □	1,2,4-Trichlorobenzene	
1,2-Dichloroethane	<b>✓</b>	Acetone	
bis(2-Ethylhexyl) phthalate		Carbon disulfide	
Carbon tetrachloride	<b>✓</b> □	Chlorobenzene	
Chloroethane	<b>✓</b> □	Chloroform	
Cis-1,2-Dichloroethene	<b>✓</b>	Dichloromethane	
Ethylbenzene	<b>✓</b>	Methyl ethyl ketone	
Naphthalene		Tetrachloroethene	
Toluene	<b>✓</b>	trans-1,2-Dichloroethene	
Trichloroethene	<b>✓ ✓</b>	Vinyl chloride	
Xylenes	<b>✓</b>		

**SITE NAME:** Duck Barnes Dry Cleaners

LOCATION: 905 Baytree Road

Valdosta, Lowndes County, GA 31602

Latitude 30 ° 50 ' 48 " N Longitude 83 ° 18 ' 10 " W

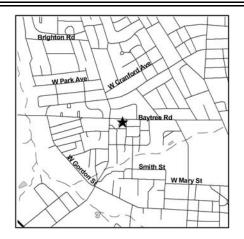
ACREAGE PARCEL NUMBER

DATE LISTED

0.27 0115C 065 8/15/2013

#### LAST KNOWN PROPERTY OWNER:

Anna Barnes Smith and Claude Nolan Barnes II 2001 Jerry Jones Drive Valdosta, Georgia 31602



EPD received notification of a release to the following property(s), and determined on the indicated date that the property should be sublisted as part of this site.

PARCEL NAME	ACREAGE	PARCEL NUMBER	DATE LISTED
Baytree Road 66	0.78	0115C 062	8/15/2013
Baytree Properties/EP Properties	1.33	0115C 268	8/15/2013

#### STATUS OF CLEANUP ACTIVITIES:

Cleanup activities are being conducted for source materials, soil, and groundwater.

**CLEANUP PRIORITY:** The Director has designated this site as a Class II

## GA EPD DIRECTOR'S DETERMINATION REGARDING CORRECTIVE ACTION:

Pending

# REGULATED SUBSTANCES RELEASED, AND THREATS TO HUMAN HEALTH AND ENVIRONMENT POSED BY THE RELEASE:

This site has a known release of Tetrachloroethene in groundwater at levels exceeding the reportable quantity. No human exposure via drinking water is suspected from this release. The nearest drinking water well is less than 0.5 miles from the area affected by the release.

This site has a known release of Tetrachloroethene in soil at levels exceeding the reportable quantity. This site has unlimited access. The nearest resident individual is less than 300 feet from the area affected by the release.

Substance Name	GW Soil	Substance Name	GW Soil
Cis-1,2-Dichloroethene	<b>V</b>	Tetrachloroethene	<b>V V</b>
Trichloroethene	<b>✓</b>		

**SITE NAME**: Guardian Automotive Corporation (dba SRG Global Covington)

**LOCATION:** 10116 Industrial Boulevard

Covington, Newton County, GA 30014

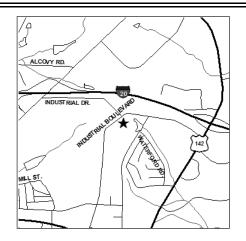
Latitude 33 ° 36 ' 46 " N Longitude 83 ° 50 ' 06 " W

ACREAGE PARCEL NUMBER DATE LISTED

13.48 00810-00000-011-000 & C0810-00000- 12/6/2013

#### LAST KNOWN PROPERTY OWNER:

Guardian Automotive Corp. 2300 Harnon Road Auburn Hills, MI 48326



## STATUS OF CLEANUP ACTIVITIES:

Cleanup activities are being conducted for source materials, soil, and groundwater.

CLEANUP PRIORITY: The Director has designated this site as a Class II

### GA EPD DIRECTOR'S DETERMINATION REGARDING CORRECTIVE ACTION:

Pending

# REGULATED SUBSTANCES RELEASED, AND THREATS TO HUMAN HEALTH AND ENVIRONMENT POSED BY THE RELEASE:

This site has a known release of Vinyl Chloride in groundwater at levels exceeding the reportable quantity. No human exposure via drinking water is suspected from this release. The nearest drinking water well is between 2 and 3 miles from the area affected by the release.

This site has a suspected release of Vinyl Chloride in soil at levels exceeding the reportable quantity. This site has limited access. The nearest resident individual is less than 300 feet from the area affected by the release.

The Director has determined that a release of regulated substances from groundwater to a water of the state has resulted in an exceedance of state water quality standards.

Substance Name	GW Soil	Substance Name	GW Soil
1,1-Dichloroethene	<b>✓</b>	Benzene	<b>~</b>
Cis-1,2-Dichloroethene	<b>✓</b>	Methyl chloride	
Tetrachloroethene	<b>✓</b>	Toluene	<b>~</b>
Trichloroethene	<b>✓</b>	Vinyl chloride	<b>✓</b>

SITE NAME: Westside Cleaners (former)

LOCATION: 700 Sandtown Road

Marietta, Cobb County, GA 30009

Latitude 33 ° 56 ' 06 " N Longitude 84 ° 33 ' 24 " W

ACREAGE PARCEL NUMBER

6.27

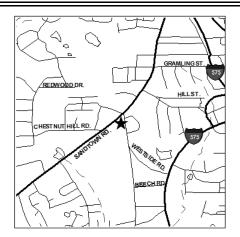
DATE LISTED

11/22/2013

#### LAST KNOWN PROPERTY OWNER:

17 021400790

YNH Properties, LLC c/o Mr. Se Hong Yi, Managing Member 3296 Summit Ridge Parkway, Suite 420 Duluth, GA 30096



#### STATUS OF CLEANUP ACTIVITIES:

Cleanup activities are being conducted for source materials, soil, and groundwater.

CLEANUP PRIORITY: The Director has designated this site as a Class V

## GA EPD DIRECTOR'S DETERMINATION REGARDING CORRECTIVE ACTION:

The Director has determined that this site requires corrective action.

# REGULATED SUBSTANCES RELEASED, AND THREATS TO HUMAN HEALTH AND ENVIRONMENT POSED BY THE RELEASE:

This site has a known release of Vinyl Chloride in groundwater at levels exceeding the reportable quantity. No human exposure via drinking water is suspected from this release. The nearest drinking water well is between 2 and 3 miles from the area affected by the release.

This site has a known release of Vinyl Chloride in soil at levels exceeding the reportable quantity. This site has unlimited access. The nearest resident individual is between 301 and 1000 feet from the area affected by the release.

Substance Name	GW	Soil	Substance Name	GW Soil
1,1-Dichloroethene	✓	<b>✓</b>	1,2-Dichlorobenzene	
Acetone		<b>✓</b>	Chloroform	<b>✓</b> □
Cis-1,2-Dichloroethene	✓	<b>✓</b>	Cumene	
Ethylbenzene	✓	<b>✓</b>	Methyl isobutyl ketone	
p-Dichlorobenzene		<b>✓</b>	Tetrachloroethene	<b>✓ ✓</b>
Toluene	✓		trans-1,2-Dichloroethene	<b>✓ ✓</b>
Trichloroethene	✓	<b>✓</b>	Xylenes	

SITE NAME: Pike County - County Farm Road MSWL

County Farm Road LOCATION:

Zebulon, Pike County, GA 30295

Latitude 33 ° 06 ' 44 " N Longitude 84 ° 20 ' 46 " W

PARCEL NUMBER **ACREAGE** 

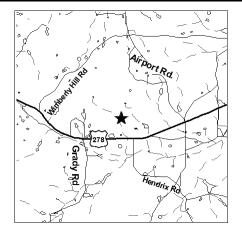
212.48

**DATE LISTED** 

11/22/2013

066 001 LAST KNOWN PROPERTY OWNER:

> Pike County P. O. Box 377 79 Jackson Street Zebulon, GA 30295



## STATUS OF CLEANUP ACTIVITIES:

Cleanup activities are being conducted for source materials and groundwater.

CLEANUP PRIORITY: The Director has designated this site as a Class IV

#### GA EPD DIRECTOR'S DETERMINATION REGARDING CORRECTIVE ACTION:

The Director has determined that this site requires corrective action.

## REGULATED SUBSTANCES RELEASED, AND THREATS TO HUMAN HEALTH AND ENVIRONMENT POSED BY THE RELEASE:

This site has a known release of Mercury in groundwater at levels exceeding the reportable quantity. No human exposure via drinking water is suspected from this release. The nearest drinking water well is less than 0.5 miles from the area affected by the release.

Substance Name	GW Soil	Substance Name	GW Soil
Mercury	<b>~</b>	Tetrachloroethene	

**SITE NAME:** Pilot Wastewater Treatment Plant

LOCATION: Hwy 219/Whitesville Road

Lagrange, Troup County, GA 30240

Latitude 32 ° 58 ' 22 " N Longitude 85 ° 01 ' 36 " W

ACREAGE PARCEL NUMBER

4.24

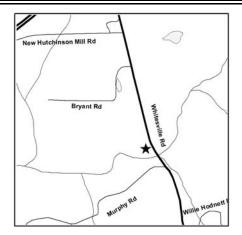
DATE LISTED

12/17/2014

### LAST KNOWN PROPERTY OWNER:

PFJ Southeast, LLC c/o Intax, Inc. P.O. Box 54650 Lexington, KY 40555

0523 000010



# STATUS OF CLEANUP ACTIVITIES:

Cleanup activities are being conducted for source materials, soil, and groundwater.

CLEANUP PRIORITY: The Director has designated this site as a Class V

### GA EPD DIRECTOR'S DETERMINATION REGARDING CORRECTIVE ACTION:

The Director has determined that this site requires corrective action.

# REGULATED SUBSTANCES RELEASED, AND THREATS TO HUMAN HEALTH AND ENVIRONMENT POSED BY THE RELEASE:

This site has a known release of 1,4-dioxane in groundwater at levels exceeding the reportable quantity. No human exposure via drinking water is suspected from this release. The nearest drinking water well is less than 0.5 miles from the area affected by the release.

This site has a known release of aniline in soil at levels exceeding the reportable quantity. This site has limited access. The nearest resident individual is between 301 and 1000 feet from the area affected by the release.

Substance Name	GW Soil	Substance Name	GW Soil
1,4-Dioxane	<b>✓</b>	Acetone	
Aniline		Arsenic	
Barium	<b>✓</b>	Benzene	
Benzoic acid		bis(2-Ethylhexyl) phthalate	
Carbon disulfide	<b>✓</b>	Chloroform	
Chromium		Cumene	
Dibutyl phthalate		Ethylbenzene	
Lead	<b>✓</b>	Mercury	
Methyl chloride		Methyl ethyl ketone	
Methyl isobutyl ketone	<b>✓</b>	Naphthalene	
Nickel		o-Cresol	
o-Nitrophenol		Phenanthrene	
Phenol	<b>✓</b>	Pyrene	
Tetrachloroethene		Toluene	
Xylenes	<b>V</b>		

SITE NAME: Cleveland Cleaners LOCATION: 42 West Jarrard Street

Cleveland, White County, GA 30528

Latitude 34 ° 35 ' 51 " N Longitude 83 ° 45 ' 51 " W

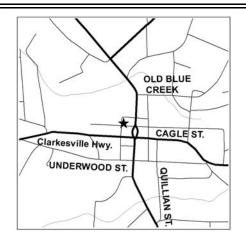
ACREAGE PARCEL NUMBER

DATE LISTED

0.7 C01C 129 11/2/2015

#### LAST KNOWN PROPERTY OWNER:

Estate of Stanley Lamar Dunagan c/o Jacquelyn Dunagan 708 Mill Creek Trail Cleveland, Georgia 30528



EPD received notification of a release to the following property(s), and determined on the indicated date that the property should be sublisted as part of this site.

PARCEL NAMEACREAGEPARCEL NUMBERDATE LISTED20 Courthouse Square0.642C01C 08911/2/2015

#### STATUS OF CLEANUP ACTIVITIES:

EPD has not yet directed the responsible parties to begin investigation or cleanup under the Hazardous Site Response Act for source materials, soil, and groundwater.

CLEANUP PRIORITY: The Director has designated this site as a Class II

## GA EPD DIRECTOR'S DETERMINATION REGARDING CORRECTIVE ACTION:

Pending

# REGULATED SUBSTANCES RELEASED, AND THREATS TO HUMAN HEALTH AND ENVIRONMENT POSED BY THE RELEASE:

This site has a known release of tetrachloroethene in groundwater at levels exceeding the reportable quantity. No human exposure via drinking water is suspected from this release. The nearest drinking water well is less than 0.5 miles from the area affected by the release.

This site has a known release of tetrachloroethene in soil at levels exceeding the reportable quantity. This site has unlimited access. The nearest resident individual is less than 300 feet from the area affected by the release.

Substance Name	GW Soil	Substance Name	GW Soil
Acetone		Tetrachloroethene	<b>V V</b>

SITE NAME: Ideal Cleaners

LOCATION: 224 Greenville Street

LaGrange, Troup County, GA 30240

Latitude 33 ° 02 ' 22 " N Longitude 85 ° 01 ' 40 " W

ACREAGE PARCEL NUMBER

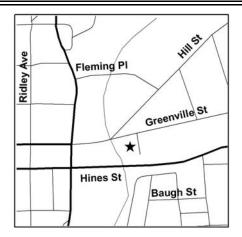
DATE LISTED

3/9/2015

### LAST KNOWN PROPERTY OWNER:

050-3B-018-006

Goode Family 224 Greenville Street LaGrange, GA 30240



## STATUS OF CLEANUP ACTIVITIES:

Investigations are being conducted to determine how much cleanup is necessary for source materials, soil, and groundwater.

CLEANUP PRIORITY: The Director has designated this site as a Class II

## GA EPD DIRECTOR'S DETERMINATION REGARDING CORRECTIVE ACTION:

Pending

# REGULATED SUBSTANCES RELEASED, AND THREATS TO HUMAN HEALTH AND ENVIRONMENT POSED BY THE RELEASE:

This site has a known release of Vinyl Chloride in groundwater at levels exceeding the reportable quantity. No human exposure via drinking water is suspected from this release. The nearest drinking water well is between 1 and 2 miles from the area affected by the release.

This site has a known release of Tetrachloroethene in soil at levels exceeding the reportable quantity. This site has unlimited access. The nearest resident individual is between 301 and 1000 feet from the area affected by the release.

Substance Name	GW Soil	Substance Name	GW Soil
Tetrachloroethene	<b>✓</b> ✓	Vinyl chloride	<b>✓</b> □

SITE NAME: Tropical Breeze Laundry LOCATION: 1999 Campbellton Road

Atlanta, Fulton County, GA 30311

Latitude 33 ° 42 ' 29 " N Longitude 84 ° 27 ' 16 " W

ACREAGE PARCEL NUMBER

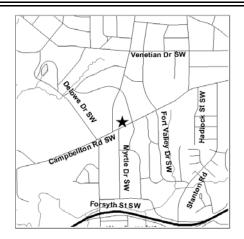
DATE LISTED

5/31/2016

#### LAST KNOWN PROPERTY OWNER:

14 016800020411

1999 Campbellton Road, LLC 295 Pendleton Trail Tyrone, GA 30290



## STATUS OF CLEANUP ACTIVITIES:

EPD has not yet directed the responsible parties to begin investigation or cleanup under the Hazardous Site Response Act for source materials, soil, and groundwater.

CLEANUP PRIORITY: The Director has designated this site as a Class II

## GA EPD DIRECTOR'S DETERMINATION REGARDING CORRECTIVE ACTION:

Pending

0.2846

# REGULATED SUBSTANCES RELEASED, AND THREATS TO HUMAN HEALTH AND ENVIRONMENT POSED BY THE RELEASE:

This site has a known release of Tetrachloroethene in soil at levels exceeding the reportable quantity. This site has unlimited access. The nearest resident individual is less than 300 feet from the area affected by the release.

Substance Name	GW Soil	Substance Name	GW Soil
Acetone	<b>V</b>	Benzene	<b>✓ ✓</b>
Chloroform		Cis-1,2-Dichloroethene	<b>✓ ✓</b>
Cumene	<b>✓</b>	Cyclohexane	<b>✓ ✓</b>
Ethylbenzene	<b>✓</b>	Naphthalene	
Toluene		Trichloroethene	<b>~</b>
Xylenes			

**SITE NAME:** E. Cohn Property (Former)

LOCATION: 715 5th Street

Columbus, Muscogee County, GA 31906

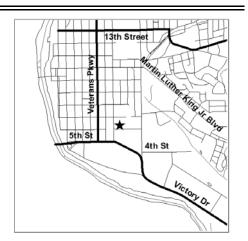
Latitude 32°27' 21" N Longitude 84°58' 59" W

ACREAGE PARCEL NUMBER

10.71 020 008 003; 020 008 004

LAST KNOWN PROPERTY OWNER:

Central of Georgia Railroad Company 1200 Peachtree Street, Box 13 Atlanta, GA 30309



## STATUS OF CLEANUP ACTIVITIES:

Cleanup activities are being conducted for source materials, soil, and groundwater.

CLEANUP PRIORITY: The Director has designated this site as a Class V

### GA EPD DIRECTOR'S DETERMINATION REGARDING CORRECTIVE ACTION:

The Director has determined that this site requires corrective action.

# REGULATED SUBSTANCES RELEASED, AND THREATS TO HUMAN HEALTH AND ENVIRONMENT POSED BY THE RELEASE:

**DATE LISTED** 

9/4/2015

This site has a known release of Lead in soil at levels exceeding the reportable quantity. This site has unlimited access. The nearest resident individual is between 301 and 1000 feet from the area affected by the release.

Substance Name	GW Soil	Substance Name	GW Soil
Antimony		Arsenic	
Barium		Lead	
Mercury		Nickel	
PCBs		Tetrachloroethene	
Zinc			

SITE NAME: Spence Family Partnership

LOCATION: 15283 S US Hwy 19

Thomasville, Thomas County, GA 31792

Latitude 30 ° 51 ' 26 " N Longitude 83 ° 56 ' 53 " W

ACREAGE PARCEL NUMBER

DATE LISTED

11/2/2015

LAST KNOWN PROPERTY OWNER:

045ETH 045

Cowford Holdings, LLC P.O. Box 2149 Waycross, GA 31509

4.69



## STATUS OF CLEANUP ACTIVITIES:

EPD has not yet directed the responsible parties to begin investigation or cleanup under the Hazardous Site Response Act for source materials, soil, and groundwater.

CLEANUP PRIORITY: The Director has designated this site as a Class II

## GA EPD DIRECTOR'S DETERMINATION REGARDING CORRECTIVE ACTION:

Pending

# REGULATED SUBSTANCES RELEASED, AND THREATS TO HUMAN HEALTH AND ENVIRONMENT POSED BY THE RELEASE:

This site has a known release of Tetrachloroethene in groundwater at levels exceeding the reportable quantity. No human exposure via drinking water is suspected from this release. The nearest drinking water well is between 0.5 and 1 miles from the area affected by the release.

Substance Name	GW Soil	Substance Name	GW Soil
Acetone		Cis-1,2-Dichloroethene	
Tetrachloroethene			
	·		

**SITE NAME:** Woodward Dry Cleaners (Former)

**LOCATION:** 131 West College Street

Griffin, Spalding County, GA 30224

Latitude 33 ° 14 ' 41 " N Longitude 84 ° 15 ' 55 " W

ACREAGE PARCEL NUMBER

0.24

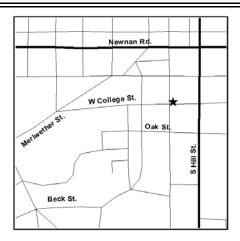
DATE LISTED

12/21/2015

### LAST KNOWN PROPERTY OWNER:

023-05012

Tin Pham 379 Masters Club Blvd. Hampton, Georgia 30228



## STATUS OF CLEANUP ACTIVITIES:

EPD has not yet directed the responsible parties to begin investigation or cleanup under the Hazardous Site Response Act for source materials, soil, and groundwater.

CLEANUP PRIORITY: The Director has designated this site as a Class II

## GA EPD DIRECTOR'S DETERMINATION REGARDING CORRECTIVE ACTION:

Pending

# REGULATED SUBSTANCES RELEASED, AND THREATS TO HUMAN HEALTH AND ENVIRONMENT POSED BY THE RELEASE:

This site has a known release of Tetrachloroethene in soil at levels exceeding the reportable quantity. This site has unlimited access. The nearest resident individual is less than 300 feet from the area affected by the release.

Substance Name	GW Soil	Substance Name	GW Soil
Cis-1,2-Dichloroethene	<b>✓</b>	Tetrachloroethene	<b>✓ ✓</b>
Trichloroethene	<b>✓</b>		

**SITE NAME:** Brown and Brown Wrecker Service

**LOCATION:** 5828 New Peachtree Road

Chamblee, Dekalb County, GA 30340

Latitude 33 ° 53 ' 52 " N Longitude 84 ° 17 ' 04 " W

ACREAGE PARCEL NUMBER

2.3

DATE LISTED

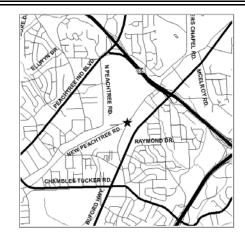
12/2/2015

LAST KNOWN PROPERTY OWNER:

William R. Brown, Jr. and Arthur L. Brown

18 310 05 008

3854 North Peachtree Road Chamblee, Georgia 30341-1922



## STATUS OF CLEANUP ACTIVITIES:

EPD has not yet directed the responsible parties to begin investigation or cleanup under the Hazardous Site Response Act for source materials, soil, and groundwater.

CLEANUP PRIORITY: The Director has designated this site as a Class II

## GA EPD DIRECTOR'S DETERMINATION REGARDING CORRECTIVE ACTION:

Pending

# REGULATED SUBSTANCES RELEASED, AND THREATS TO HUMAN HEALTH AND ENVIRONMENT POSED BY THE RELEASE:

This site has a known release of Lead in soil at levels exceeding the reportable quantity. This site has limited access. The nearest resident individual is less than 300 feet from the area affected by the release.

Substance Name	GW Soil	Substance Name	GW Soil
1,1,2,2-Tetrachloroethane		1,1-Dichloroethene	
1,2,4-Trichlorobenzene		1,2-Dichlorobenzene	
Acetone		Barium	
Benzene		Chlorobenzene	
Chromium	<b>~</b>	Cis-1,2-Dichloroethene	
Ethylbenzene		Lead	
m-Xylene	<b>✓</b> ✓	o-Xylene	
p-Dichlorobenzene	<b>✓ ✓</b>	p-Xylene	<b>✓</b>
Selenium		Tetrachloroethene	
Toluene		Trichloroethene	
Vinyl chloride			

**SITE NAME:** Occidental Chemical Corporation

LOCATION: 1620 Marvin Griffin Road

Augusta, Richmond County, GA 30906

Latitude 33 ° 23 ' 24 " N Longitude 81 ° 59 ' 33 " W

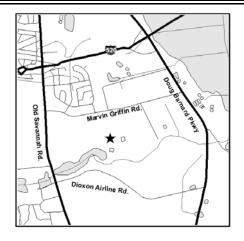
ACREAGE PARCEL NUMBER

DATE LISTED

20.92 134-0-007-02-0 5/17/2016

#### LAST KNOWN PROPERTY OWNER:

Occidental Chemical Corporation c/o Property & Excise Dept PO Box 27570 Houston, Texas 77227-7570



#### STATUS OF CLEANUP ACTIVITIES:

EPD has not yet directed the responsible parties to begin investigation or cleanup under the Hazardous Site Response Act for source materials, soil, and groundwater.

CLEANUP PRIORITY: The Director has designated this site as a Class IV

## GA EPD DIRECTOR'S DETERMINATION REGARDING CORRECTIVE ACTION:

The Director has determined that this site requires corrective action.

# REGULATED SUBSTANCES RELEASED, AND THREATS TO HUMAN HEALTH AND ENVIRONMENT POSED BY THE RELEASE:

This site has a known release of Arsenic in groundwater at levels exceeding the reportable quantity. No human exposure via drinking water is suspected from this release. The nearest drinking water well is between 1 and 2 miles from the area affected by the release.

Substance Name	GW Soil	Substance Name	GW Soil
Cadmium	<b>~</b>	Chromium	
Lead	<b>~</b>	Selenium	

SITE NAME: East Coast Asphalt LOCATION: 1108 M Street

Waycross, Ware County, GA 31501

Latitude 31 ° 13 ' 24 " N Longitude 82 ° 22 ' 07 " W

ACREAGE PARCEL NUMBER

9.45

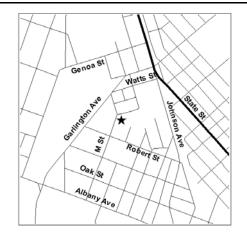
DATE LISTED

2/2/2017

#### LAST KNOWN PROPERTY OWNER:

WA0703 164 A

East Coast Asphalt, LLC c/o Ray Ricketson, Registered Agent 822 RC Drive Douglas, GA 31535



### STATUS OF CLEANUP ACTIVITIES:

EPD has not yet directed the responsible parties to begin investigation or cleanup under the Hazardous Site Response Act for source materials, soil, and groundwater.

CLEANUP PRIORITY: The Director has designated this site as a Class II

## GA EPD DIRECTOR'S DETERMINATION REGARDING CORRECTIVE ACTION:

Pending

# REGULATED SUBSTANCES RELEASED, AND THREATS TO HUMAN HEALTH AND ENVIRONMENT POSED BY THE RELEASE:

This site has a known release of Vinyl Chloride in groundwater at levels exceeding the reportable quantity. No human exposure via drinking water is suspected from this release. The nearest drinking water well is between 1 and 2 miles from the area affected by the release.

Substance Name	GW Soil	Substance Name	GW Soil
1,1-Dichloroethene	<b>V</b>	Cis-1,2-Dichloroethene	<b>V</b>
Tetrachloroethene		Trichloroethene	<b>✓</b> □
Vinyl chloride			

SITE NAME: Noble Cleaners (Former)

**LOCATION:** 786 Allgood Road

Marietta, Cobb County, GA 30062

Latitude 33 ° 58 ' 13 " N Longitude 84 ° 32 ' 03 " W

ACREAGE PARCEL NUMBER

1.01

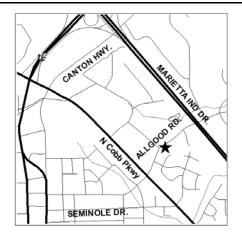
DATE LISTED

1/10/2017

### LAST KNOWN PROPERTY OWNER:

16101900040

Clifton B. and Nell Clair Moor c/o Gil Moor 3229 Cobbs Farm Trail Marietta, Georgia 30064



## STATUS OF CLEANUP ACTIVITIES:

EPD has not yet directed the responsible parties to begin investigation or cleanup under the Hazardous Site Response Act for source materials, soil, and groundwater.

CLEANUP PRIORITY: The Director has designated this site as a Class II

## GA EPD DIRECTOR'S DETERMINATION REGARDING CORRECTIVE ACTION:

Pending

# REGULATED SUBSTANCES RELEASED, AND THREATS TO HUMAN HEALTH AND ENVIRONMENT POSED BY THE RELEASE:

This site has a known release of Vinyl Chloride in soil at levels exceeding the reportable quantity. This site has unlimited access. The nearest resident individual is less than 300 feet from the area affected by the release.

Substance Name	GW Soil	Substance Name	GW Soil
1,1-Dichloroethene	<b>✓</b>	Acetone	
Cis-1,2-Dichloroethene	<b>✓</b>	Tetrachloroethene	<b>~</b>
trans-1,2-Dichloroethene	<b>✓</b>	Trichloroethene	<b>~</b>
Vinyl chloride	<b>V</b>	Xylenes	<b>v</b>

SITE NAME: Star Cleaners (Former) 1109 Macon Street LOCATION:

Perry, Houston County, GA 31069

Latitude  $32^{\circ}27'39"N$ Longitude 83 ° 43 ' 51 " W

PARCEL NUMBER **ACREAGE** 

**DATE LISTED** 

1/31/2017

P2-11A LAST KNOWN PROPERTY OWNER:

> A. Perry Stanley 817 Forest Hill Rd. Perry, GA 31069-3645

0.17



## STATUS OF CLEANUP ACTIVITIES:

EPD has not yet directed the responsible parties to begin investigation or cleanup under the Hazardous Site Response Act for source materials, soil, and groundwater.

CLEANUP PRIORITY: The Director has designated this site as a Class II

## GA EPD DIRECTOR'S DETERMINATION REGARDING CORRECTIVE ACTION:

Pending

## REGULATED SUBSTANCES RELEASED, AND THREATS TO HUMAN HEALTH AND ENVIRONMENT POSED BY THE RELEASE:

This site has a known release of Tetrachlorethene in soil at levels exceeding the reportable quantity. This site has unlimited access. The nearest resident individual is less than 300 feet from the area affected by the release.

Substance Name	GW Soil	Substance Name	GW Soil
Acetone		Tetrachloroethene	<b>v</b>

SITE NAME: US Cleaners LOCATION: 4796 Canton Road

Marietta, Cobb County, GA 30066

Latitude 34 ° 04 ' 06 " N Longitude 84 ° 31 ' 14 " W

ACREAGE PARCEL NUMBER

1.76

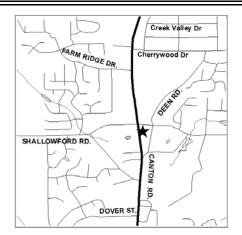
DATE LISTED

2/15/2017

#### LAST KNOWN PROPERTY OWNER:

Canton Jamerson Plaza Partners, LLC 1846 Lower Sassafras Parkway Jasper, GA 30143

16006000030



EPD received notification of a release to the following property(s), and determined on the indicated date that the property should be sublisted as part of this site.

PARCEL NAME ACREAGE PARCEL NUMBER DATE LISTED

Canton Road Rite Aid/4815 Canton Rd.

1.668 16006000140 2/15/2017

#### STATUS OF CLEANUP ACTIVITIES:

EPD has not yet directed the responsible parties to begin investigation or cleanup under the Hazardous Site Response Act for source materials, soil, and groundwater.

CLEANUP PRIORITY: The Director has designated this site as a Class II

#### GA EPD DIRECTOR'S DETERMINATION REGARDING CORRECTIVE ACTION:

Pending

# REGULATED SUBSTANCES RELEASED, AND THREATS TO HUMAN HEALTH AND ENVIRONMENT POSED BY THE RELEASE:

This site has a known release of Tetrachloroethene in groundwater at levels exceeding the reportable quantity. No human exposure via drinking water is suspected from this release. The nearest drinking water well is between 0.5 and 1 miles from the area affected by the release.

This site has a known release of Tetrachloroethene in soil at levels exceeding the reportable quantity. This site has unlimited access. The nearest resident individual is less than 300 feet from the area affected by the release.

Substance Name	GW Soil	Substance Name	GW Soil
1,2-Dichloropropane	<b>✓</b>	Chloroform	
Cis-1,2-Dichloroethene	<b>✓ ✓</b>	Tetrachloroethene	<b>✓ ✓</b>
Trichloroethene	<b>✓ ✓</b>		

SITE NAME: Nelms Drive Landfill

LOCATION: 1374 and 1388 Nelms Drive

Decatur, Dekalb County, GA 30033

Latitude 33 ° 40 ' 10 " N Longitude 84 ° 16 ' 51 " W

ACREAGE PARCEL NUMBER

DATE LISTED

5.45 18-114-02-107 5.37 18-114-02-006 3/7/2017 3/7/2017

## LAST KNOWN PROPERTY OWNER:

Cynthia Mulkey, et al.

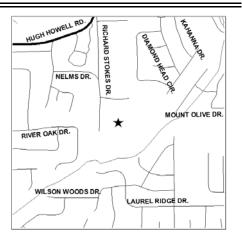
2700 Millside Drive

Conyers, GA 30094

Donna Nelms, et al.

1375 Nelms Drive

Decatur, GA 30033



## STATUS OF CLEANUP ACTIVITIES:

Investigations are being conducted to determine how much cleanup is necessary for source materials and groundwater.

CLEANUP PRIORITY: The Director has designated this site as a Class II

## GA EPD DIRECTOR'S DETERMINATION REGARDING CORRECTIVE ACTION:

Pending

# REGULATED SUBSTANCES RELEASED, AND THREATS TO HUMAN HEALTH AND ENVIRONMENT POSED BY THE RELEASE:

This site has a known release of PCBs in soil at levels exceeding the reportable quantity. This site has unlimited access. The nearest resident individual is less than 300 feet from the area affected by the release.

Substance Name	GW Soil	Substance Name	GW Soil
Antimony		Cyanides (soluble salts and complexes) n.o.s.	
Lead		PCBs	
Thallium			

SITE NAME: Milliken & Company 9202 Ayersville Road LOCATION:

Toccoa, Stephens County, GA 30577

Latitude  $34^{\circ}32'47"N$ Longitude 83 ° 24 ' 05 " W

PARCEL NUMBER **ACREAGE** 

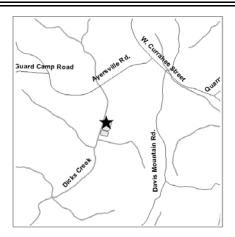
**DATE LISTED** 

3/10/2017

# 010 034 LAST KNOWN PROPERTY OWNER:

Milliken & Company P.O. Box 29304 Spartanburg, SC 29304

226.25



# STATUS OF CLEANUP ACTIVITIES:

EPD has not yet directed the responsible parties to begin investigation or cleanup under the Hazardous Site Response Act for source materials, soil, and groundwater.

CLEANUP PRIORITY: The Director has designated this site as a Class I

## GA EPD DIRECTOR'S DETERMINATION REGARDING CORRECTIVE ACTION:

The Director has determined that this site requires corrective action.

### REGULATED SUBSTANCES RELEASED, AND THREATS TO HUMAN HEALTH AND ENVIRONMENT POSED BY THE RELEASE:

This site has a known release of Vinyl Chloride in groundwater at levels exceeding the reportable quantity. No human exposure via drinking water is suspected from this release. The nearest drinking water well is less than 0.5 miles from the area affected by the release.

This site has a known release of Trichloroethene in soil at levels exceeding the reportable quantity. This site has unlimited access. The nearest resident individual is between 1001 and 3000 feet from the area affected by the release.

Substance Name	GW Soil	Substance Name	GW Soil
1,1,1-Trichloroethane	<b>✓</b>	1,1-Dichloroethane	<b>~</b>
Acetone		Chloroform	
Cis-1,2-Dichloroethene	<b>✓</b>	Ethylbenzene	
m-Xylene	<b>✓</b>	o-Xylene	
p-Xylene	<b>✓</b>	Tetrachloroethene	
trans-1,2-Dichloroethene	<b>✓</b>	Trichloroethene	
Vinyl chloride	<b>✓</b>		

SITE NAME: U.S. Army - Fort Gillem - Southeast Burial Site

**LOCATION:** Stephens Lake Road & South 3rd Street

Forest Park, Clayton County, GA 30297

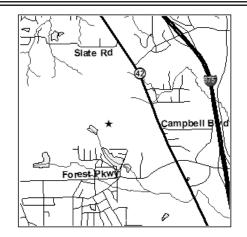
Latitude 33 ° 37 ' 5 " N Longitude 84 ° 19 ' 5 " W

ACREAGE PARCEL NUMBER DATE LISTED

138.19 12204 205003 6/22/2017

#### LAST KNOWN PROPERTY OWNER:

United States Department of the Army, Base Realignment and Closure (BRAC) Division 1508 Hood Ave., Room A-103 Forest Park, GA 30297



#### STATUS OF CLEANUP ACTIVITIES:

Investigations are being conducted to determine how much cleanup is necessary for source materials and soil. Cleanup activities are being conducted for groundwater.

**CLEANUP PRIORITY:** The Director has designated this site as a Class I

#### GA EPD DIRECTOR'S DETERMINATION REGARDING CORRECTIVE ACTION:

The Director has determined that this site requires corrective action.

# REGULATED SUBSTANCES RELEASED, AND THREATS TO HUMAN HEALTH AND ENVIRONMENT POSED BY THE RELEASE:

The Director has determined that a release of regulated substances from groundwater to a water of the state has resulted in an exceedance of state water quality standards.

Substance Name	GW Soil	Substance Name	GW Soil
1,1,2,2-Tetrachloroethane		1,1,2-Trichloroethane	<b>✓</b>
1,1-Dichloroethene		Cis-1,2-Dichloroethene	<b>✓</b>
Tetrachloroethene		trans-1,2-Dichloroethene	<b>✓</b>
Trichloroethene	<b>✓</b>	Vinyl chloride	<b>✓</b>